

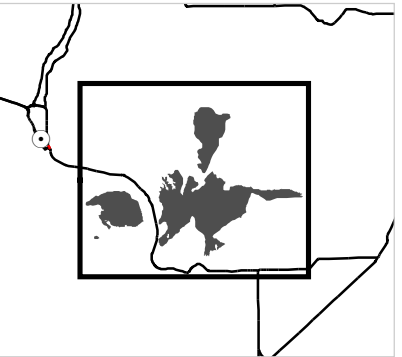

FIRE NAME	Ownership	ACRES
Spartan	DNR	2,101.6
	Private	6,386.0
	BLM	159.9
Straight Hallow	DNR	520.2
	Private	5,941.6
	BLM	1,974.4
Sutherland Canyon	DNR	1,184.8
	Private	25,116.4
	State University	7.5
	BLM	2,901.1
	US Bureau of Reclamation	48.1

Sutherland Canyon
Straight Hollow,
Spartan Fire


WA-SPD-000121
WA-SPD-000126
WA-SES-000120

Ownership Map
07/01/2017

Perimeter as of 06/30/2017 @ 2200



Magnetic Declination: +15.33° E



() Division

- Fire Protection
- Districts
- Town & City Locations
- Transmission Line
- Railroads
- Structures Grant County
- Highway
- Roads (DNR)

- Ownerships**
- Department of Natural Resources
 - Nature Conservancy
 - Private
 - State University
 - US Bureau of Land Management
 - US Bureau of Reclamation