

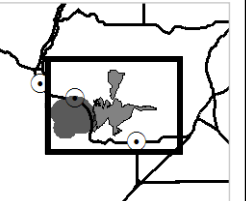
# Sutherland Canyon and Straight Hollow Fires

WA-SPD-000121  
WA-SPD-000126

## Transportation Map 07/01/2017

Perimeter as of 06/30/2017 @ 2100


1  
Miles



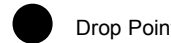
Magnetic Declination: +15.33° E



NWIMT11



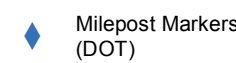
Division



Drop Point



Repeater



Milepost Markers (DOT)



Highway



Roads (DNR)