

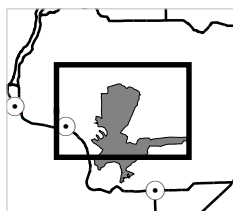
Sutherland Canyon Fire

WA-SPD-000121

IAP Map
06/29/2017
Day Shift

Perimeter as of 06/28/2017 @ 2200

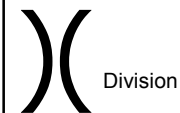
1
Miles



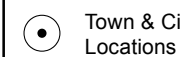
Magnetic Declination: +15.33° E



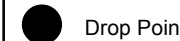
NWIMT11



Division



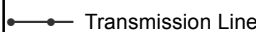
Town & City
Locations



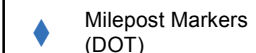
Drop Point



Uncontrolled Fire
Edge



Transmission Line



Milepost Markers
(DOT)



Highway



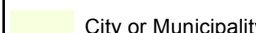
Roads (DNR)



Historic Fires



DNR Lands



City or Municipality



State University



US Bureau of Land
Management