













# SUIATTLE WA-NWS-088 IAP Map

08/02/2017 Day Shift  
Perimeter as of: 08/01/17 @ 1200  
Approx: 180 ac

-  Division Break
-  Drop Point
-  Helispot
-  Lookout
-  Staging Area
-  Mineshaft Hazard
-  Uncontrolled Fire Edge
-  Completed Dozer Line
-  Road as Completed Line
-  Light-Duty Road
-  Unimproved Road
-  Closed Road

**WEATHER**  
Temp: 95  
RH: 20  
Wind: NW 4-7  
Haines: 6



0 0.125 0.25 0.5  
Miles

S. Bushnell  
08 01 17  
2121 Hours

Datum: North American 1983 HARN

