

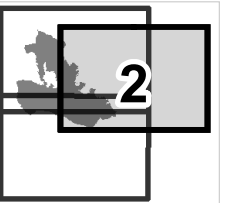
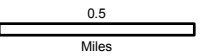
Noisy Creek Fire

WA-COF-001416

IAP Map

08/14/2017
Day Shift

4,000 acres (total)
Perimeter as of 08/12/2017 @ 1400



Page 2 of 3


Magnetic Declination: +14.89° E



NWIMT11



- Drop Point
- Helispot
- ⏏ Lookout
- Ⓟ Pump
- Ⓡ Repeater
- ⚓ Sling Site
- ⚡ Spot Fire
- Ⓜ Water Source



Safe Water Crossing

Uncontrolled Fire Edge

Completed Line

Completed Dozer Line

H - Completed Hand Line

R - Road as Completed Line

Line Break Completed

Fire Break Planned or Incomplete

Historic Fires