

Noisy Creek Fire

WA-COF-001416

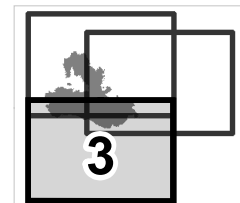
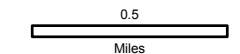
IAP Map

08/07/2017

Day Shift


3,120 acres (total)

Perimeter as of 08/06/2017 @ 0500



Page 3 of 3

Magnetic Declination: +14.89° E



- Drop Point
- Helispot
- Ⓟ Pump
- ⚓ Sling Site
- ♂ Spot Fire
- Ⓢ Staging Area
- ⚠ Value at Risk
- ⌋ Division Break

- ▬ Uncontrolled Fire Edge
- ▬ Completed Line
- ▬ Completed Dozer Line
- H - Completed Hand Line
- R - Road as Completed Line
- ▬ Line Break Completed
- ▬ Fire Break Planned or Incomplete
- ▬ Private Land
- ▬ Wildfire Daily Fire Perimeter
- ▬ Historic Fires