

Noisy Creek Fire

WA-COF-001416

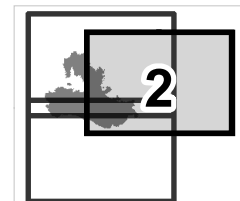
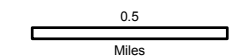
IAP Map

08/07/2017

Day Shift


3,120 acres (total)

Perimeter as of 08/06/2017 @ 0500



Page 2 of 3

Magnetic Declination: +14.89° E



- Drop Point
- Helispot
- Pump
- Repeater
- Sling Site
- Spot Fire
- Water Source
- Division Break

- Safe Water Crossing
- Uncontrolled Fire Edge
- Completed Line
- Completed Dozer Line
- H - Completed Hand Line
- R - Road as Completed Line
- Line Break Completed
- Fire Break Planned or Incomplete
- Wildfire Daily Fire Perimeter
- Historic Fires