



IAP MAP INDEX

Jolly Mountain Fire
WA-OWF-000361
September 3, 2017

15,159 Acres
Perimeter Flight
9/2/2017 @ 1530 Hrs

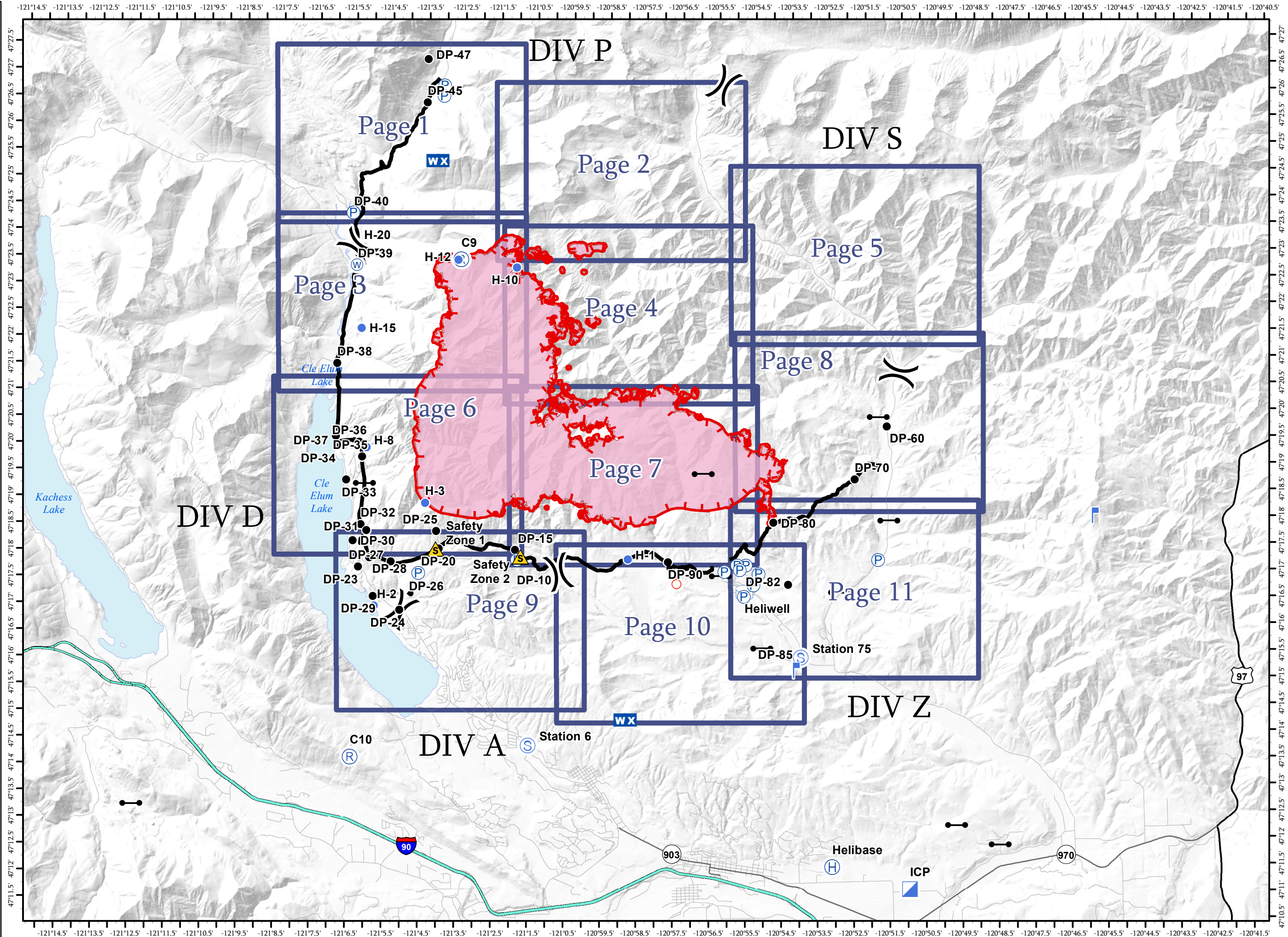
- Drop Point
- Gate
- (H) Helibase
- Helispot
- ▢ Incident Command Post
- ▢ Lookout
- WX Mobile Weather Unit
- (P) Pump
- (R) Repeater
- ⚠ Safety Zone
- ↑ Spot Fire
- (S) Staging Area
- (W) Water Source
- ⬭ Water Tank
-) Division Break
- 🔥 Uncontrolled Fire Edge
- Completed Operational Line



0 1/2 1 2

Miles

NAD 83 UTM Zone 10N


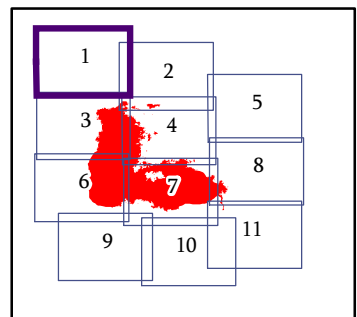




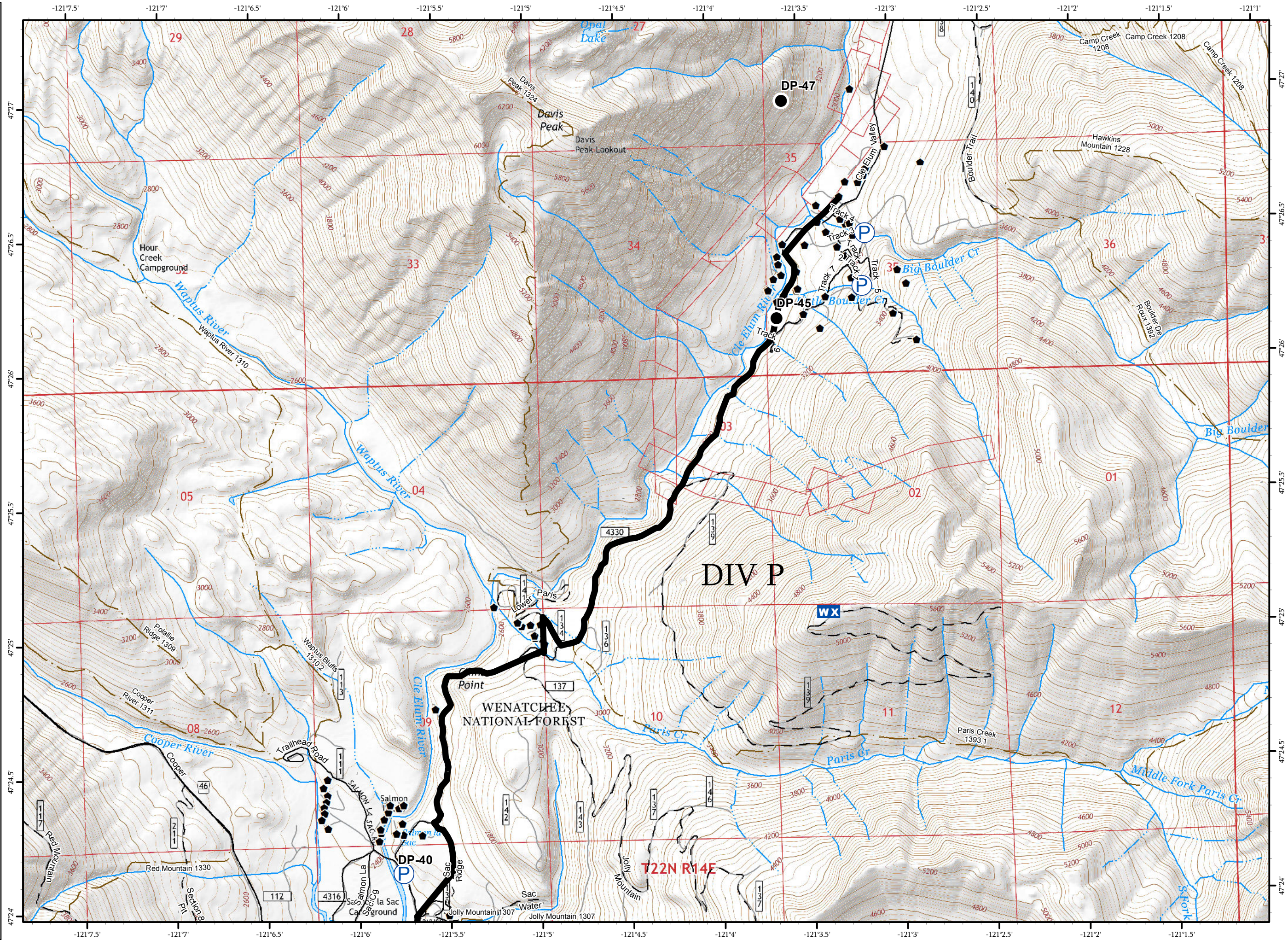
IAP MAP PAGE 1 OF 11

Jolly Mountain Fire
WA-OWF-000361
September 3, 2017
15,159 Acres
Perimeter Flight
9/2/2017 @ 1530 Hrs

- Drop Point
- WX Mobile Weather Unit
- P Pump
- Completed Operational Line
- Triaged Structure
- Roads
- 4WD/Unimproved
- FS Trails



Miles
NAD 83 UTM Zone 10N
1:24,000





IAP MAP
PAGE 2 OF 11

Jolly Mountain Fire
WA-OWF-000361
September 3, 2017
15,159 Acres
Perimeter Flight
9/2/2017 @ 1530 Hrs



Fire Origin



Division Break



Uncontrolled Fire Edge

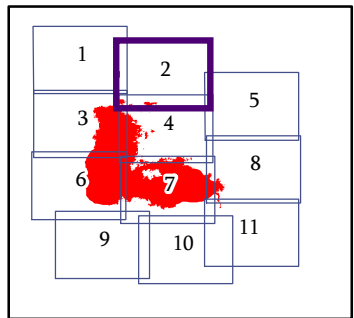


Triaged Structure

Roads

4WD/Unimproved

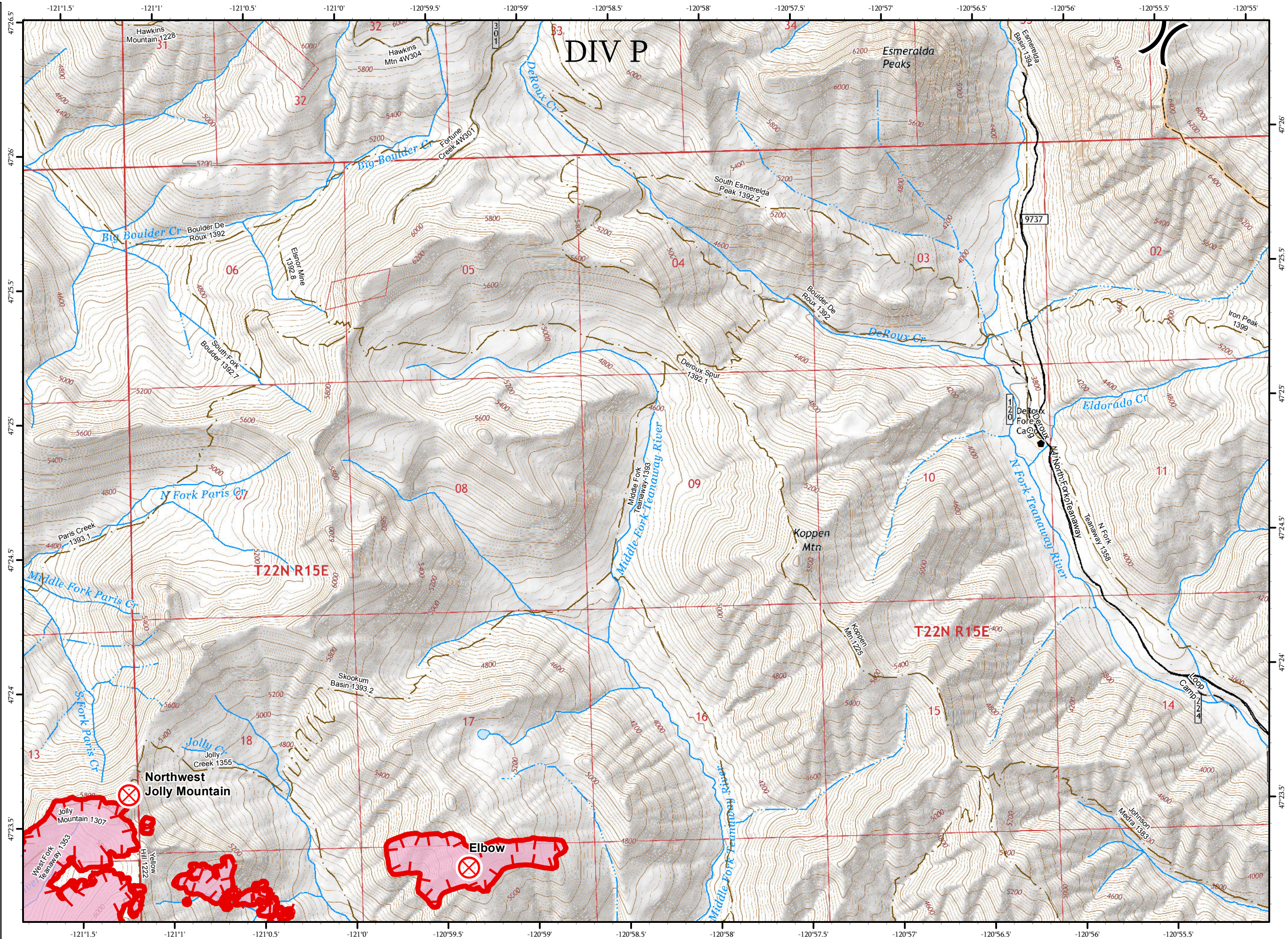
FS Trails



0 1/4 1/2

Miles

NAD 83 UTM Zone 10N
1:24,000

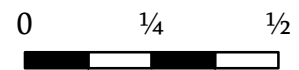
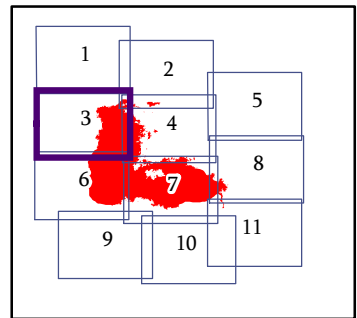




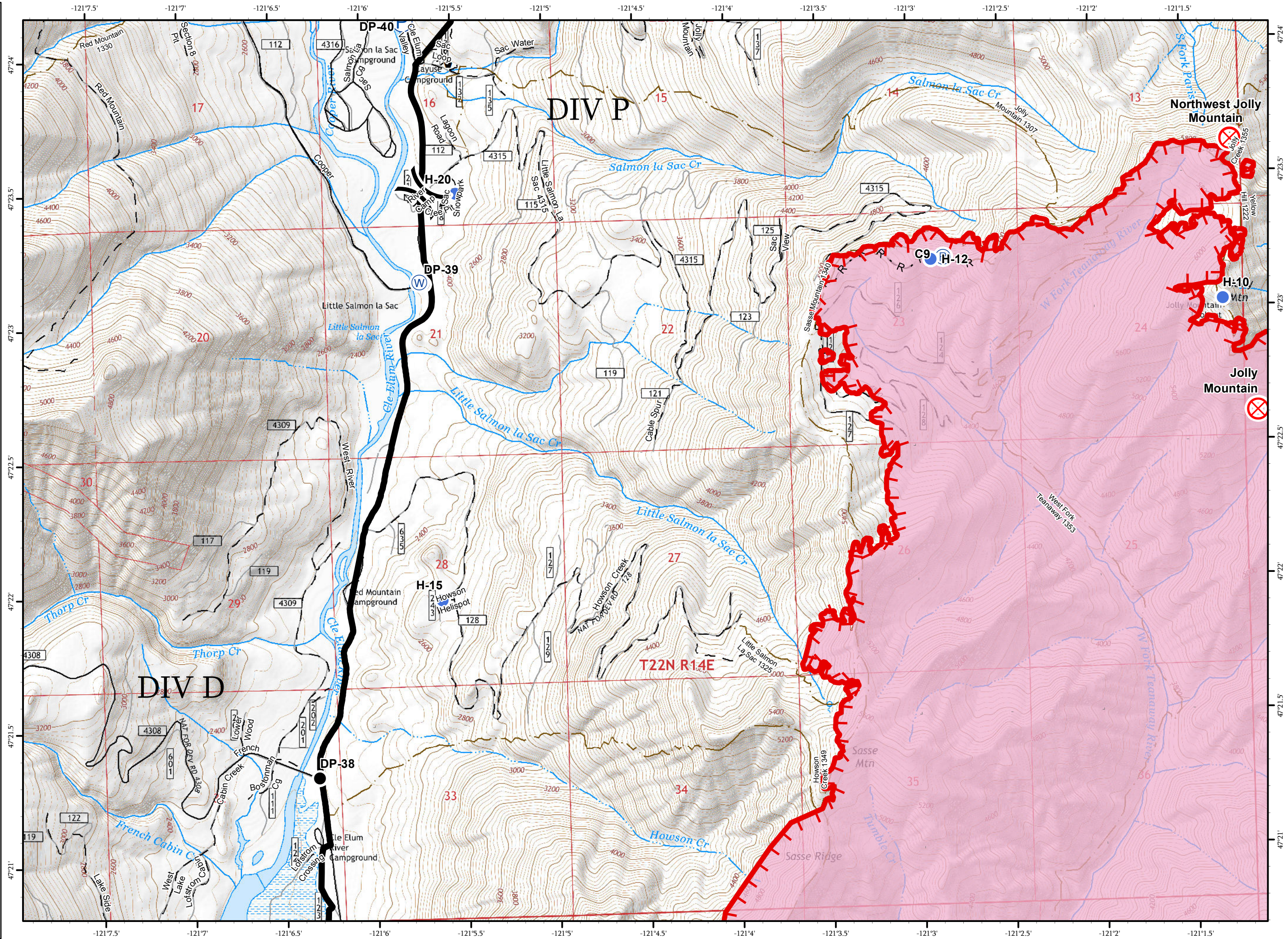
IAP MAP
PAGE 3 OF 11

Jolly Mountain Fire
WA-OWF-000361
September 3, 2017
15,159 Acres
Perimeter Flight
9/2/2017 @ 1530 Hrs

- Drop Point
- ⊗ Fire Origin
- Helispot
- (P) Pump
- (R) Repeater
- (W) Water Source
- () Division Break
- Uncontrolled Fire Edge
- Completed Operational Line
- R - R Road as Completed Line
- Triaged Structure
- Roads
- - 4WD/Unimproved
- FS Trails



NAD 83 UTM Zone 10N
1:24,000

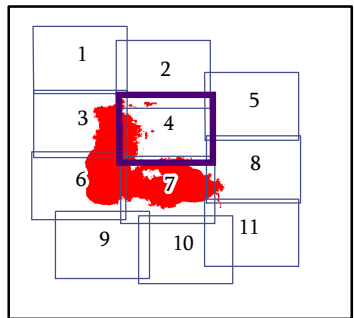




IAP MAP
PAGE 4 OF 11

Jolly Mountain Fire
WA-OWF-000361
September 3, 2017
15,159 Acres
Perimeter Flight
9/2/2017 @ 1530 Hrs

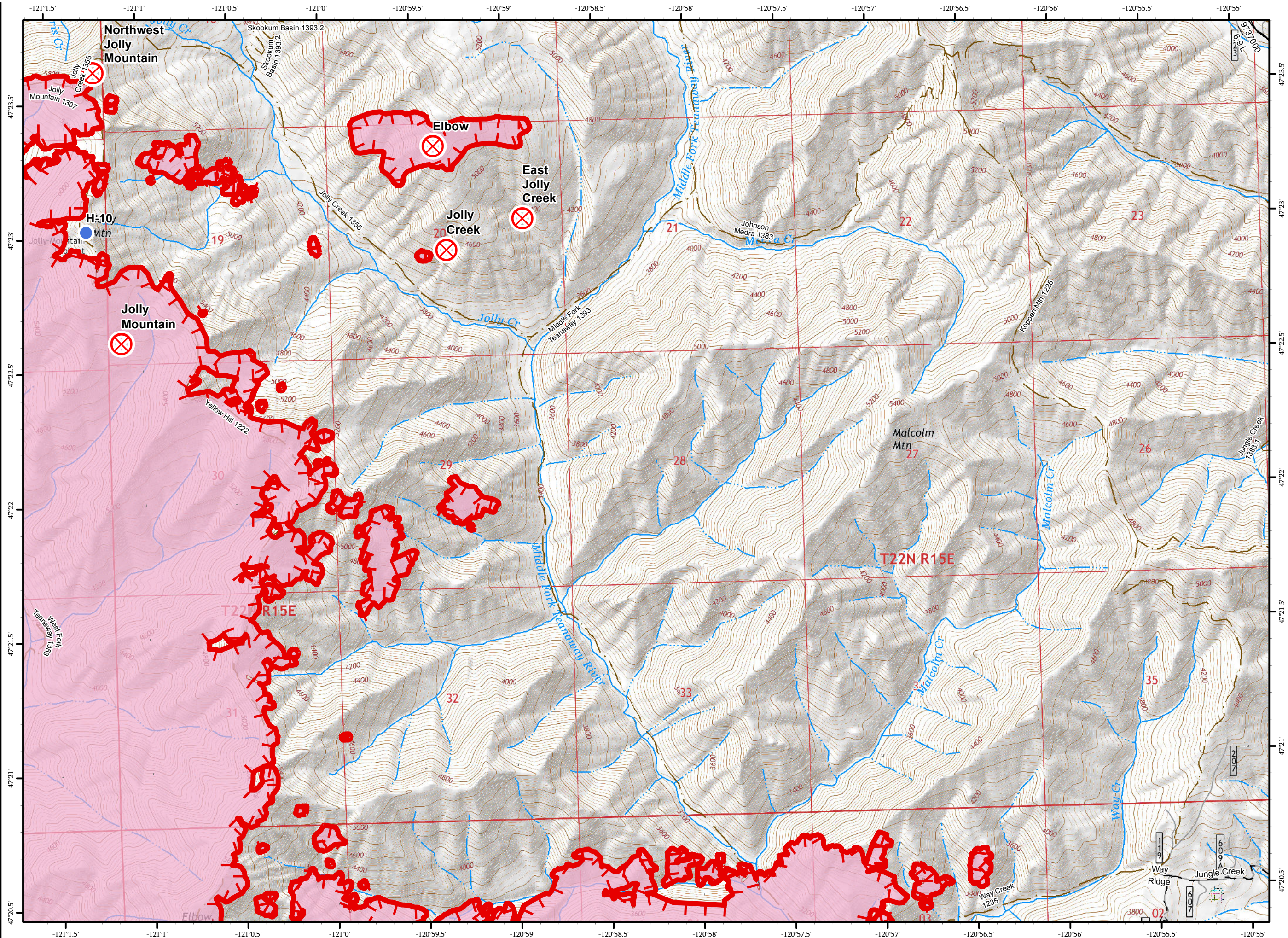
- Fire Origin
- Helispot
- Uncontrolled Fire Edge
- Roads
- 4WD/Unimproved
- FS Trails



0 1/4 1/2

Miles

NAD 83 UTM Zone 10N
1:24,000

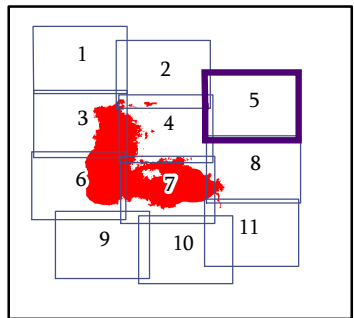




IAP MAP
PAGE 5 OF 11

Jolly Mountain Fire
WA-OWF-000361
September 3, 2017
15,159 Acres
Perimeter Flight
9/2/2017 @ 1530 Hrs

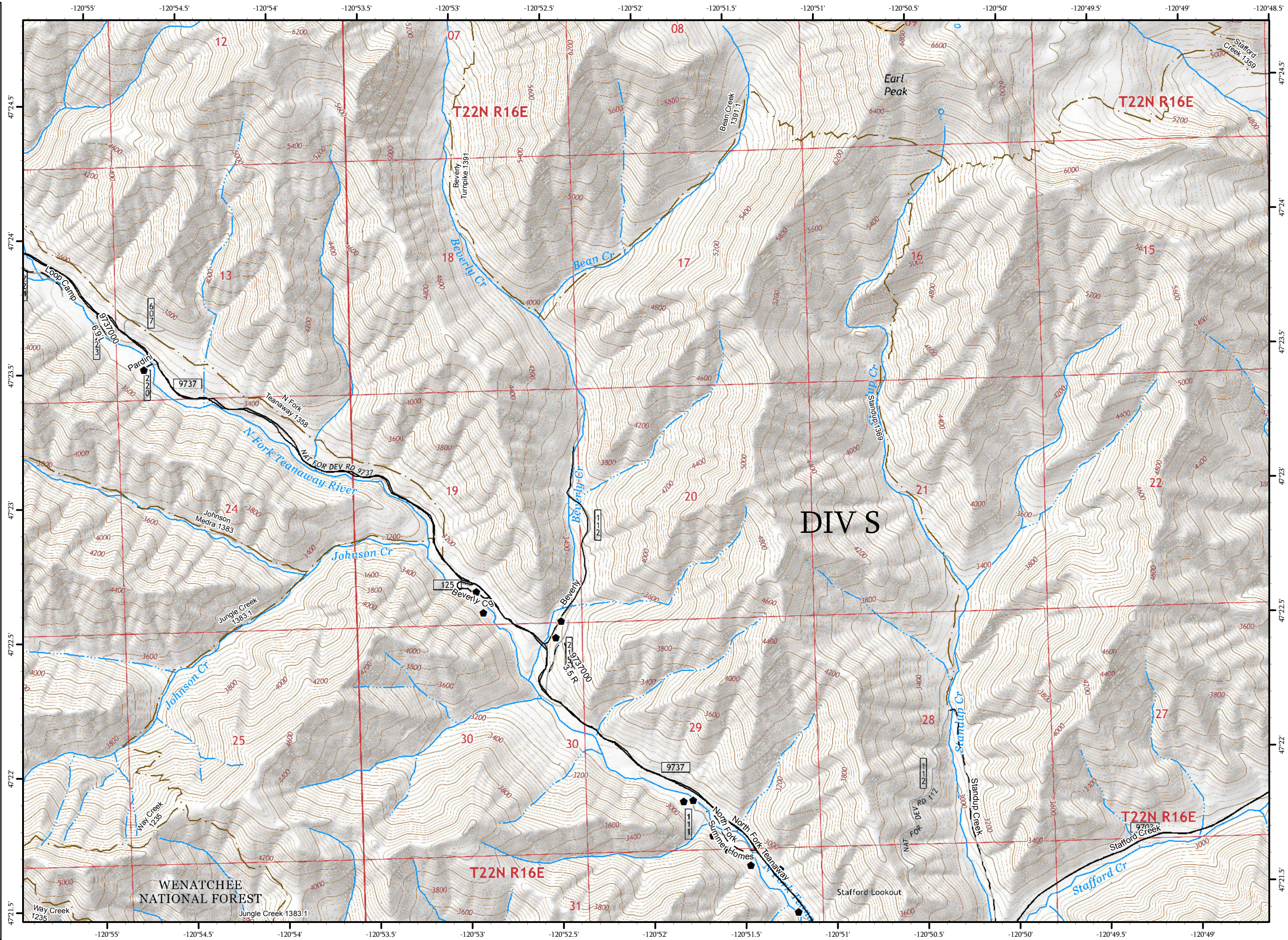
- Triaged Structure
- Roads
- 4WD/Unimproved
- FS Trails



0 1/4 1/2





Miles

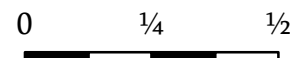
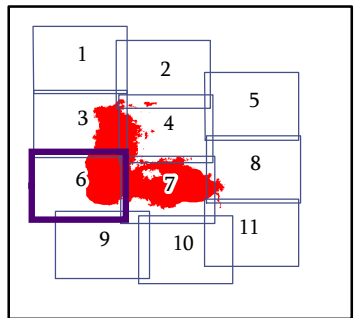
NAD 83 UTM Zone 10N
1:24,000



IAP MAP
PAGE 6 OF 11

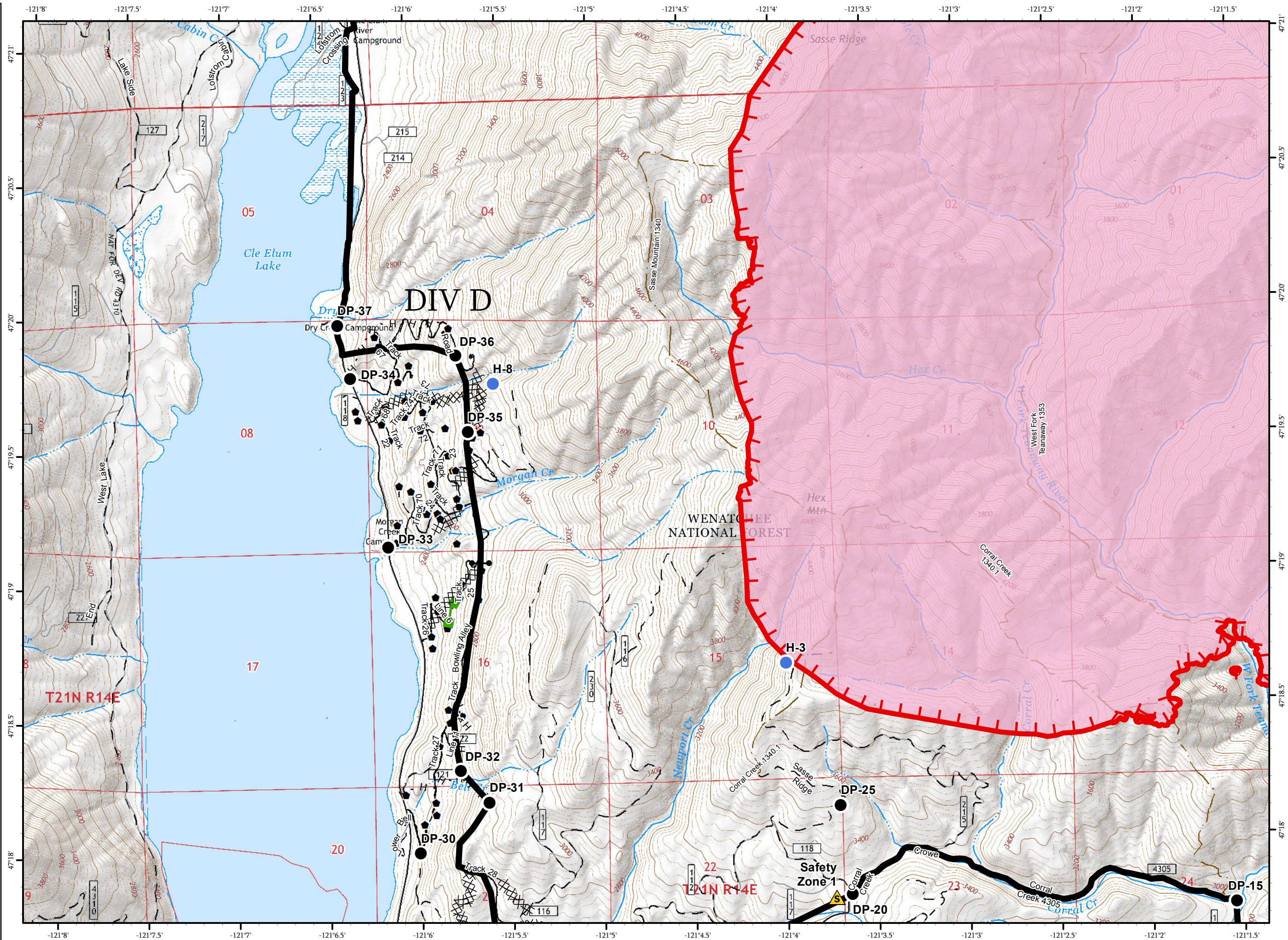
Jolly Mountain Fire
WA-OWF-000361
September 3, 2017
15,159 Acres
Perimeter Flight
9/2/2017 @ 1530 Hrs

-  Drop Point
-  Gate
-  Helispot
-  Safety Zone
-  Uncontrolled Fire Edge
-  Completed Operational Line
-  Completed Dozer Line
-  Completed Hand Line
-  Escape Route
-  Triaged Structure
-  Roads
-  4WD/Unimproved
-  FS Trails



Miles

NAD 83 UTM Zone 10N
1:24,000

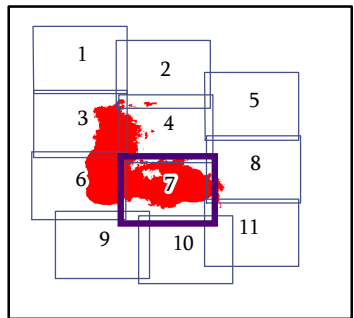




IAP MAP
PAGE 7 OF 11

Jolly Mountain Fire
WA-OWF-000361
September 3, 2017
15,159 Acres
Perimeter Flight
9/2/2017 @ 1530 Hrs

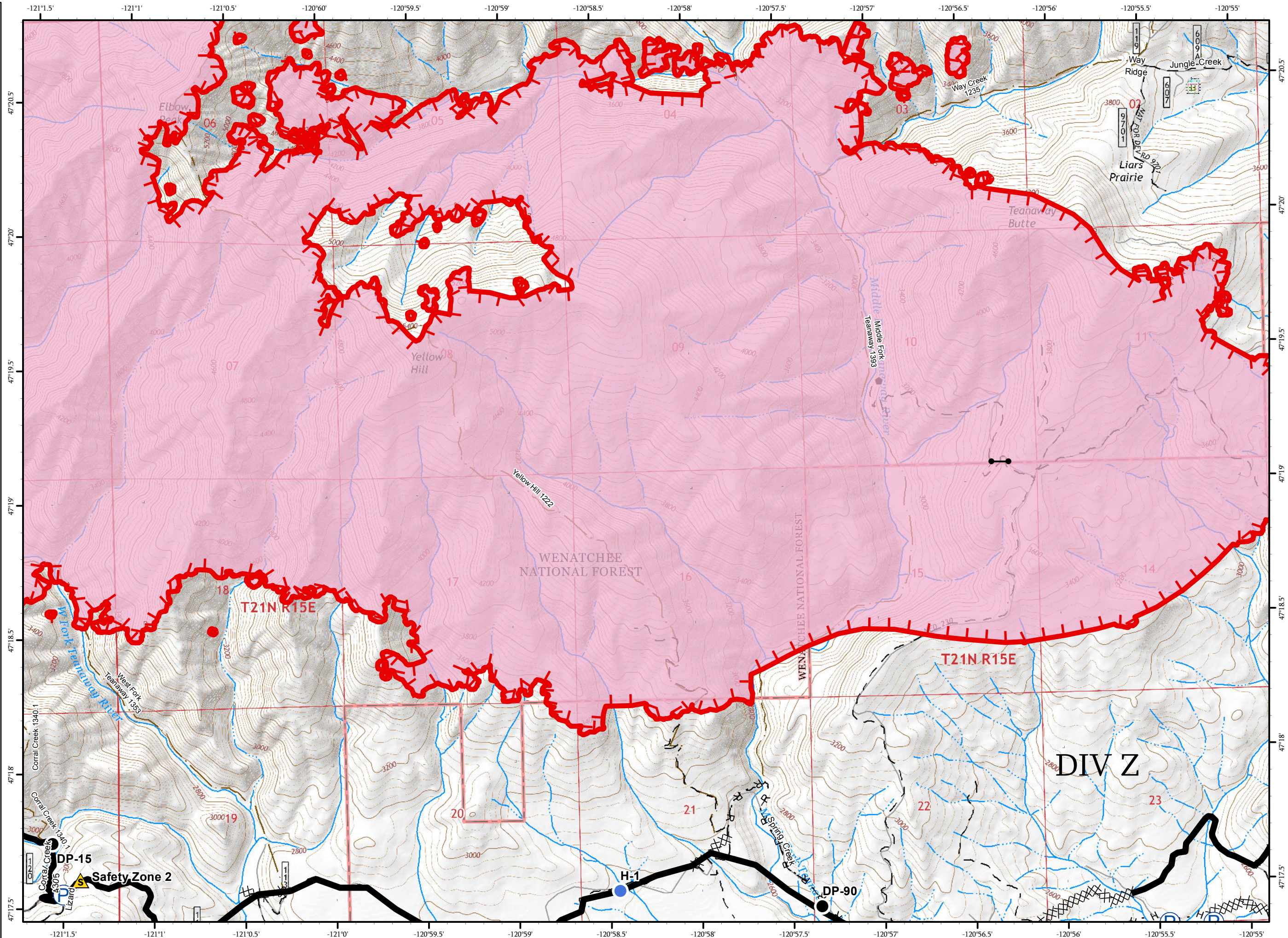
- Drop Point
- Gate
- Helispot
- P Pump
- ▲ Safety Zone
- Uncontrolled Fire Edge
- Completed Operational Line
- Completed Dozer Line
- H - H Completed Hand Line
- R - R Road as Completed Line
- Triaged Structure
- Roads
- 4WD/Unimproved
- FS Trails



0 1/4 1/2

Miles

NAD 83 UTM Zone 10N
1:24,000

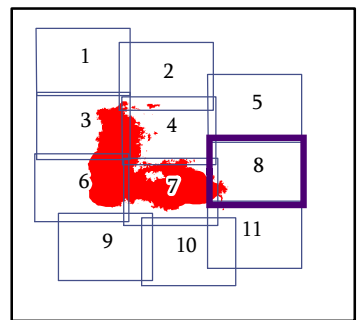




IAP MAP
PAGE 8 OF 11

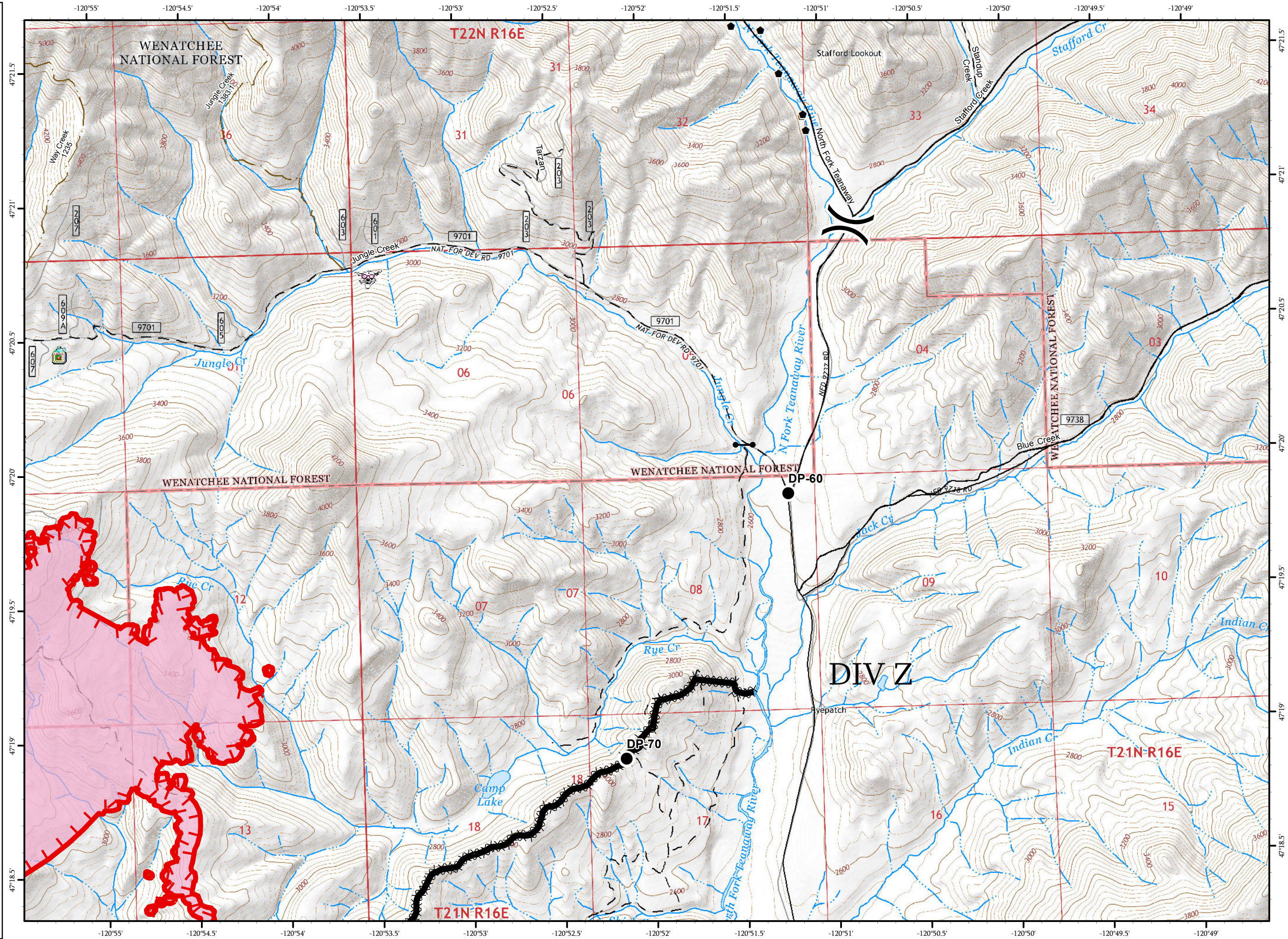
Jolly Mountain Fire
WA-OWF-000361
September 3, 2017
15,159 Acres
Perimeter Flight
9/2/2017 @ 1530 Hrs

- Drop Point
- Gate
- ⌋ Division Break
- Uncontrolled Fire Edge
- Completed Operational Line
- Completed Dozer Line
- Triaged Structure
- Roads
- 4WD/Unimproved
- FS Trails



0 1/4 1/2
Miles

NAD 83 UTM Zone 10N
1:24,000

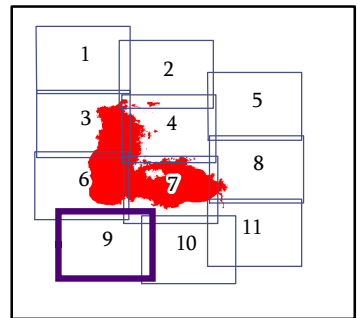




IAP MAP PAGE 9 OF 11

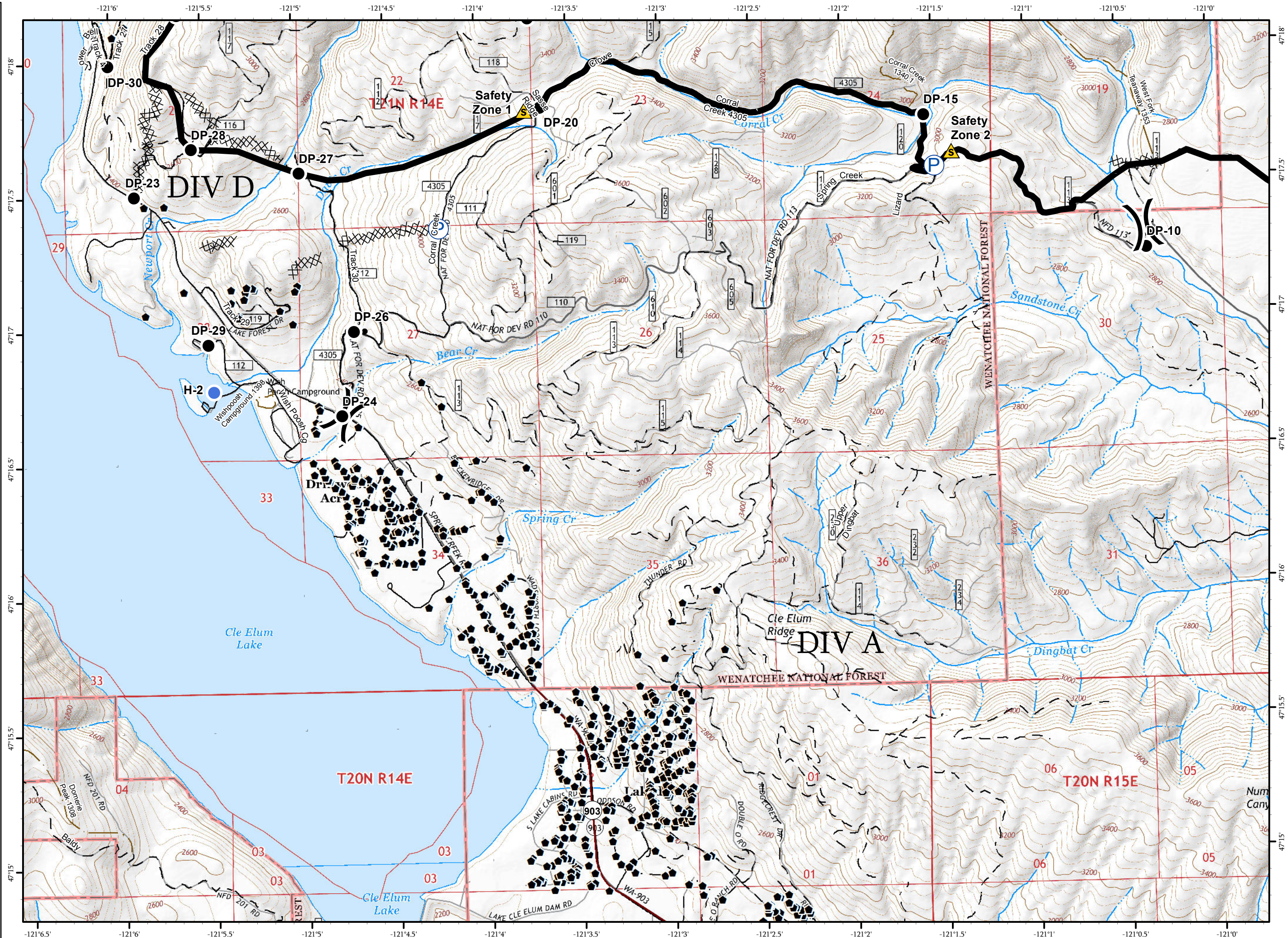
Jolly Mountain Fire
WA-OWF-000361
September 3, 2017
15,159 Acres
Perimeter Flight
9/2/2017 @ 1530 Hrs

- Drop Point
- Gate
- Helispot
- (P) Pump
- ▲ Safety Zone
- () Division Break
- Completed Operational Line
- XXXXX Completed Dozer Line
- H - H Completed Hand Line
- Triaged Structure
- State Hwy
- Roads
- - 4WD/Unimproved
- - FS Trails



0 1/4 1/2
Miles


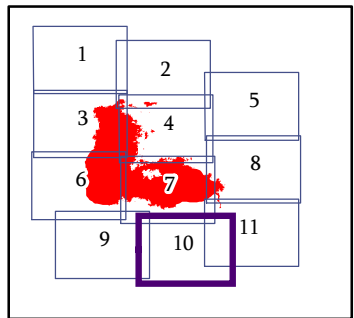
NAD 83 UTM Zone 10N
1:24,000



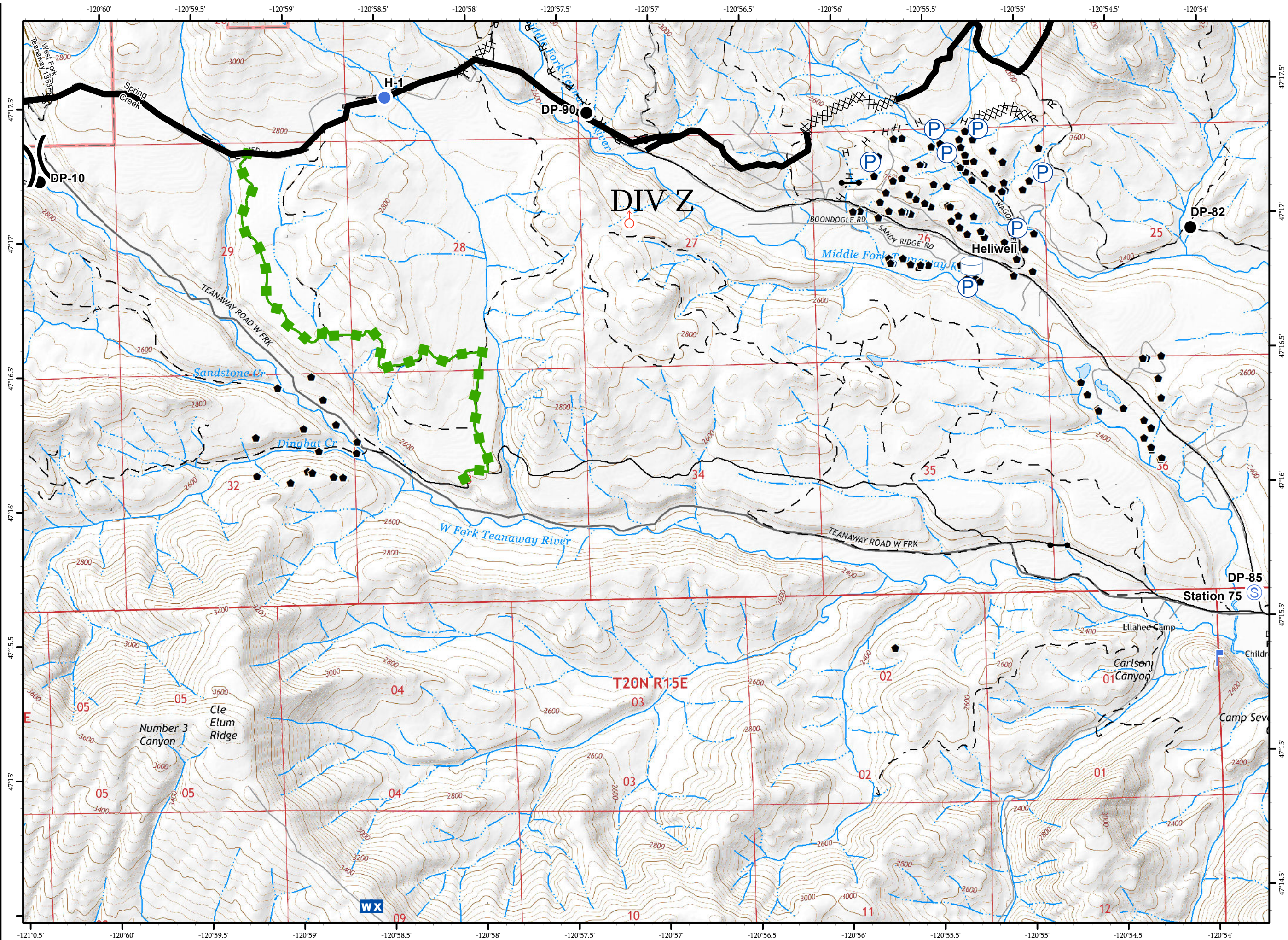
IAP MAP
PAGE 10 OF 11

Jolly Mountain Fire
WA-OWF-000361
September 3, 2017
15,159 Acres
Perimeter Flight
9/2/2017 @ 1530 Hrs

-  Drop Point
-  Gate
-  Helispot
-  Lookout
-  Mobile Weather Unit
-  Pump
-  Spot Fire
-  Staging Area
-  Water Tank
-  Division Break
-  Completed Operational Line
-  Completed Dozer Line
-  Completed Hand Line
-  Road as Completed Line
-  Escape Route
-  Triaged Structure



Miles
NAD 83 UTM Zone 10N
1:24,000





IAP MAP
PAGE 11 OF 11

Jolly Mountain Fire
WA-OWF-000361
September 3, 2017
15,159 Acres
Perimeter Flight
9/2/2017 @ 1530 Hrs

- Drop Point
- Gate
- └ Lookout
- (P) Pump
- (S) Staging Area
- Water Tank
- Uncontrolled Fire Edge
- Completed Operational Line
- Completed Dozer Line
- H - H Completed Hand Line
- R - R Road as Completed Line
- Triaged Structure
- Roads
- 4WD/Unimproved

