



IAP MAP INDEX

Jolly Mountain Fire
WA-OWF-000361
August 31, 2017

7,692 Acres
Perimeter Flown
8/30/2017 @ 1500 Hrs

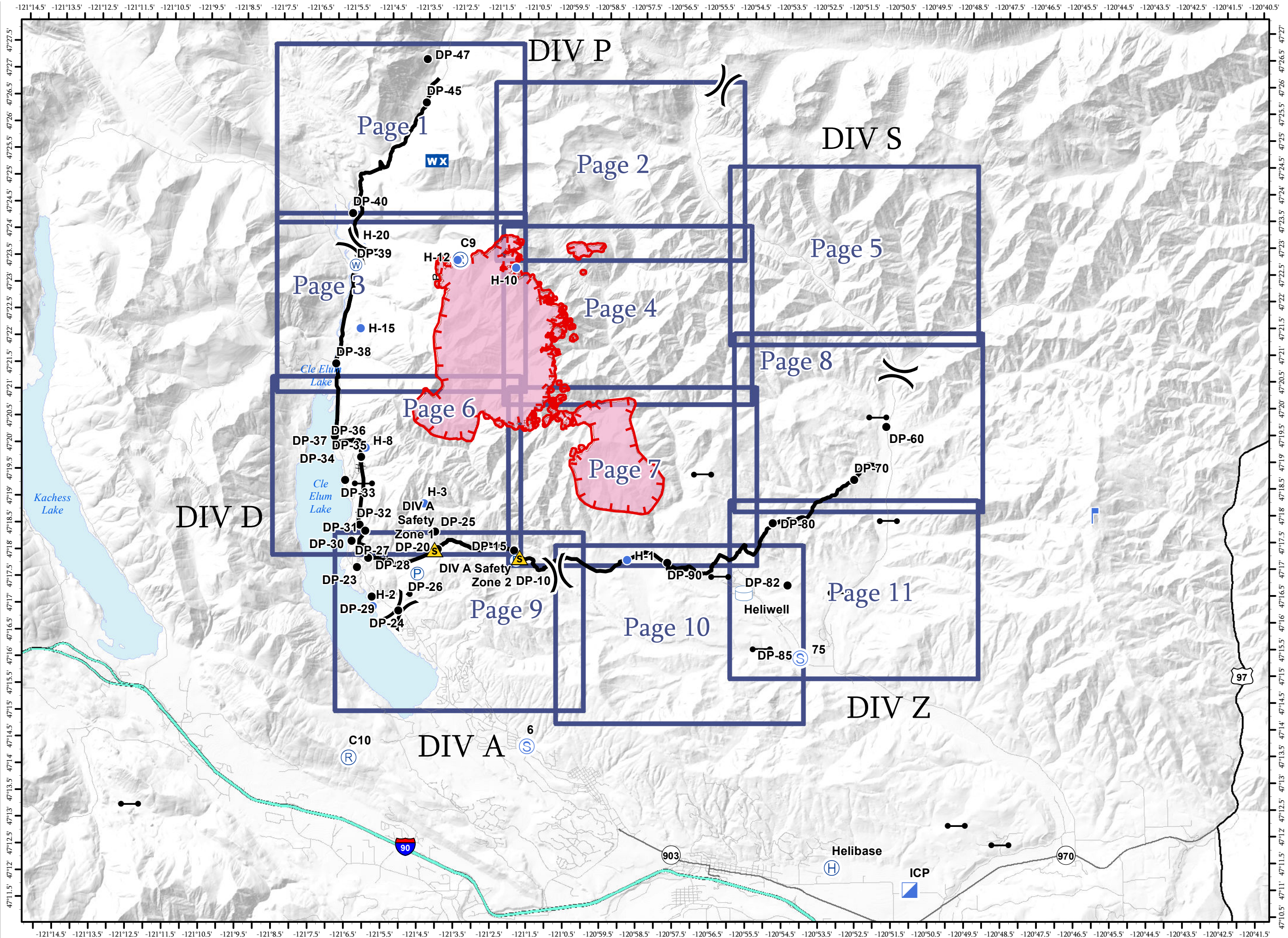
- Drop Point
- Gate
- Ⓜ Helibase
- Helispot
- ▢ Incident Command Post
- ▢ Lookout
- WX Mobile Weather Unit
- Ⓟ Pump
- Ⓡ Repeater
- ⚠ Safety Zone
- Ⓢ Staging Area
- Ⓜ Water Source
- Ⓜ Water Tank
-) Division Break

- Uncontrolled Fire Edge
- Completed Operational Line
- Completed Dozer Line
- Completed Hand Line



0 1/2 1 2
Miles

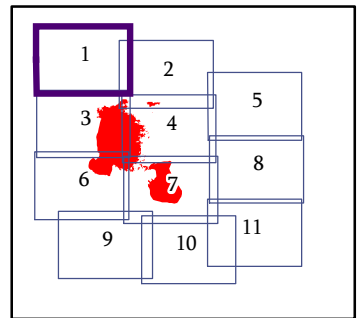
NAD 83 UTM Zone 10N





IAP MAP
PAGE 1 OF 11
Jolly Mountain Fire
WA-OWF-000361
August 31, 2017
7,692 Acres
Perimeter Flight
8/30/2017 @ 1500 Hrs
1:24,000

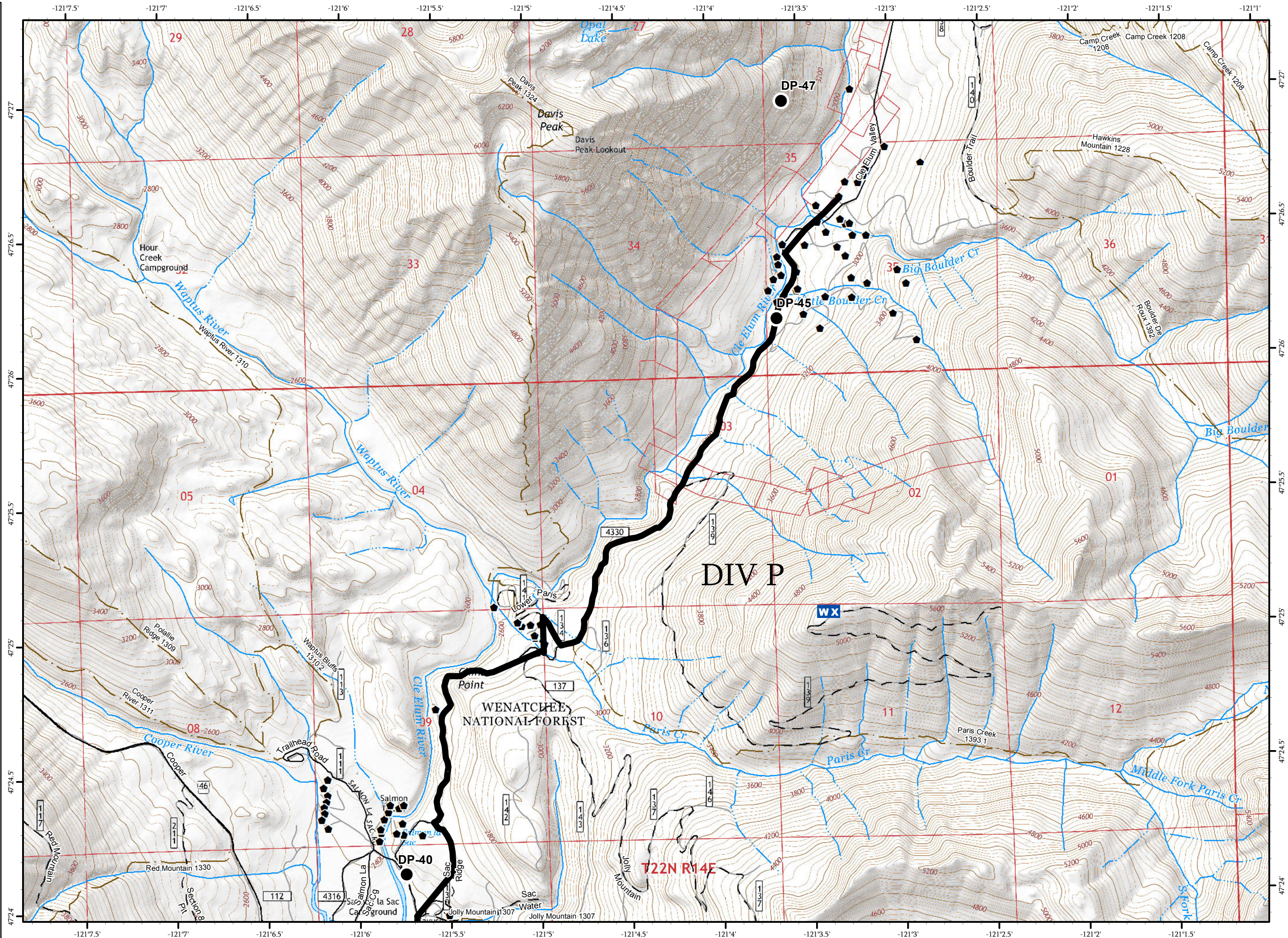
- Drop Point
- WX Mobile Weather Unit
- Completed Operational Line
- ◆ Triaged Structure
- Roads
- - 4WD/Unimproved
- FS Trails

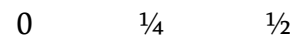
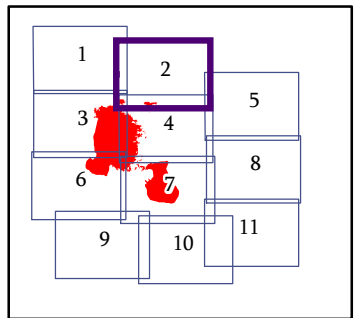
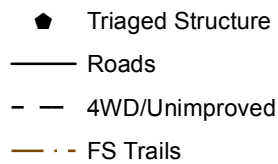
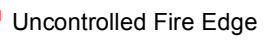
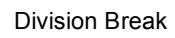
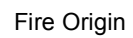


0 1/4 1/2

Miles

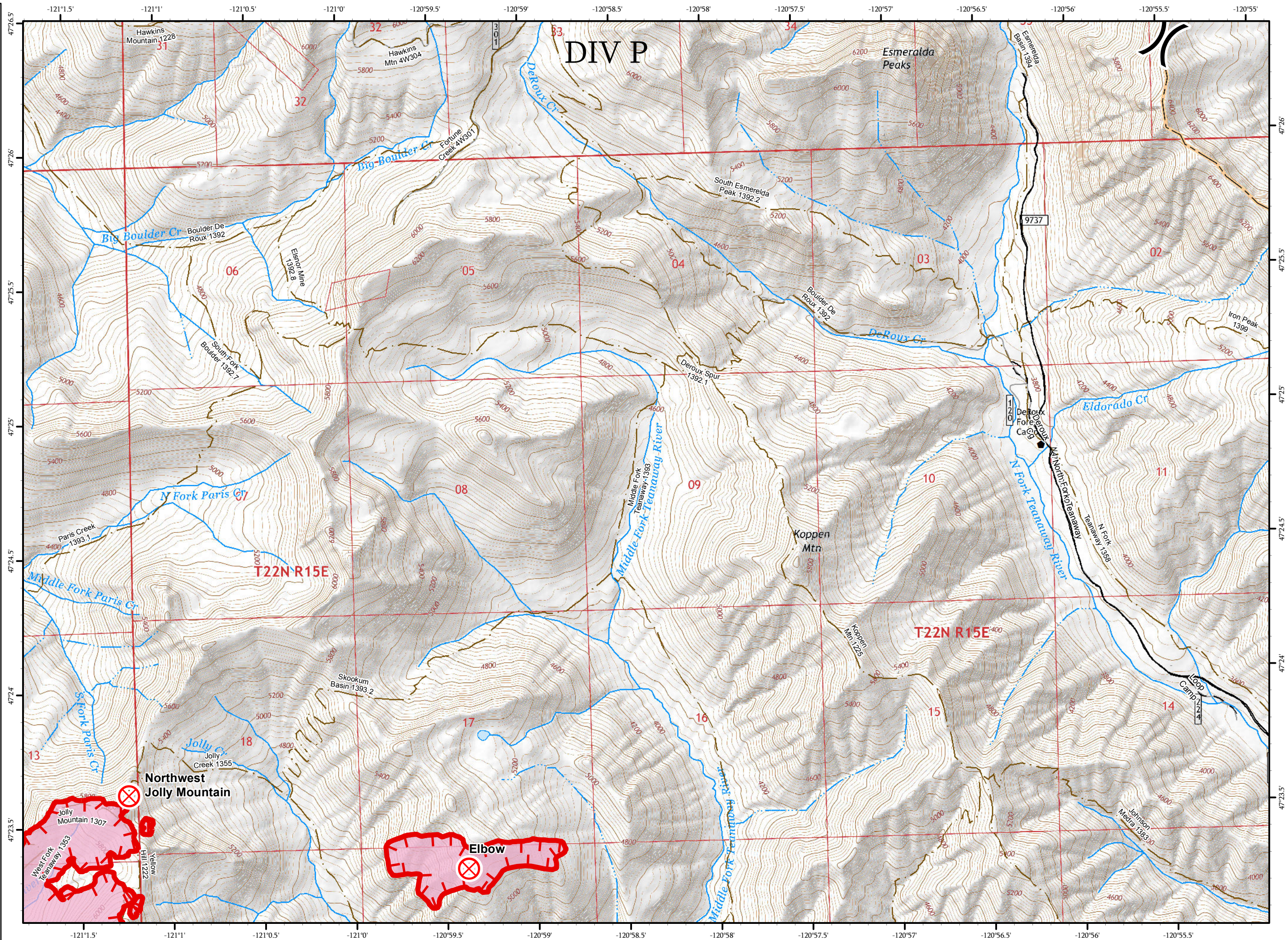
NAD 83 UTM Zone 10N





Miles

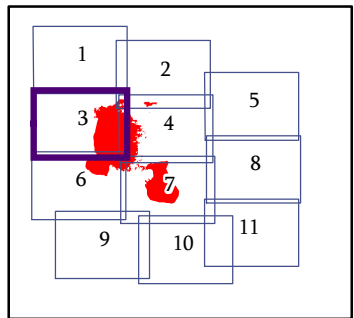
NAD 83 UTM Zone 10N





IAP MAP
PAGE 3 OF 11
Jolly Mountain Fire
WA-OWF-000361
August 31, 2017
7,692 Acres
Perimeter Flight
8/30/2017 @ 1500 Hrs
1:24,000

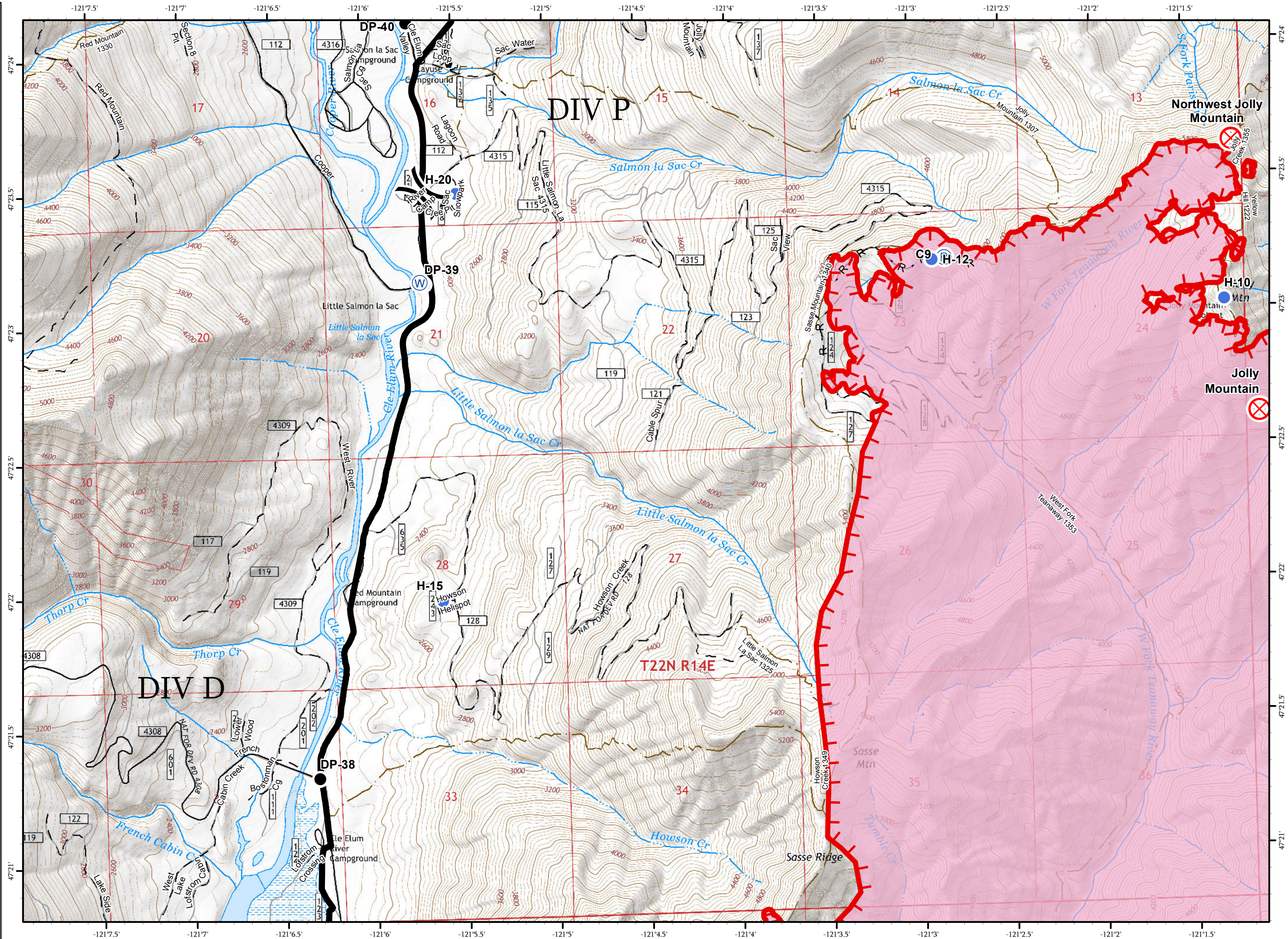
- Drop Point
- ⊗ Fire Origin
- Helispot
- Ⓡ Repeater
- Ⓢ Water Source
- ⎓ Division Break
- ┌ Uncontrolled Fire Edge
- Completed Operational Line
- R - R Road as Completed Line
- ◆ Triaged Structure
- Roads
- - 4WD/Unimproved
- FS Trails

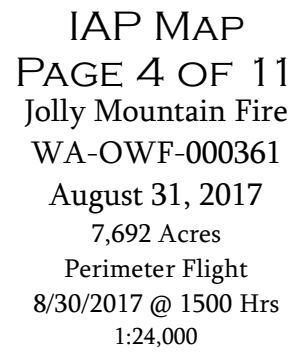








0 1/4 1/2

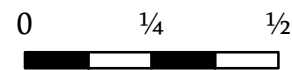
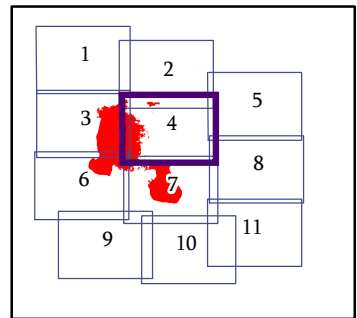
Miles

NAD 83 UTM Zone 10N

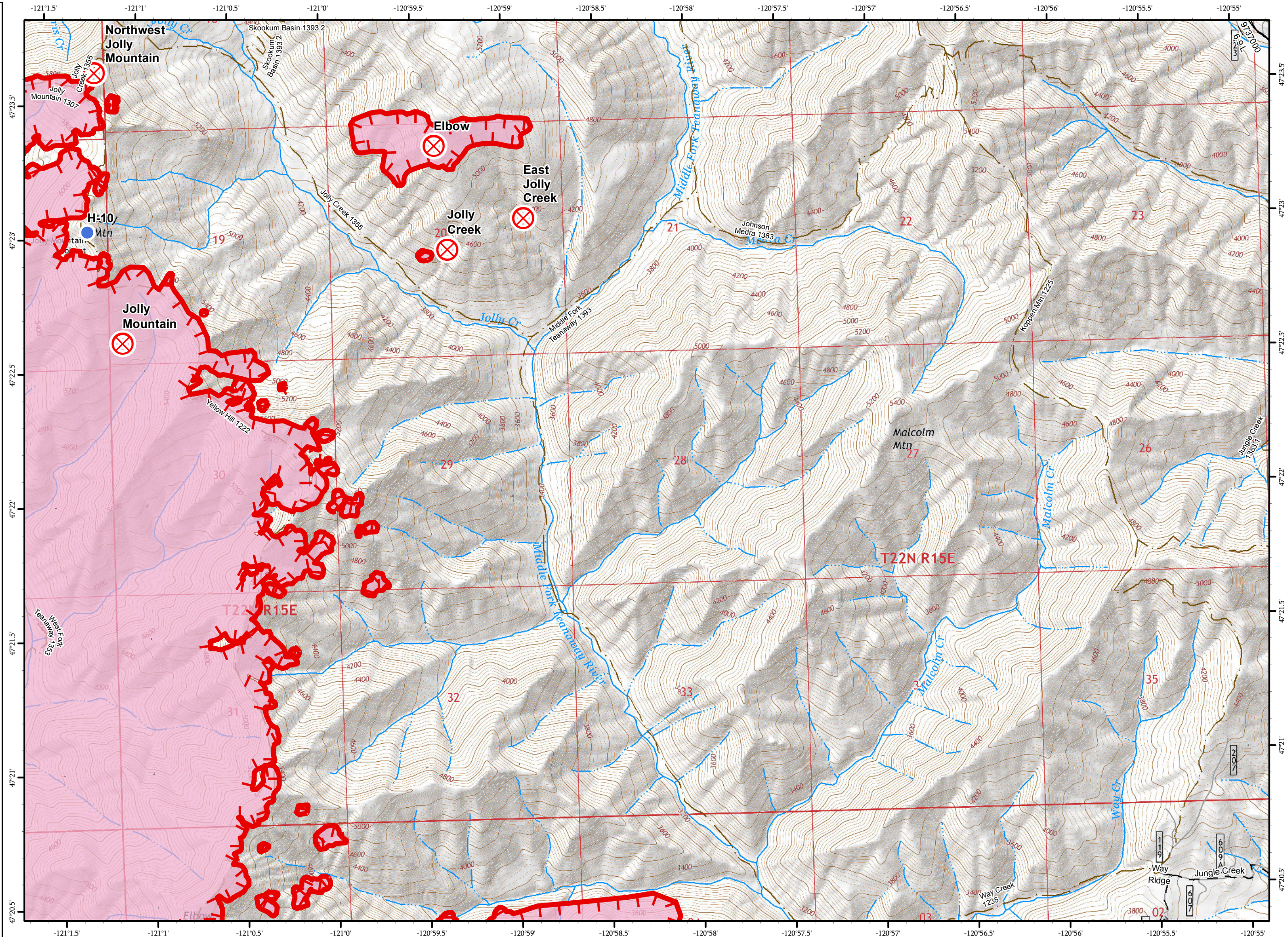


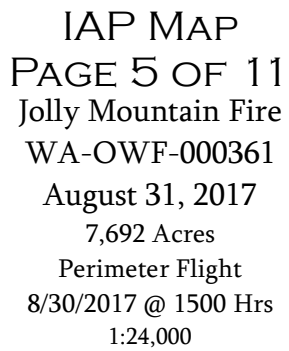





-  Fire Origin
-  Helispot
-  Uncontrolled Fire Edge
-  Roads
-  4WD/Unimproved
-  FS Trails

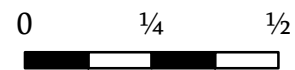
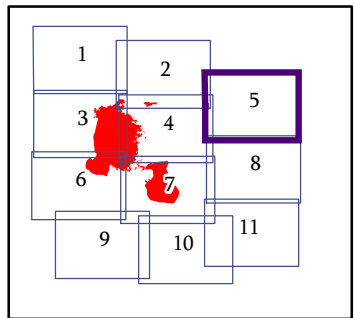


Miles
NAD 83 UTM Zone 10N

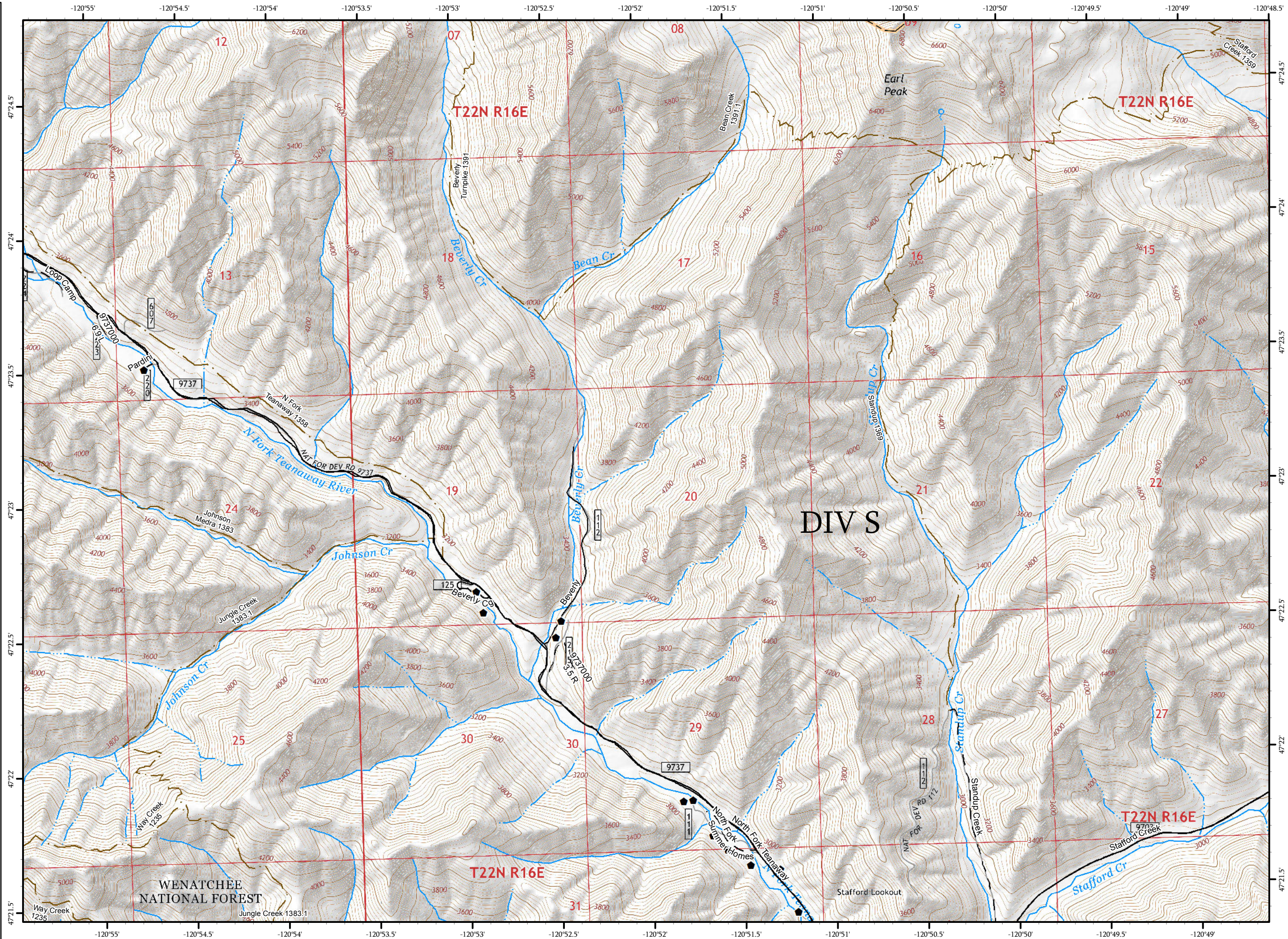




-  Triaged Structure
 Roads
 4WD/Unimproved
 FS Trails



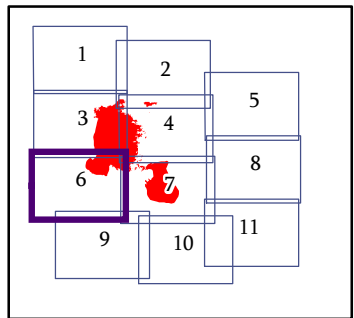
Miles
NAD 83 UTM Zone 10N





IAP MAP
PAGE 6 OF 11
Jolly Mountain Fire
WA-OWF-000361
August 31, 2017
7,692 Acres
Perimeter Flight
8/30/2017 @ 1500 Hrs
1:24,000

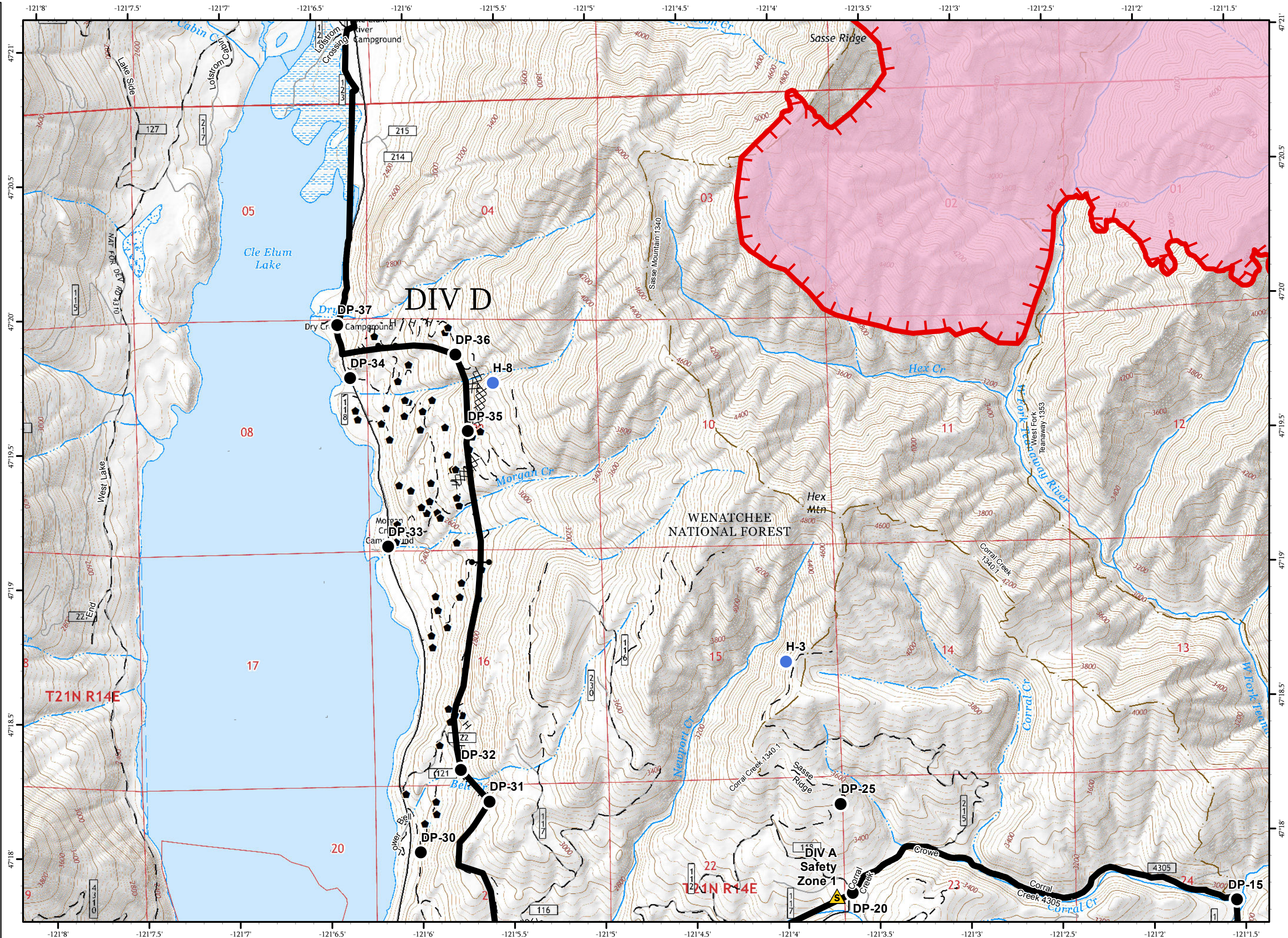
- Drop Point
- Gate
- Helispot
- ▲ Safety Zone
- ┌ Uncontrolled Fire Edge
- Completed Operational Line
- XXXX Completed Dozer Line
- H - H Completed Hand Line
- Triaged Structure
- Roads
- - 4WD/Unimproved
- ... FS Trails



0 1/4 1/2

Miles

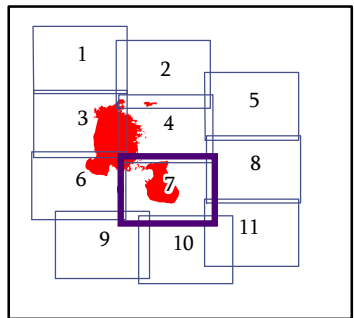
NAD 83 UTM Zone 10N





IAP MAP
PAGE 7 OF 11
Jolly Mountain Fire
WA-OWF-000361
August 31, 2017
7,692 Acres
Perimeter Flight
8/30/2017 @ 1500 Hrs
1:24,000

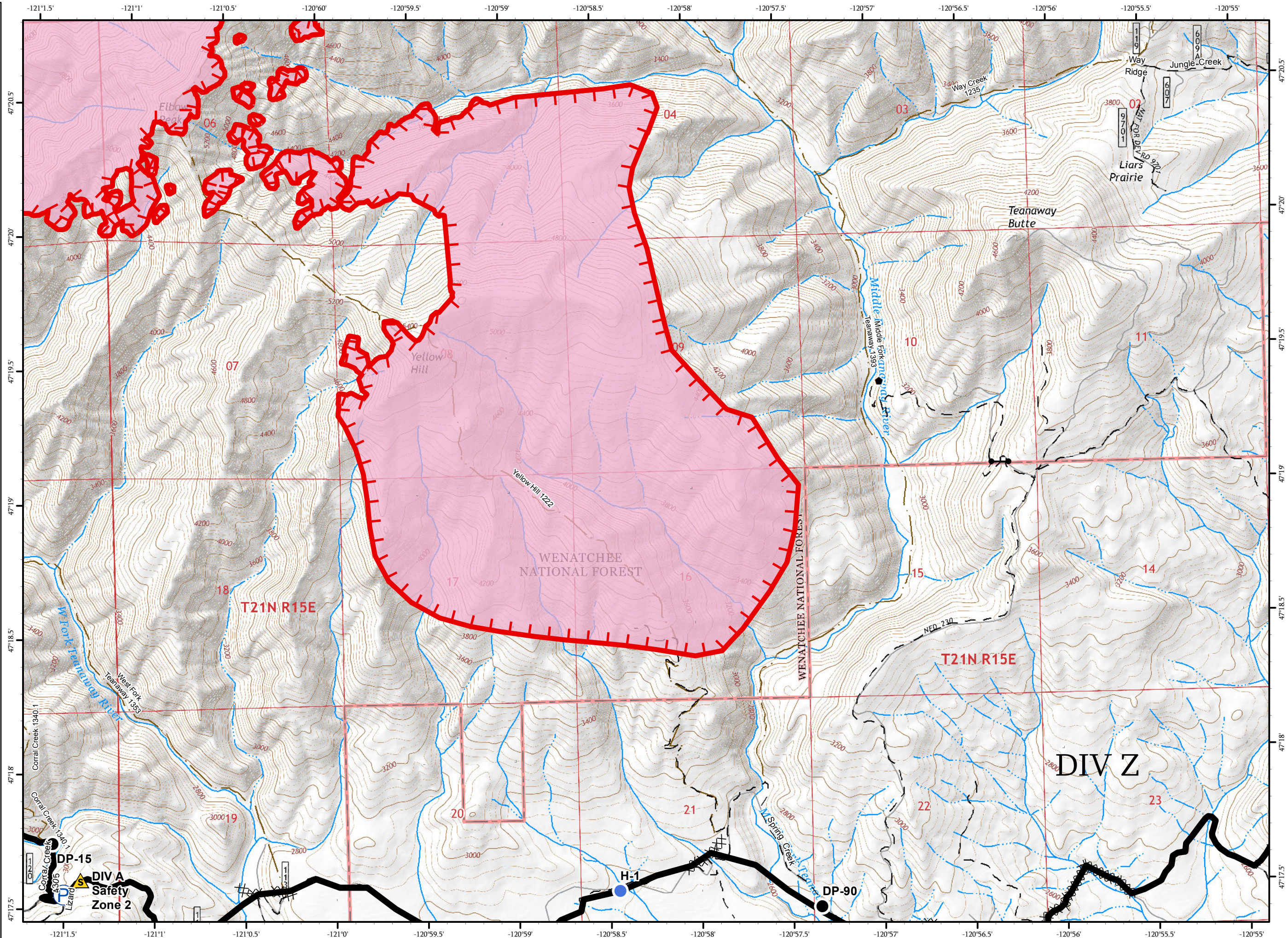
- Drop Point
- Gate
- Helispot
- P Pump
- ▲ Safety Zone
- Uncontrolled Fire Edge
- Completed Operational Line
- Completed Dozer Line
- H - H Completed Hand Line
- Triaged Structure
- Roads
- 4WD/Unimproved
- FS Trails



0 1/4 1/2

Miles

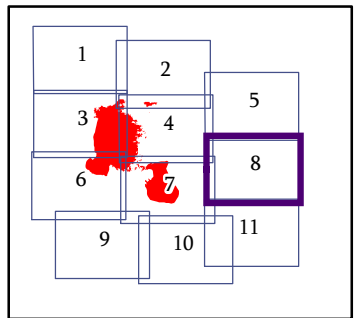
NAD 83 UTM Zone 10N





IAP MAP
PAGE 8 OF 11
Jolly Mountain Fire
WA-OWF-000361
August 31, 2017
7,692 Acres
Perimeter Flight
8/30/2017 @ 1500 Hrs
1:24,000

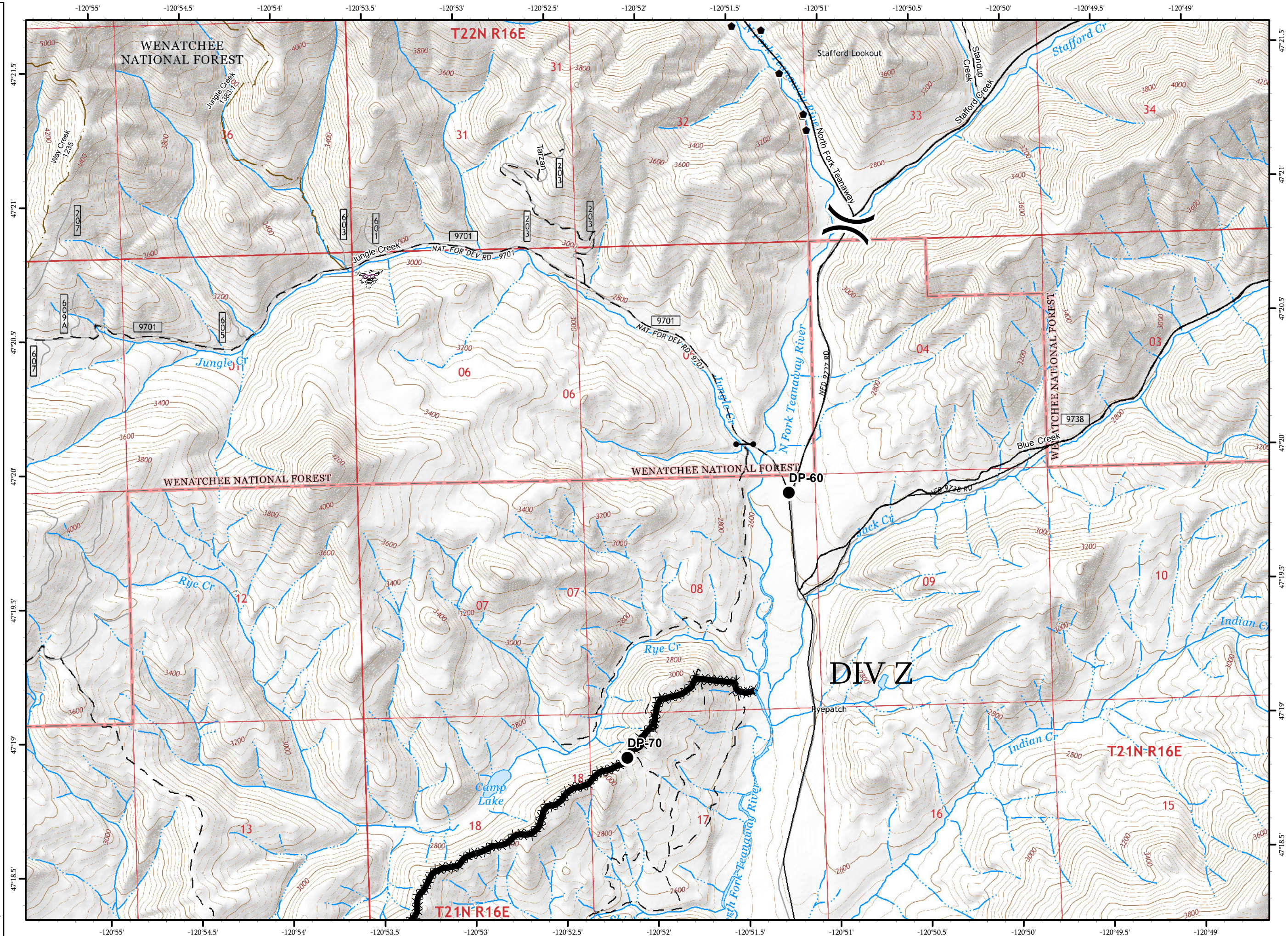
- Drop Point
- Gate
-)(Division Break
- Completed Operational Line
- XXXXX Completed Dozer Line
- ◆ Triaged Structure
- Roads
- - 4WD/Unimproved
- - FS Trails



0 1/4 1/2

Miles

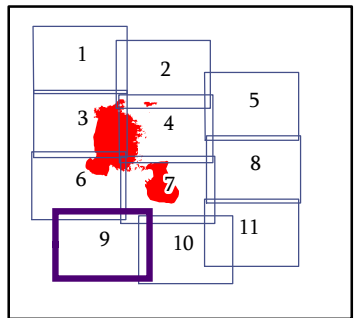
NAD 83 UTM Zone 10N





IAP MAP
PAGE 9 OF 11
Jolly Mountain Fire
WA-OWF-000361
August 31, 2017
7,692 Acres
Perimeter Flight
8/30/2017 @ 1500 Hrs
1:24,000

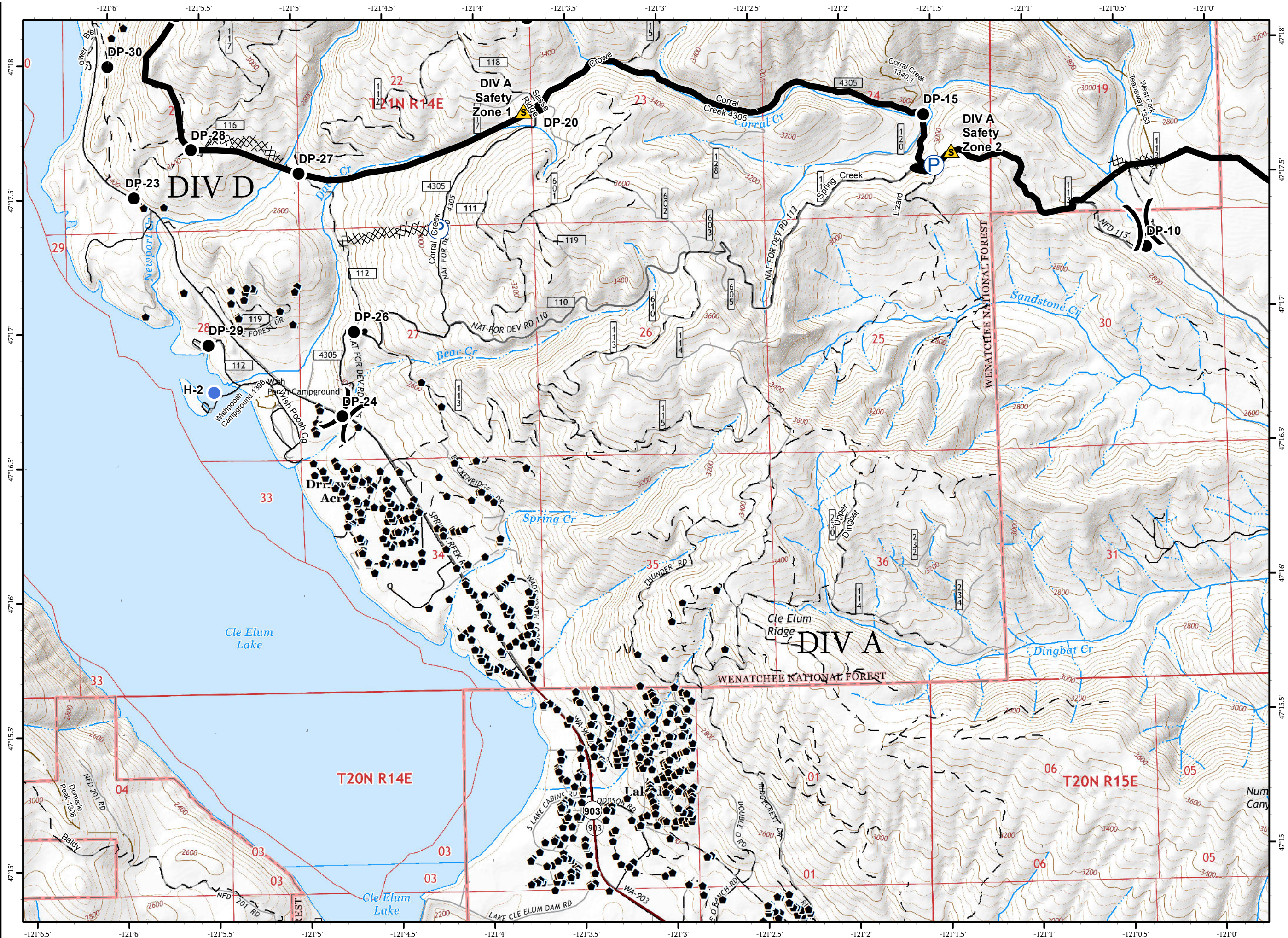
- Drop Point
- Gate
- Helispot
- (P) Pump
- ▲ Safety Zone
-) Division Break
- Completed Operational Line
- XXXXX Completed Dozer Line
- H - H Completed Hand Line
- Triaged Structure
- State Hwy
- Roads
- - 4WD/Unimproved
- - FS Trails



0 1/4 1/2

Miles

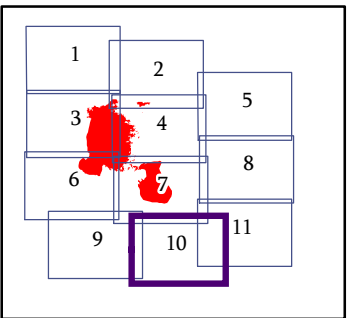
NAD 83 UTM Zone 10N





IAP MAP
PAGE 10 OF 11
Jolly Mountain Fire
WA-OWF-000361
August 31, 2017
7,692 Acres
Perimeter Flight
8/30/2017 @ 1500 Hrs
1:24,000

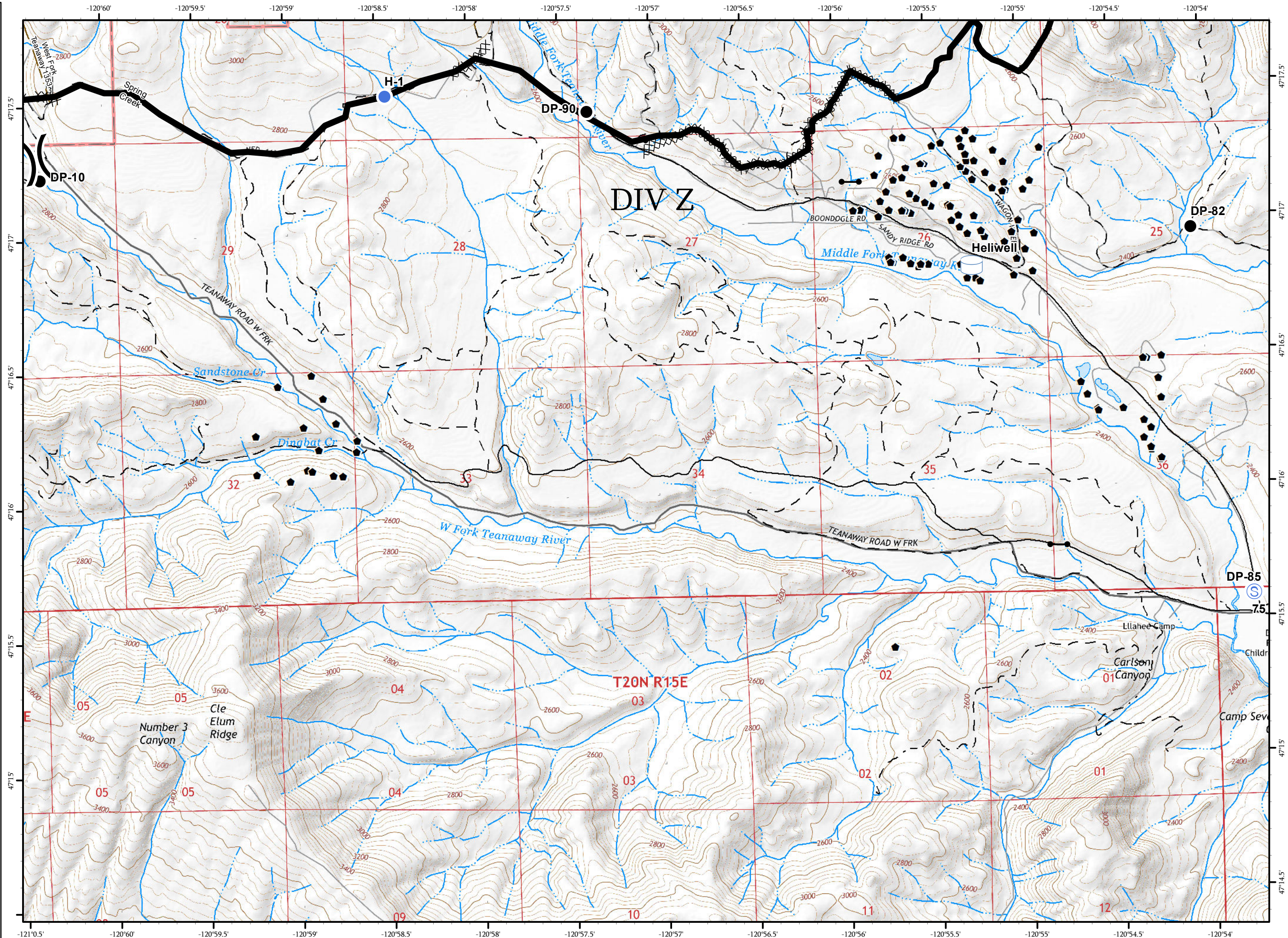
- Drop Point
- Gate
- Helispot
- Ⓢ Staging Area
- Ⓢ Water Tank
- ⌋ Division Break
- Completed Operational Line
- XXXX Completed Dozer Line
- H - H Completed Hand Line
- ◆ Triaged Structure
- Roads
- - 4WD/Unimproved
- FS Trails



0 1/4 1/2

Miles

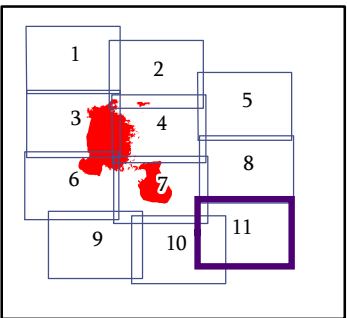
NAD 83 UTM Zone 10N





IAP MAP
PAGE 11 OF 11
Jolly Mountain Fire
WA-OWF-000361
August 31, 2017
7,692 Acres
Perimeter Flight
8/30/2017 @ 1500 Hrs
1:24,000

- Drop Point
- Gate
- Ⓢ Staging Area
- Ⓢ Water Tank
- Completed Operational Line
- XXXX Completed Dozer Line
- H - H Completed Hand Line
- ◆ Triaged Structure
- Roads
- - 4WD/Unimproved



0 1/4 1/2

Miles

NAD 83 UTM Zone 10N

