



IAP MAP INDEX

Jolly Mountain Fire
WA-OWF-000361
August 28, 2017

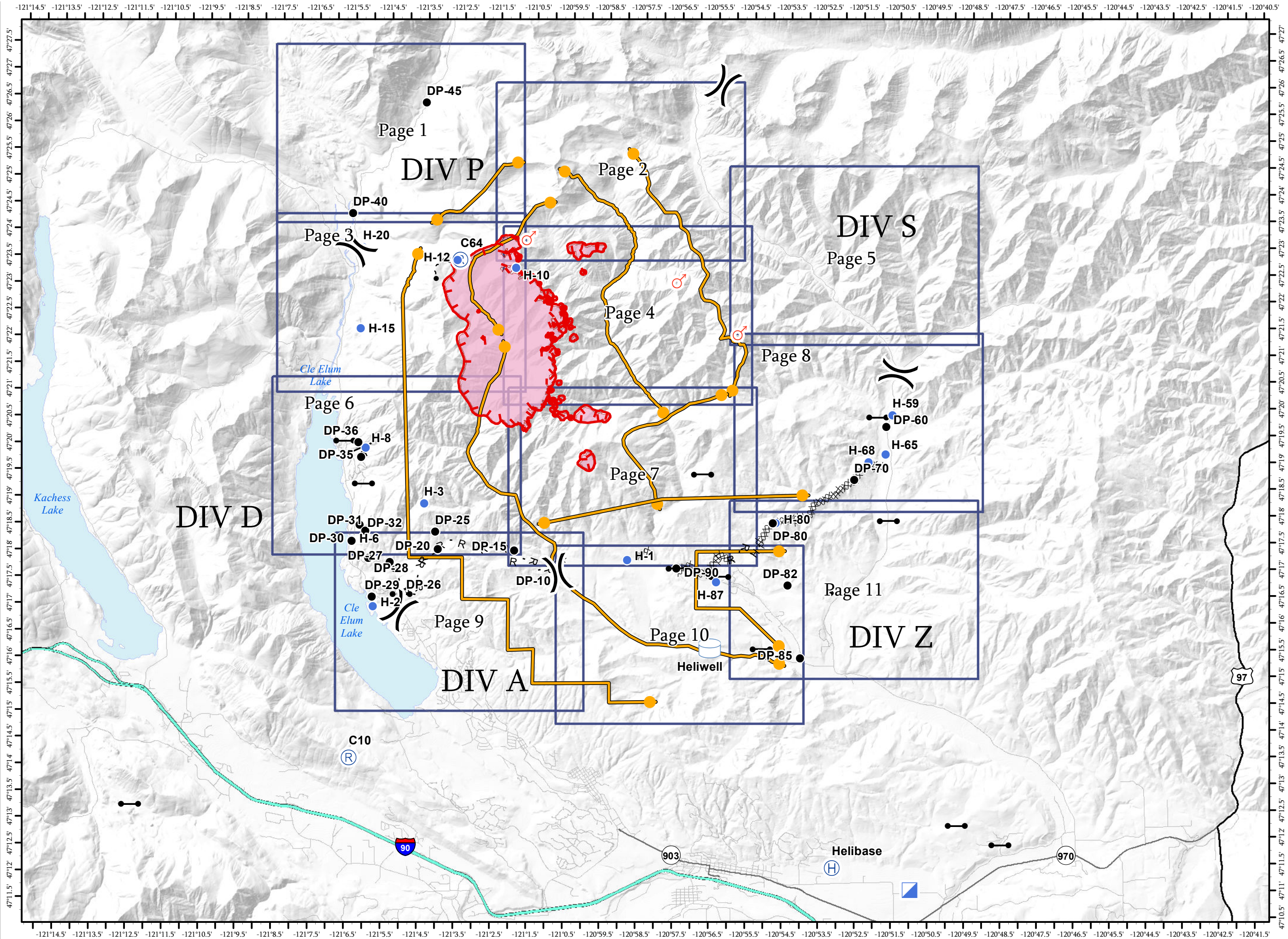
4,402 Acres
Perimeter Flight
8/27/2017 @ 1500 Hrs

- Drop Point
- Gate
- Ⓜ Helibase
- Helispot
- ▢ Incident Command Post
- Ⓡ Repeater
- ♂ Spot Fire
- Ⓢ Water Tank
- ⌋ Division Break
- 🔴 Uncontrolled Fire Edge
- ⌘ Completed Dozer Line
- ⌘ Completed Hand Line
- ⌘ Road as Completed Line
- ⌘ Proposed Dozer Line
- ⌘ Highlighted Manmade Feature
- Management Action Point



0 1/2 1 2
Miles

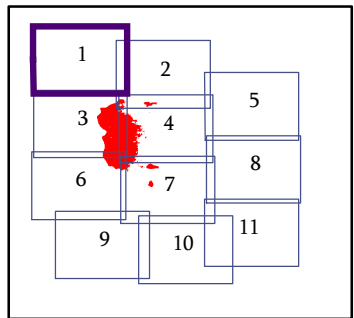
NAD 83 UTM Zone 10N





IAP MAP
PAGE 1 OF 11
Jolly Mountain Fire
WA-OWF-000361
August 28, 2017
4,402 Acres
Perimeter Flight
8/27/2017 @ 1500 Hrs
1:24,000

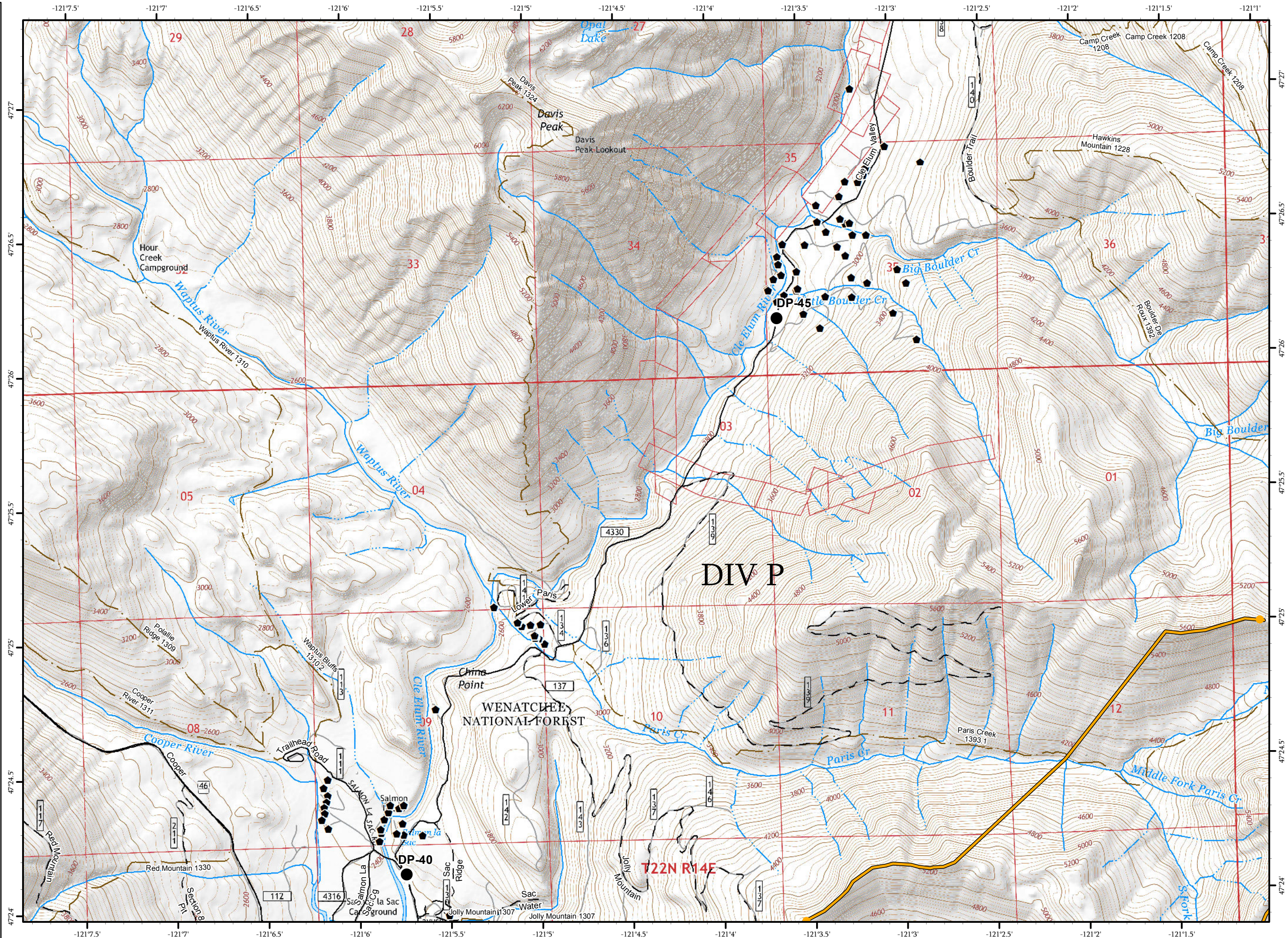
- Drop Point
- Management Action Point
- ◆ Triaged Structure
- Roads
- - 4WD/Unimproved
- - FS Trails


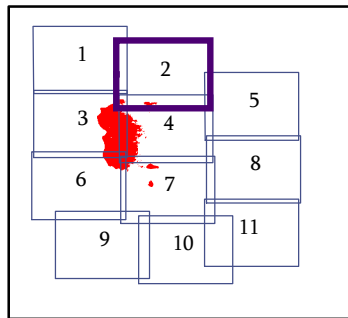
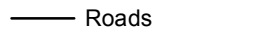
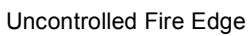
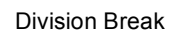
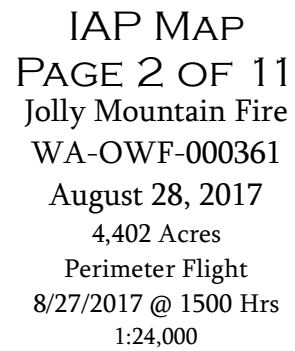


0 1/4 1/2

Miles

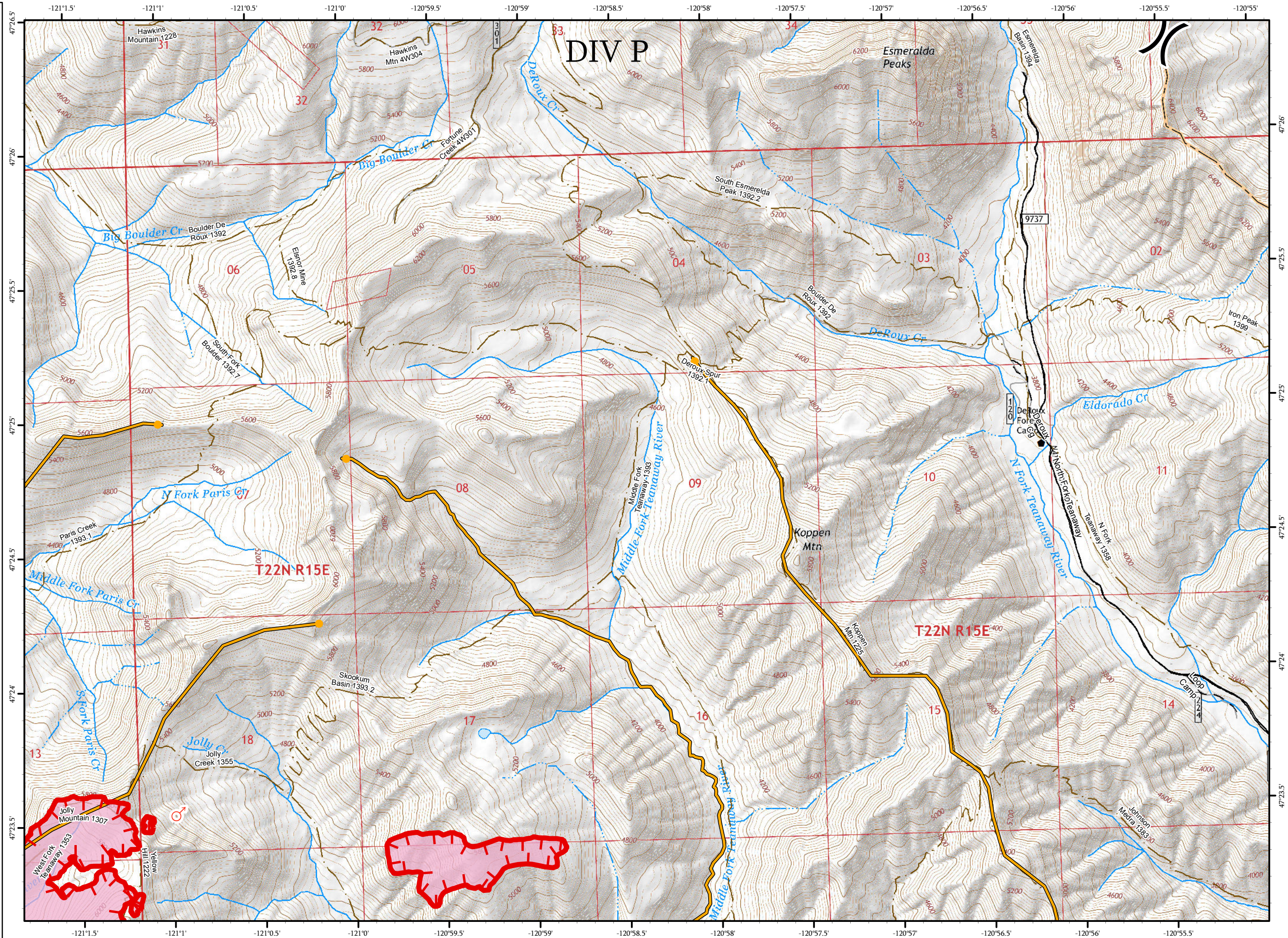
NAD 83 UTM Zone 10N





Miles

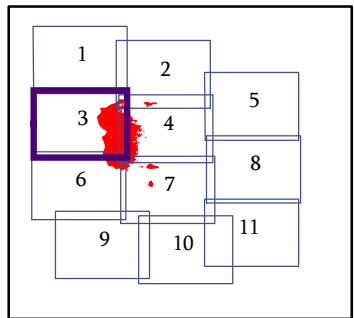
NAD 83 UTM Zone 10N





IAP MAP
PAGE 3 OF 11
Jolly Mountain Fire
WA-OWF-000361
August 28, 2017
4,402 Acres
Perimeter Flight
8/27/2017 @ 1500 Hrs
1:24,000

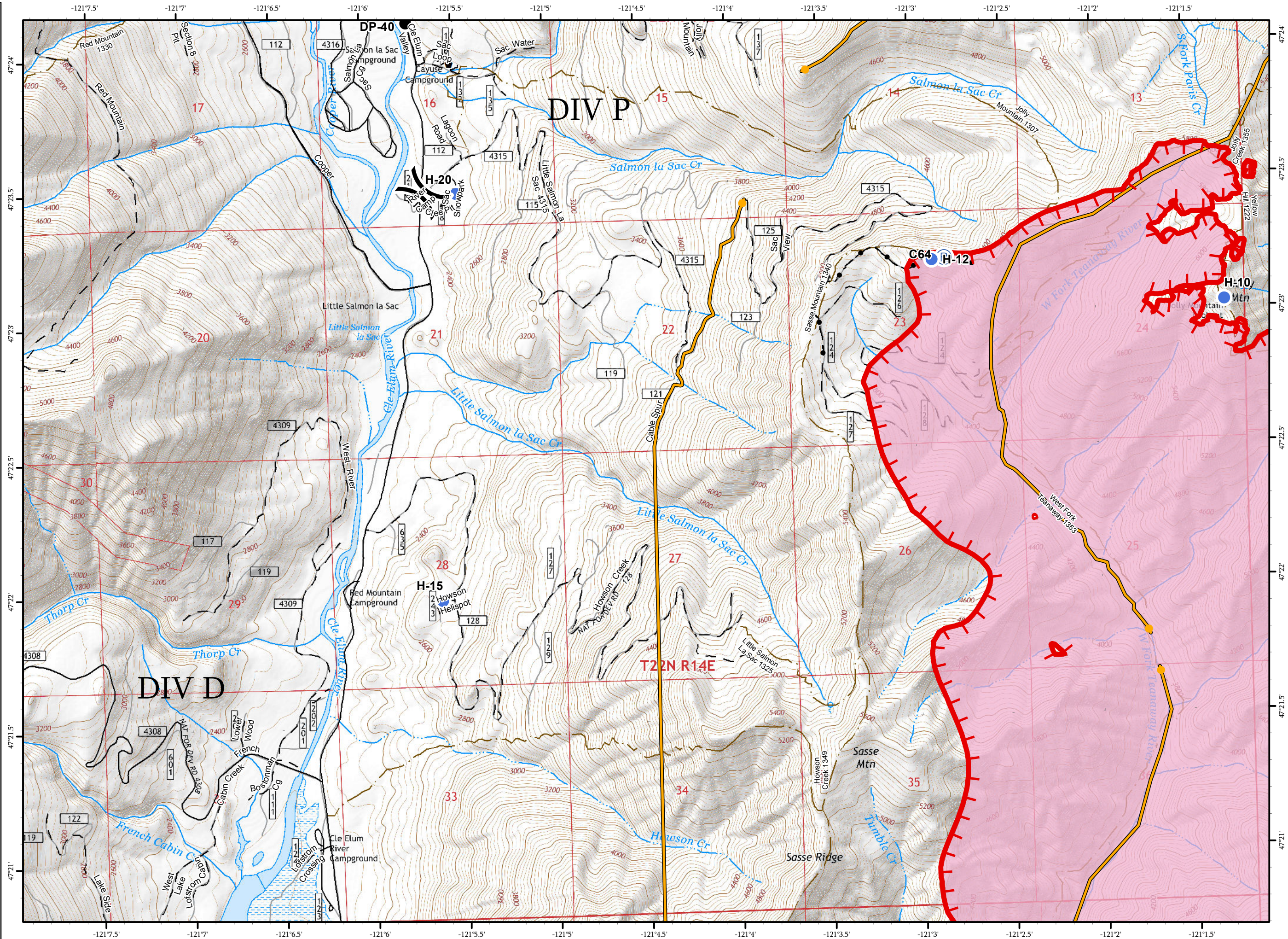
- Drop Point
- Helisport
- Ⓡ Repeater
- ⌋ Division Break
- └─┘ Uncontrolled Fire Edge
- ⋯ Highlighted Manmade Feature
- ▬ Management Action Point
- ▬ Triaged Structure
- ▬ Roads
- ▬ 4WD/Unimproved
- ▬ FS Trails



0 1/4 1/2

Miles

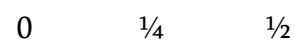
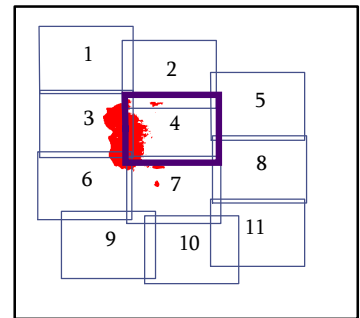
NAD 83 UTM Zone 10N



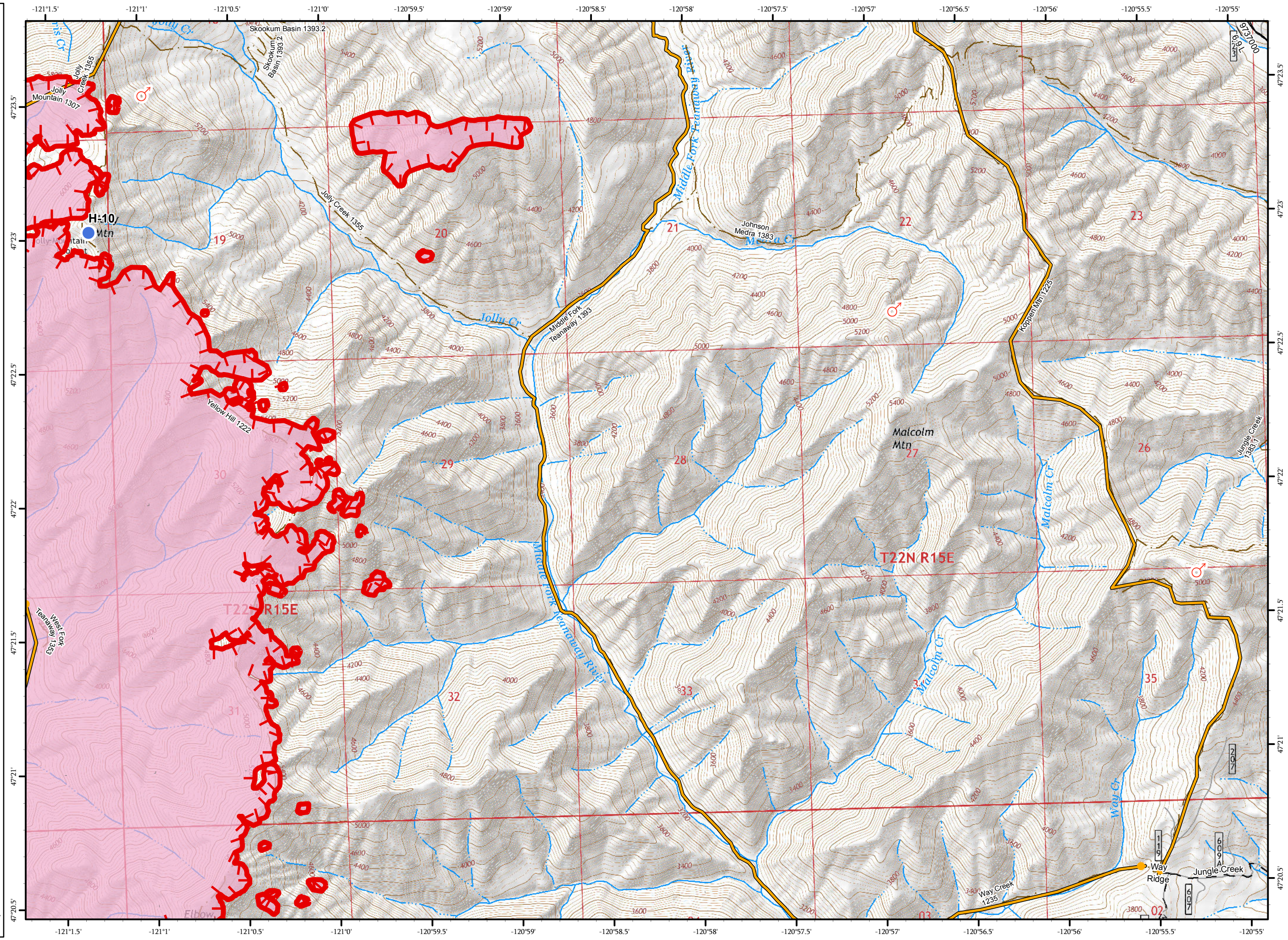


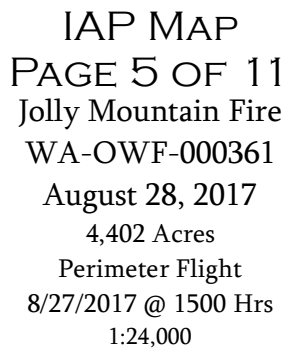
IAP MAP
PAGE 4 OF 11
Jolly Mountain Fire
WA-OWF-000361
August 28, 2017
4,402 Acres
Perimeter Flight
8/27/2017 @ 1500 Hrs
1:24,000







- Helispot
- ♂ Spot Fire
- Uncontrolled Fire Edge
- Management Action Point
- Roads
- - 4WD/Unimproved
- - - FS Trails

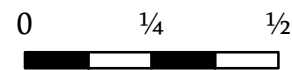
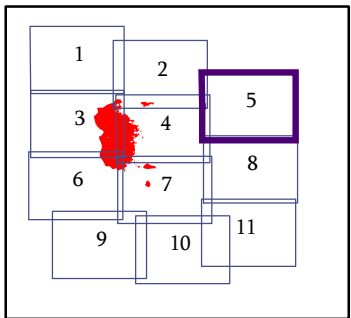


Miles
NAD 83 UTM Zone 10N

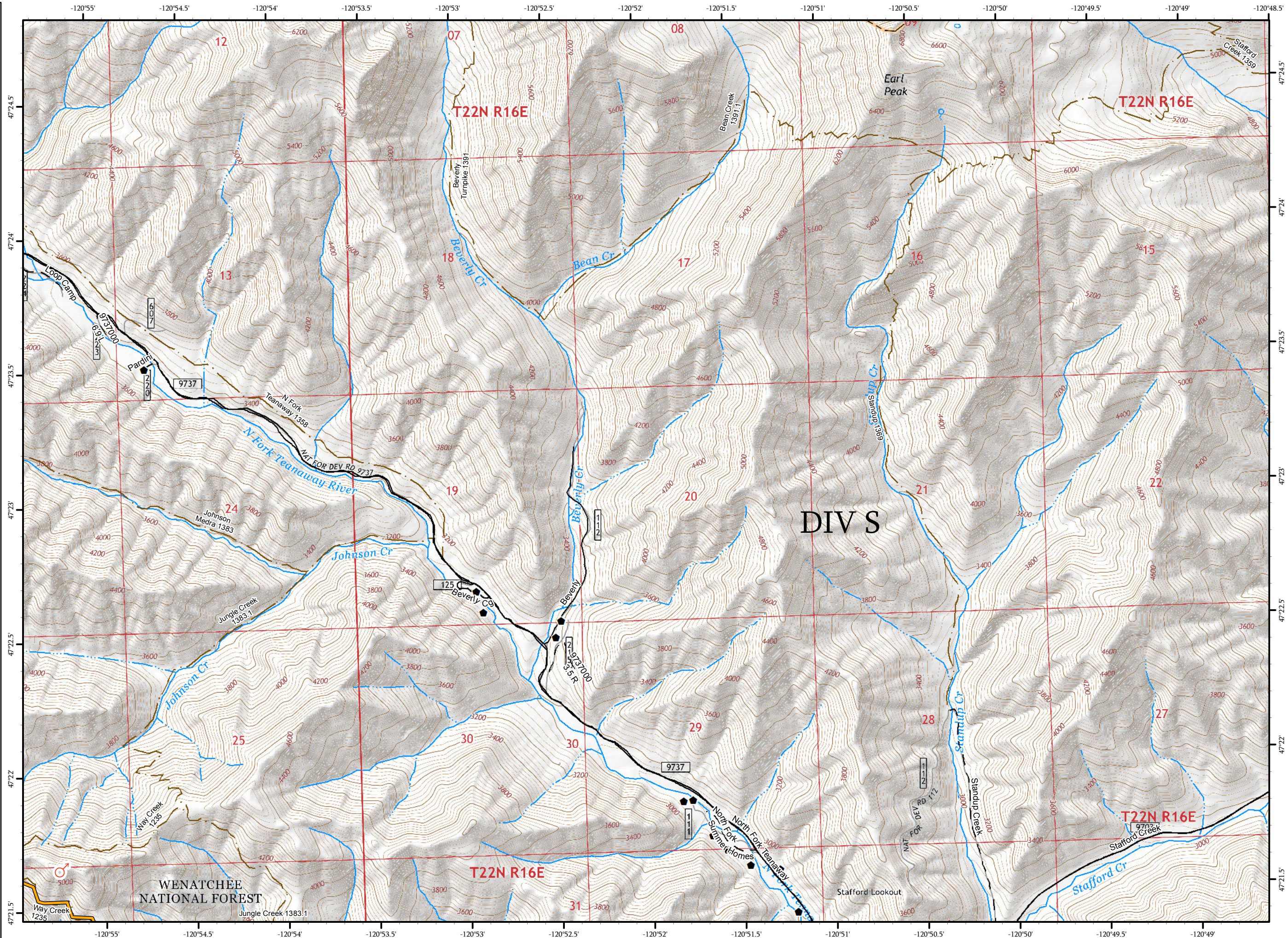


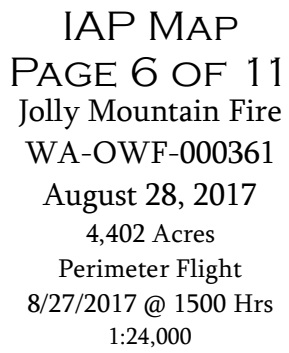














-  Spot Fire
-  Management Action Point
-  Triaged Structure
-  Roads
-  4WD/Unimproved
-  FS Trails


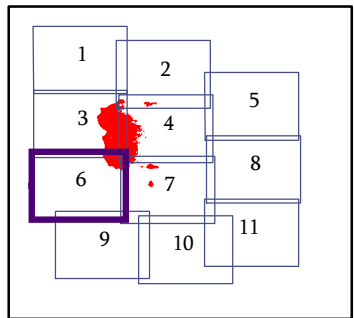


Miles
NAD 83 UTM Zone 10N

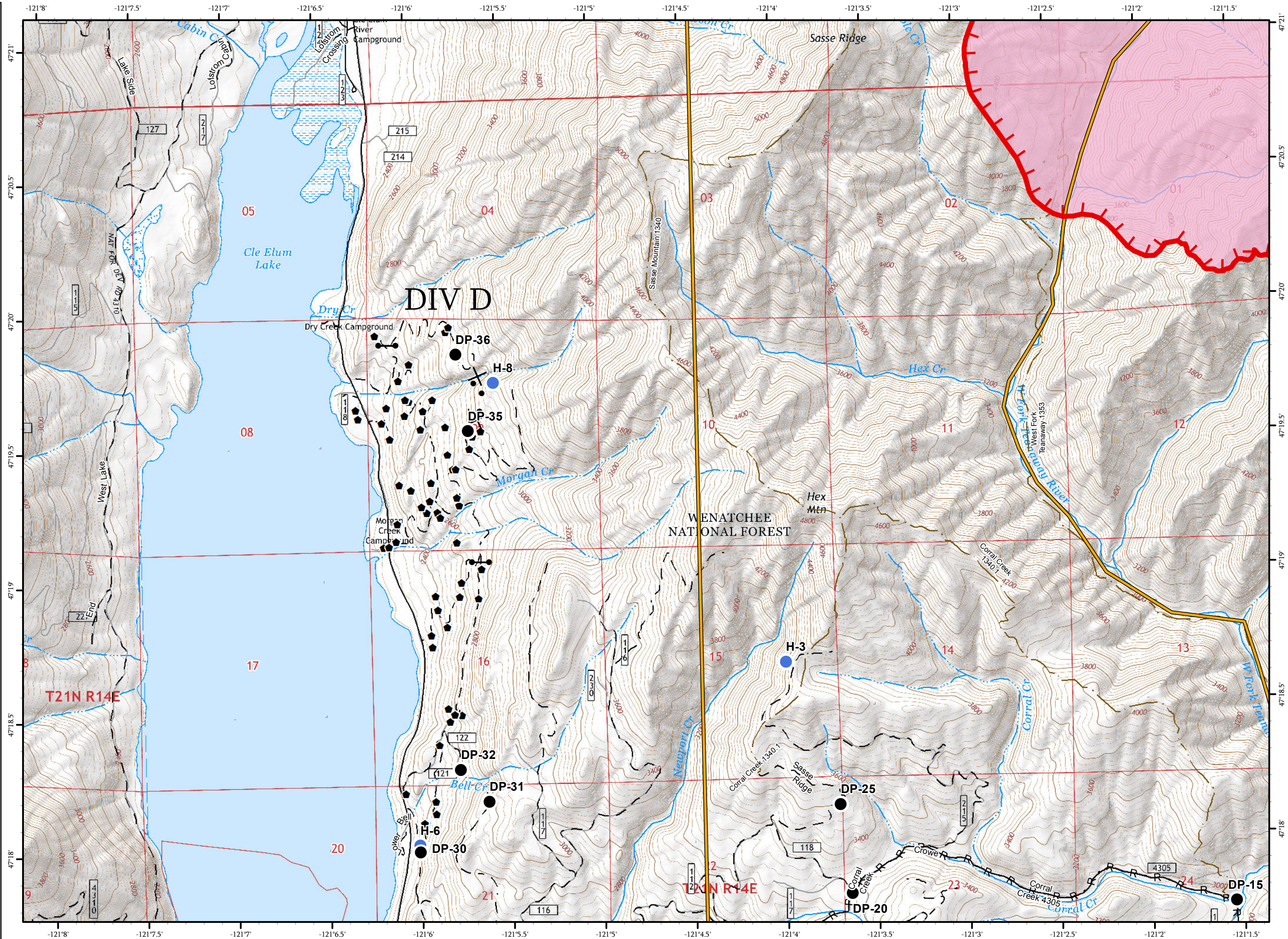




-  Drop Point
-  Gate
-  Helispot
-  Uncontrolled Fire Edge
-  R - R Road as Completed Line
-   Proposed Dozer Line
-  Management Action Point
-  Triaged Structure
-  Roads
-  4WD/Unimproved
-  FS Trails



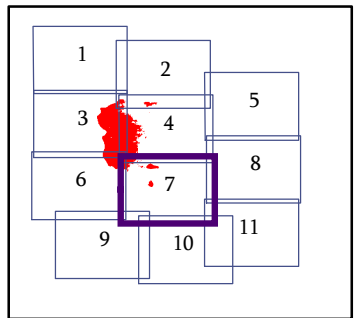
Miles





IAP MAP
PAGE 7 OF 11
Jolly Mountain Fire
WA-OWF-000361
August 28, 2017
4,402 Acres
Perimeter Flight
8/27/2017 @ 1500 Hrs
1:24,000

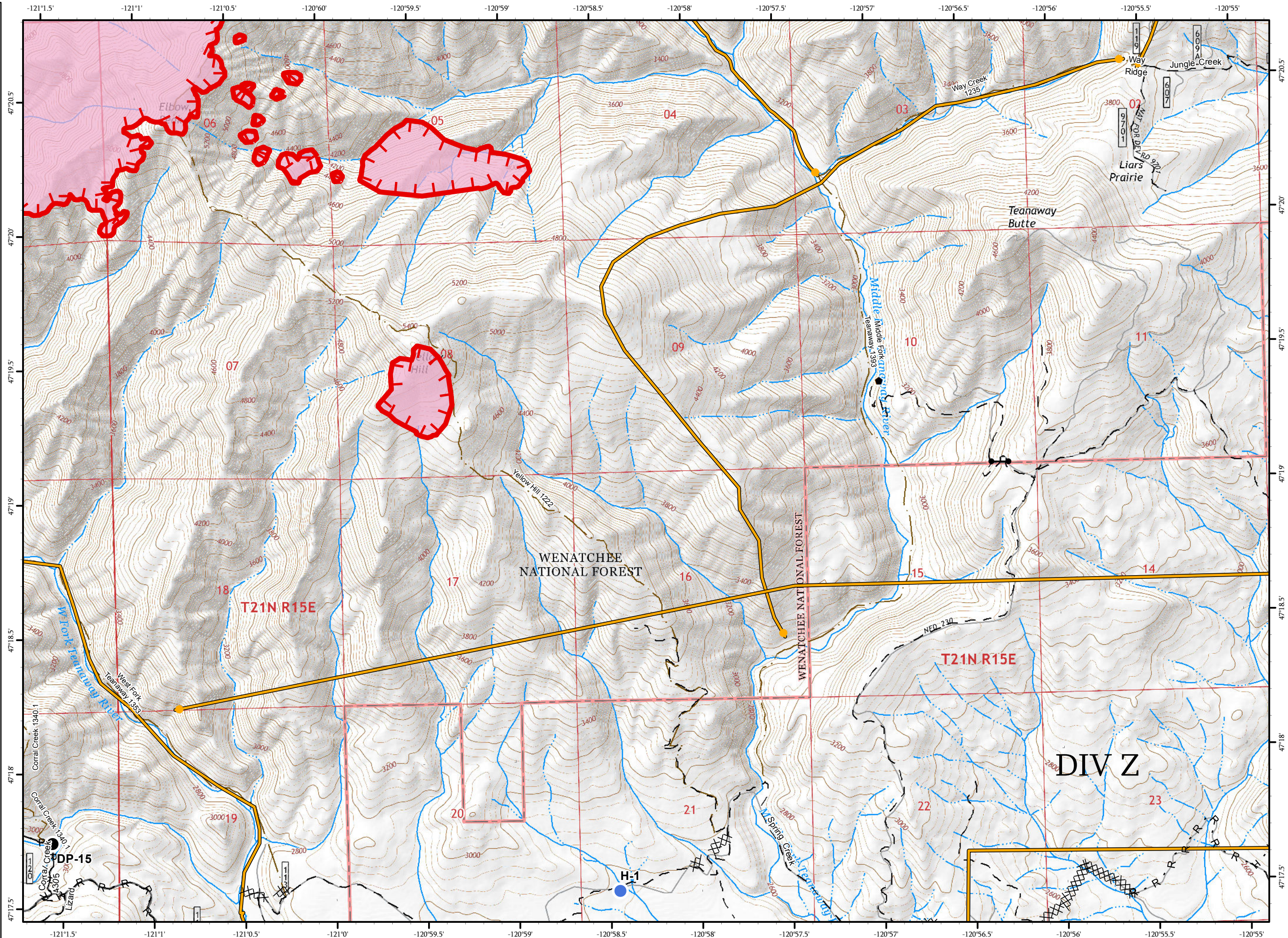
- Drop Point
- Gate
- Helispot
- Uncontrolled Fire Edge
- Completed Dozer Line
- H - H Completed Hand Line
- R - R Road as Completed Line
- Management Action Point
- Triaged Structure
- Roads
- 4WD/Unimproved
- FS Trails



0 1/4 1/2

Miles

NAD 83 UTM Zone 10N

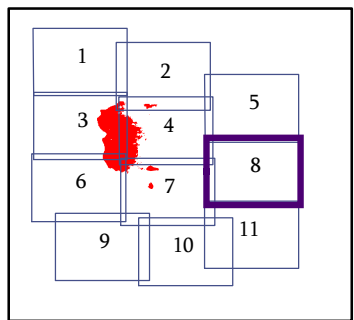




IAP MAP
PAGE 8 OF 11
Jolly Mountain Fire
WA-OWF-000361
August 28, 2017
4,402 Acres
Perimeter Flight
8/27/2017 @ 1500 Hrs
1:24,000

- Drop Point
- Gate
- Helispot
- ⬆ Spot Fire
- ⌋ Division Break

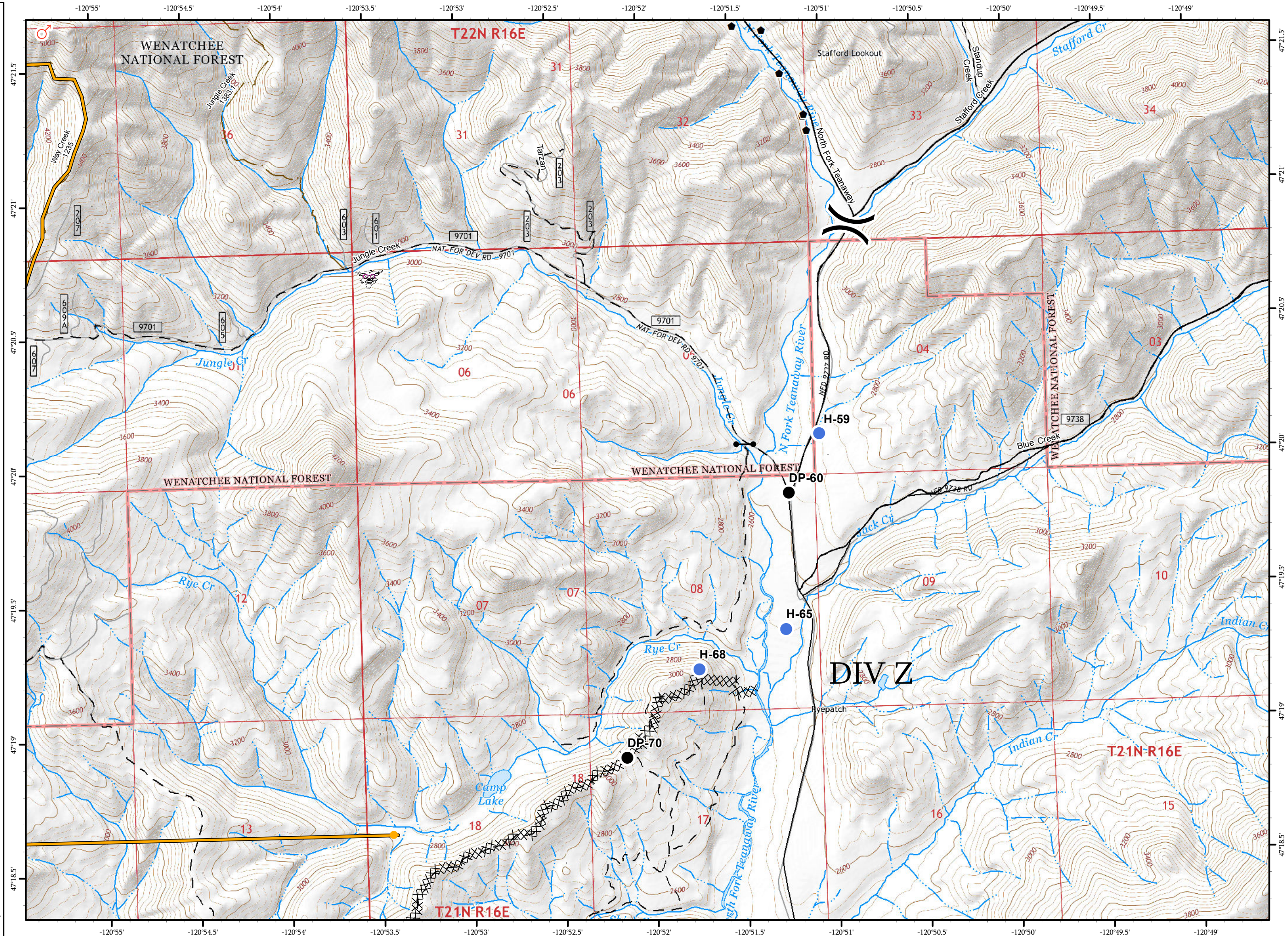
- XXXXX Completed Dozer Line
- Management Action Point
- ▲ Triaged Structure
- Roads
- - 4WD/Unimproved
- - - FS Trails



0 1/4 1/2

Miles

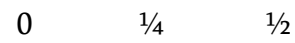
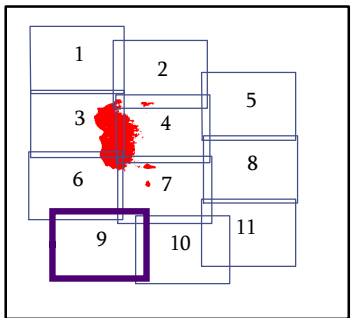
NAD 83 UTM Zone 10N



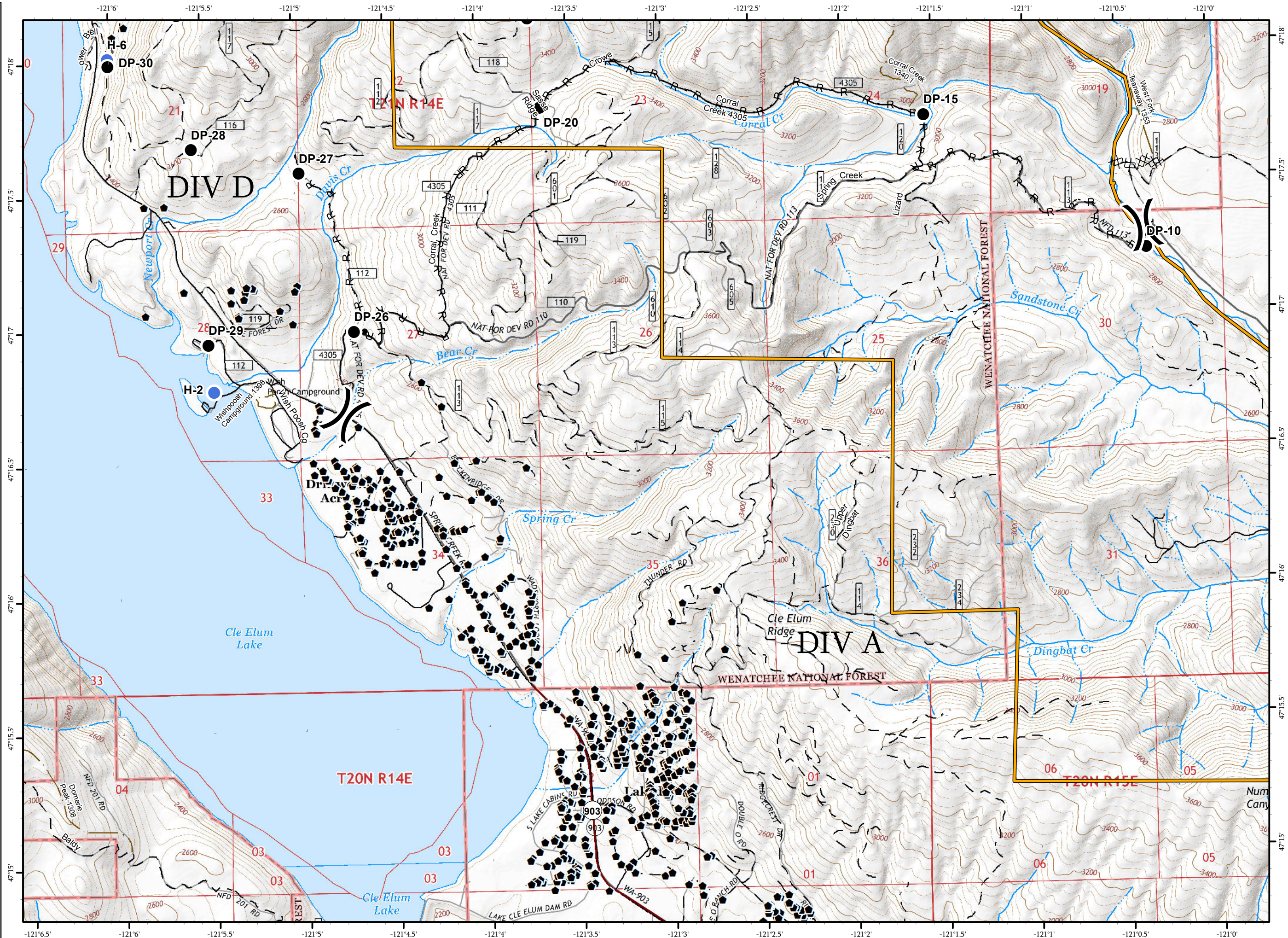


IAP MAP
PAGE 9 OF 11
Jolly Mountain Fire
WA-OWF-000361
August 28, 2017
4,402 Acres
Perimeter Flight
8/27/2017 @ 1500 Hrs
1:24,000

- Drop Point
- Gate
- Helispot
-)(Division Break
- XXXXX Completed Dozer Line
- H - H Completed Hand Line
- R - R Road as Completed Line
- Management Action Point
- Triaged Structure
- State Hwy
- Roads
- 4WD/Unimproved
- FS Trails




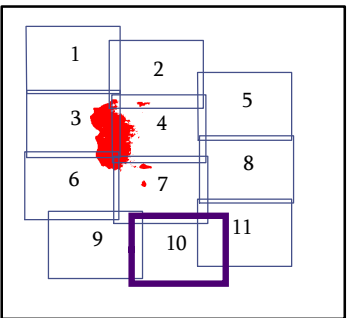
Miles
NAD 83 UTM Zone 10N



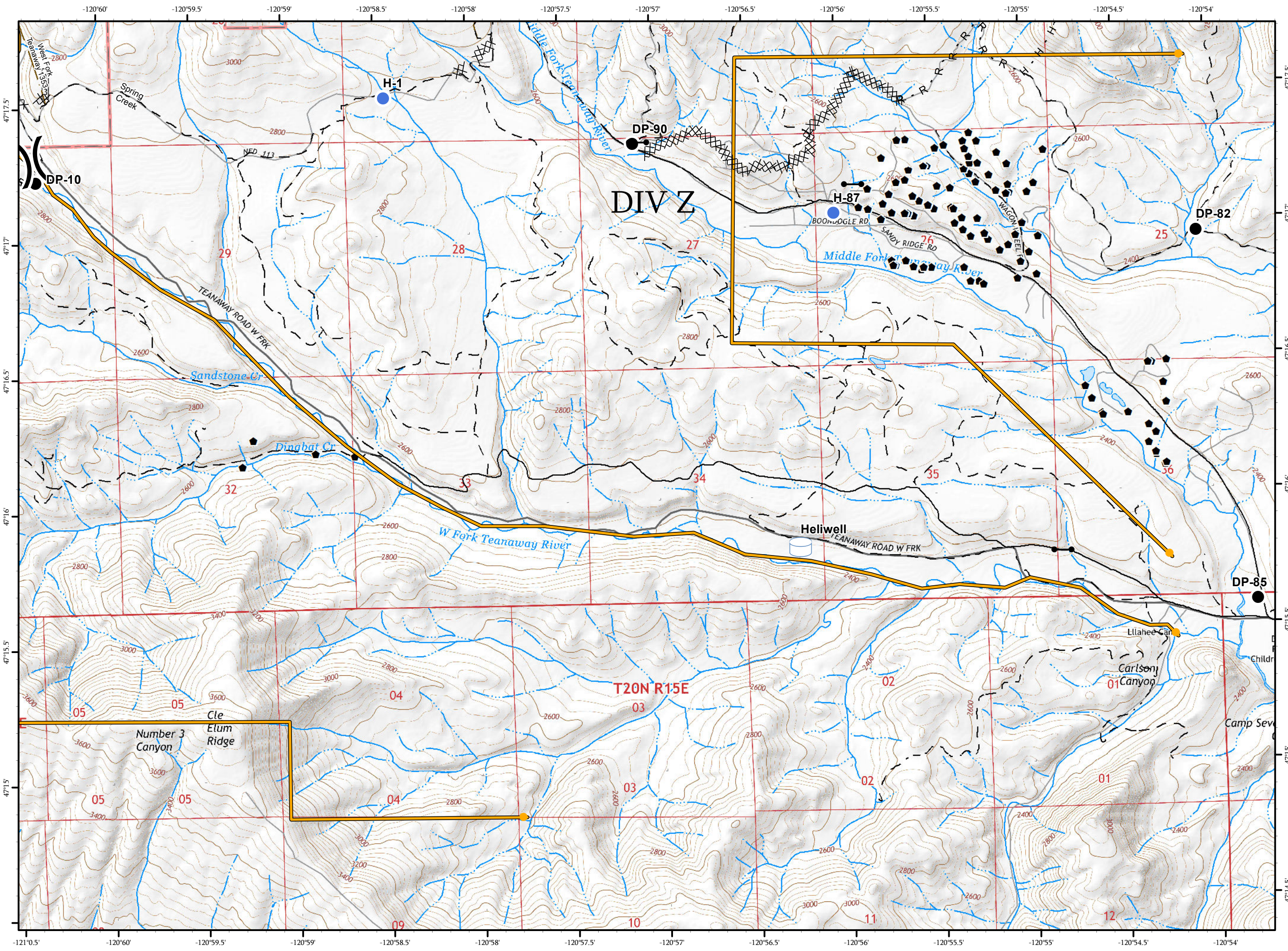


IAP MAP
PAGE 10 OF 11
Jolly Mountain Fire
WA-OWF-000361
August 28, 2017
4,402 Acres
Perimeter Flight
8/27/2017 @ 1500 Hrs
1:24,000

- Drop Point
- Gate
- Helispot
- Water Tank
-)) Division Break
- XXXXX Completed Dozer Line
- H - H Completed Hand Line
- R - R Road as Completed Line
- Management Action Point
- ▲ Triaged Structure
- Roads
- - 4WD/Unimproved
- - FS Trails



Miles
NAD 83 UTM Zone 10N





IAP MAP
PAGE 11 OF 11
Jolly Mountain Fire
WA-OWF-000361
August 28, 2017
4,402 Acres
Perimeter Flight
8/27/2017 @ 1500 Hrs
1:24,000

- Drop Point
- Gate
- Helispot
- XXXXX Completed Dozer Line
- H - H Completed Hand Line
- R - R Road as Completed Line
- Management Action Point
- Triaged Structure
- Roads
- - 4WD/Unimproved

