










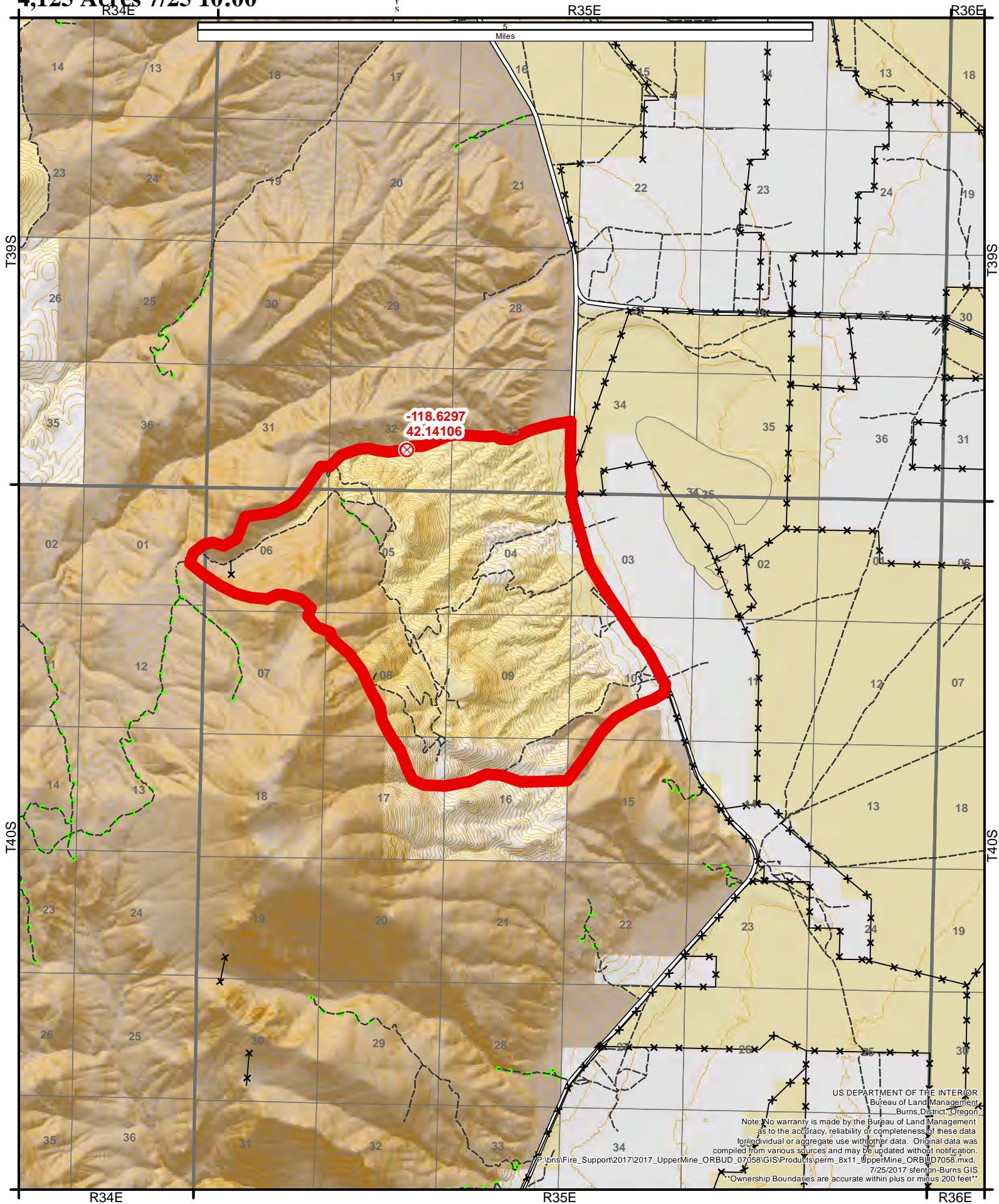
Upper Mine OR-BUD-7058 Perimeter Map 4,125 Acres 7/25 10:00

-  Fire Origin
-  Perimeter 7/25 10:00
-  Fences



-  Bureau of Land Management
-  Privately Owned
-  BLM Wilderness Study Area

-  Paved or Graveled Road
-  Primitive or Unknown Surface
-  WSA Route (Way)



US DEPARTMENT OF THE INTERIOR
Bureau of Land Management
Burns District, Oregon

Note: No warranty is made by the Bureau of Land Management as to the accuracy, reliability or completeness of these data for individual or aggregate use with other data. Original data was compiled from various sources and may be updated without notification.

F:\bns\Fire_Support\2017\2017_UpperMine_ORBUD_07058\GIS\Products\perm_8x11_UpperMine_ORBUD7058.mxd, 7/25/2017 slenton-Burns GIS

Ownership Boundaries are accurate within plus or minus 200 feet