



























**Umpqua North Complex
OR-UPF-000406
August 26, 2017
13,546 Total Acres
as of 8/23 2251 hrs
BRANCH III**

- | | |
|--|-------------------------------|
|  | Camp |
|  | Drop Point |
|  | Helispot |
|  | Repeater |
|  | Water Source |
|  | Division Break |
|  | Branch Break |
|  | Structures |
|  | TFR |
|  | Mile Post |
|  | Bridge |
|  | Uncontrolled Fire Edge |
|  | Completed Line |
|  | Completed Dozer Line |
|  | Completed Hand Line |
|  | Proposed Dozer Line |
|  | Strategic Confinement Options |
|  | Powerline |
|  | Contours 100' Intervals |
|  | Current Fire Perimeter |
|  | Umpqua North Complex |
|  | Active Timber Sales |
|  | National Park Service |
|  | Private |
|  | United States Forest Service |
|  | National Forest Boundary |

Num	Name	Acres
305	DL Dog Prairie	319
320	DL Devil	114
357	Ragged Ridge	1,561
372	Oak Nob	59
380	Fall Creek	2,934
390	NU Twin #3	110
392	Brokentooth	591
393	DL Mudd 2	134
398	Calif Copeland	660
408	NU Twin #4	6
409	NU Twin #1	356
414	DL Mudd	19
441	Happy Dog	6,662
444	DL 444	15
490	Copeland	4
TOTAL		13,546

Miles

