












Powerline OR-BUD-7045


Perimeter - 7/9 14:00
688 Acres

-  Fire Origin 7/8 19:12
-  Perimeter 7/9

-  Paved or Graveled Road
-  Primitive or Unknown Surface
-  Fence

-  Perennial Streams
-  Intermittent Streams
-  Intermittent Lake

- Land Administration
-  Bureau of Land Management
 -  Privately Owned
 -  BLM Wilderness Study Area



P:\bns\Fire_Support\2017\2017_Powerline_ORBUD_7045\GIS\Products\20170710\perm_24x18_Powerline_ORBUD7045.mxd,
sfenton-Burns GIS
Ownership Boundaries are accurate within plus or minus 200 feet

