

















**MILLI
IAP INDEX
OR-DEF-000843
9/02/2017**

IR Acres 22,718
8/31/2017 1952



-  Forest Boundary
-  Uncontrolled Fire Edge
-  Completed Line
-  Completed Dozer Line
-  H - H Completed Hand Line
-  Camp
-  Mobile Weather Unit
-  Trail Head
-  Helispot
-  Dip Site
-  Drop Point
-  Helibase
-  Staging Area
-  Water Source
-  Division Break
-  Wildfire Daily Fire Perimeter



0 1 2
Miles

