















-  Rodeo Grounds
-  Structure
-  Completed Line
-  Highway
-  20170831_0125_Milli_IntenseHeat
-  20170831_0125_Milli_ScatteredHeat
-  20170831_0125_Milli_HeatPerimeter
-  Canal/Aque/Ditch
-  Stream - Intermittent
-  Stream - Perennial
-  US Bureau of Land Management
-  Oregon Dept of State Lands
-  Private
-  US Forest Service