















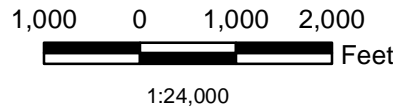


-  Forest Boundary
-  Uncontrolled Fire Edge
-  Completed Line
-  Completed Dozer Line
-  Completed Hand Line
-  Camp
-  Mobile Weather Unit
-  Trail Head
-  Helispot
-  Dip Site
-  Drop Point
-  Helibase
-  Staging Area
-  Water Source
-  Division Break
-  Wildfire Daily Fire Perimeter



1	2	3
4	5	6
7	15	8
10	11	12
	13	14