

MILLI
IAP MAP
PAGE 3
OR-DEF-000843











8/31/2017

GIS Acres 21,703

8/29/2017 2036



-  Forest Boundary
-  Uncontrolled Fire Edge
-  Completed Line
-  Completed Dozer Line
-  Completed Hand Line

-  Camp
-  Mobile Weather Unit
-  Trail Head
-  Helispot
-  Dip Site
-  Drop Point
-  Helibase
-  Staging Area
-  Water Source
-  Division Break

 Wildfire Daily Fire Perimeter



1,000 0 1,000 2,000
Feet

1:24,000

1	2	3
4	5	6
7	15	8
10	11	12
	13	14