





SOUTHWEST AREA TYPE I
INCIDENT MANAGEMENT TEAM 2
JOHN PERSON - INCIDENT COMMANDER


MILLI
IAP INDEX MAP
OR-DEF-000843
8/31/2017
GIS Acres 21,703
8/29/2017 2036





 Forest Boundary


 Uncontrolled Fire Edge


 Completed Line


 Completed Dozer Line


 Completed Hand Line


 Camp


 Mobile Weather Unit


 Trail Head


 Helispot


 Dip Site


 Drop Point


 Helibase

 Staging Area

 Water Source

 Division Break

 Wildfire Daily Fire Perimeter



N
W E
S

0

1

2

Miles