

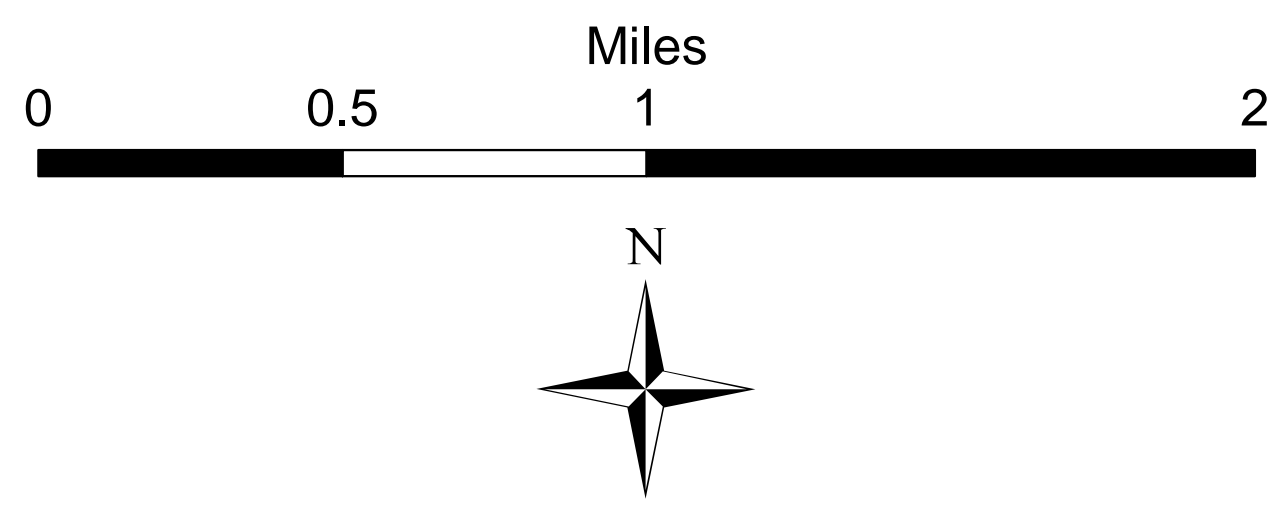



SOUTHWEST AREA TYPE 1
INCIDENT MANAGEMENT TEAM 2
JOHN PIERSON - INCIDENT COMMANDER


MILLI DIV E
OPERATIONS MAP
OR-DEF-000843
8/30/2017


GIS ACRES 21,100
8/29/2017 0202








- 


Dip Site
- 


Drop Point
- 


Helibase
- 


Helispot
- 


Hot Spot
- 


Mobile Weather Unit
- 


Pump
- 


Staging Area
- 

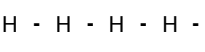
Water Source
- 


Trailhead
- 


Division Break
- 


Uncontrolled Fire Edge
- 


Completed Line
- 


Completed Dozer Line
- 

Completed Hand Line
- 

fire_history_1960+
- 

Wilderness
- 

Forest Service
- 

State
- 

Private

