















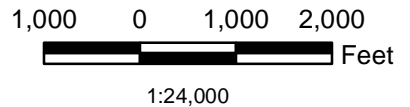


**MILLI**  
**IAP MAP**  
**PAGE 1**  
**OR-DEF-000843**  
**8/30/2017**  
GIS Acres 21,100  
8/29/2017 0202



-  Camp
-  Mobile Weather Unit
-  Trail Head
-  Helispot
-  Dip Site
-  Drop Point
-  Helibase
-  Staging Area
-  Water Source
-  Division Break
-  Forest Boundary
-  Uncontrolled Fire Edge
-  Completed Line
-  Completed Dozer Line
-  Completed Hand Line
-  Wildfire Daily Fire Perimeter

















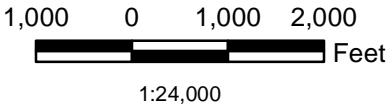
1	2	3
4	5	6
7	15	8
10	11	12
	13	14



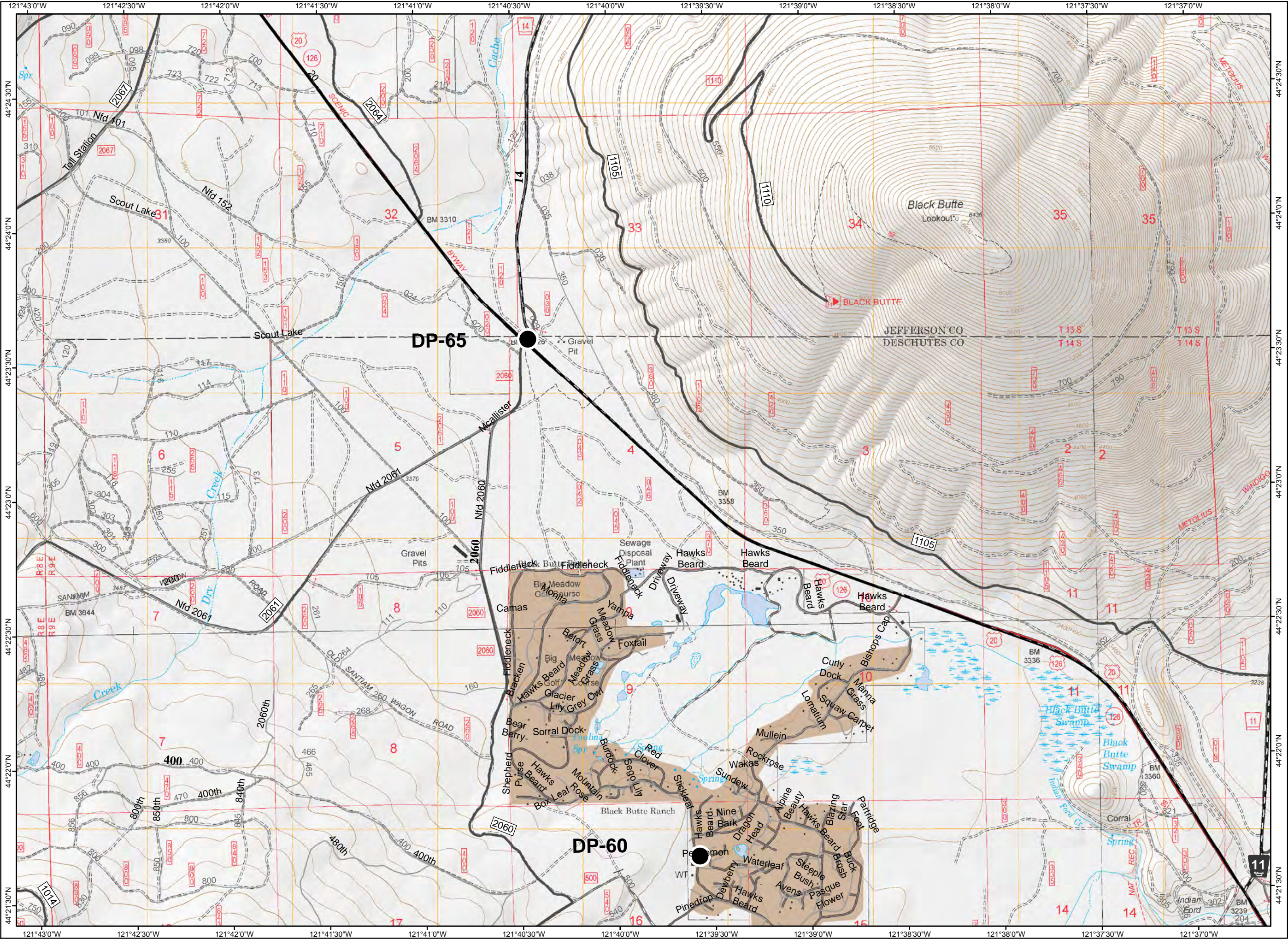
**MILLI**  
**IAP MAP**  
**PAGE 2**  
**OR-DEF-000843**  
**8/30/2017**  
GIS Acres 21,100  
8/29/2017 0202



-  Camp
-  Mobile Weather Unit
-  Trail Head
-  Helispot
-  Dip Site
-  Drop Point
-  Helibase
-  Staging Area
-  Water Source
-  Division Break
-  Forest Boundary
-  Uncontrolled Fire Edge
-  Completed Line
-  Completed Dozer Line
-  Completed Hand Line
-  Wildfire Daily Fire Perimeter



1	2	3
4	5	6
7	15	8
10	11	12
	13	14





















**MILLI**  
**IAP MAP**  
**PAGE 3**  
**OR-DEF-000843**  
**8/30/2017**

GIS Acres 21,100  
8/29/2017 0202



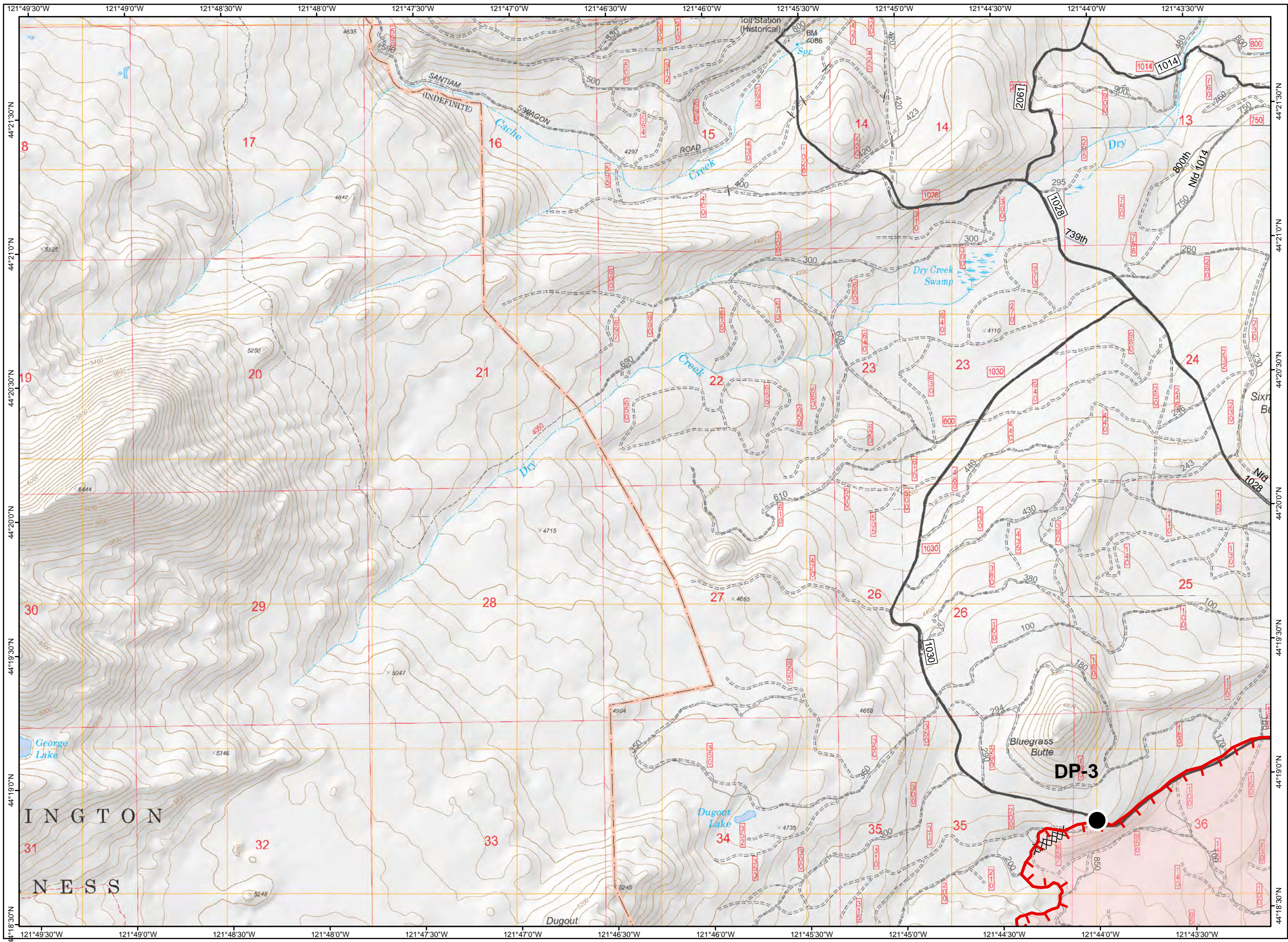
-  Camp
-  Mobile Weather Unit
-  Trail Head
-  Helispot
-  Dip Site
-  Drop Point
-  Helibase
-  Staging Area
-  Water Source
-  Division Break
-  Forest Boundary
-  Uncontrolled Fire Edge
-  Completed Line
-  Completed Dozer Line
-  Completed Hand Line
-  Wildfire Daily Fire Perimeter



1,000 0 1,000 2,000  
Feet  
1:24,000

















1	2	3
4	5	6
7	15	8
10	11	12
	13	14

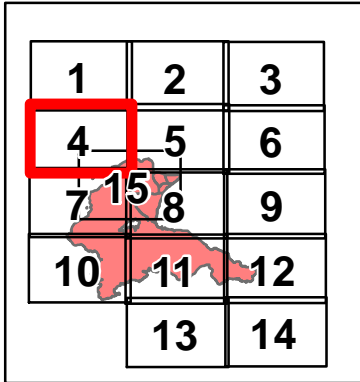
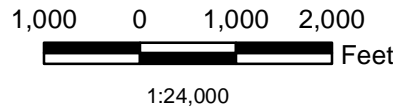




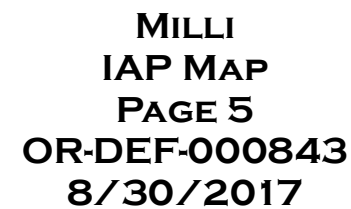
**MILLIE**  
**IAP MAP**  
**PAGE 4**  
**OR-DEF-000843**  
**8/30/2017**  
GIS Acres 21,100  
8/29/2017 0202



















-  Camp
-  Mobile Weather Unit
-  Trail Head
-  Helispot
-  Dip Site
-  Drop Point
-  Helibase
-  Staging Area
-  Water Source
-  Division Break
-  Forest Boundary
-  Uncontrolled Fire Edge
-  Completed Line
-  Completed Dozer Line
-  Completed Hand Line
-  Wildfire Daily Fire Perimeter







-  Camp
-  Mobile Weather Unit
-  Trail Head
-  Helispot
-  Dip Site
-  Drop Point
-  Helibase
-  Staging Area
-  Water Source
-  Division Break
-  Forest Boundary
-  Uncontrolled Fire Edge
-  Completed Line
-  Completed Dozer Line
-  Completed Hand Line
-  Wildfire Daily Fire Perimeter



1,000 0 1,000 2,000  
Feet  
1:24,000

















1	2	3
4	5	6
7	8	9
10	11	12
	13	14



**MILLI**  
**IAP MAP**  
**PAGE 6**  
**OR-DEF-000843**  
**8/30/2017**

GIS Acres 21,100  
8/29/2017 0202



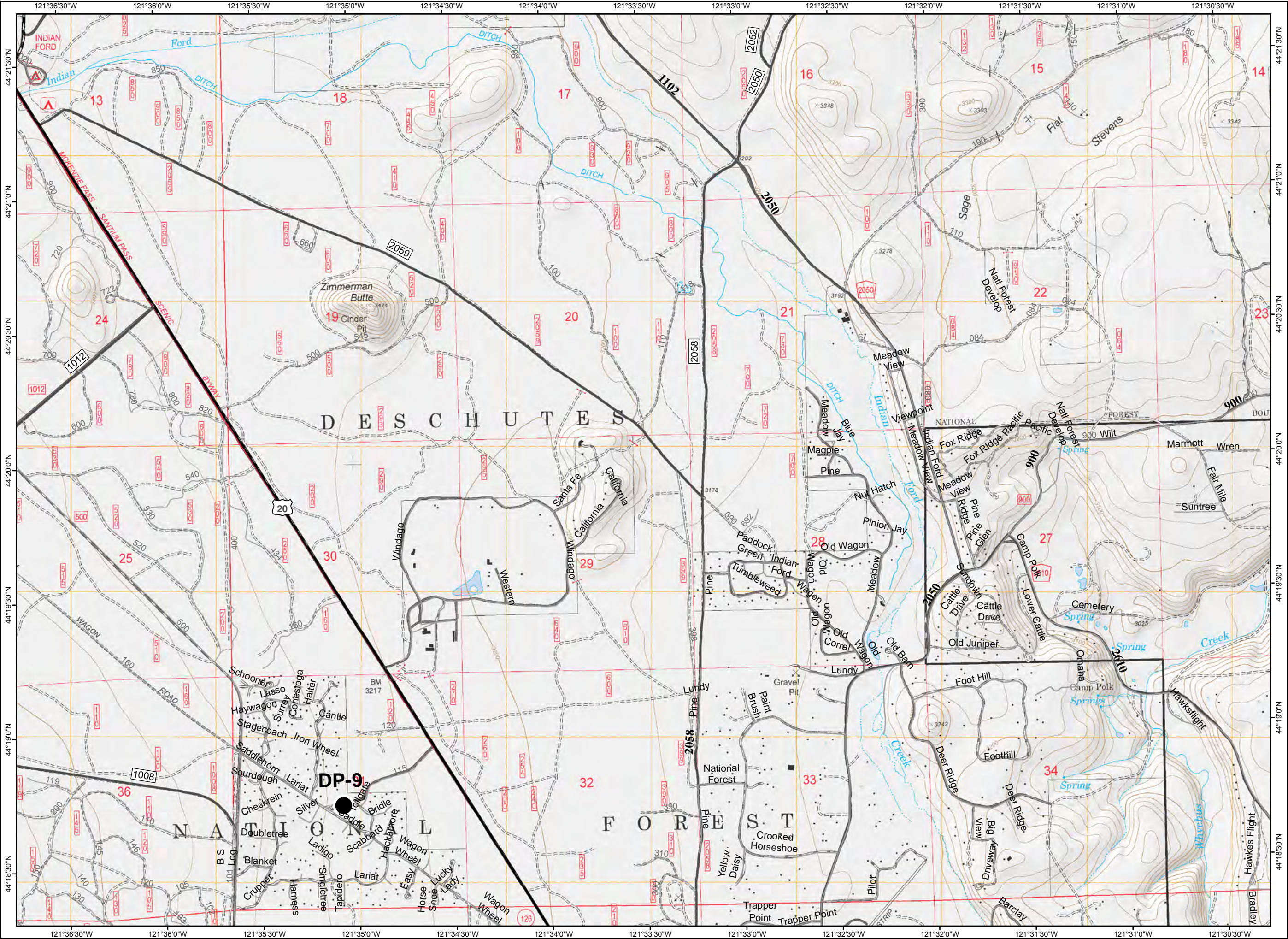
-  Camp
-  Mobile Weather Unit
-  Trail Head
-  Helispot
-  Dip Site
-  Drop Point
-  Helibase
-  Staging Area
-  Water Source
-  Division Break
-  Forest Boundary
-  Uncontrolled Fire Edge
-  Completed Line
-  Completed Dozer Line
-  Completed Hand Line
-  Wildfire Daily Fire Perimeter



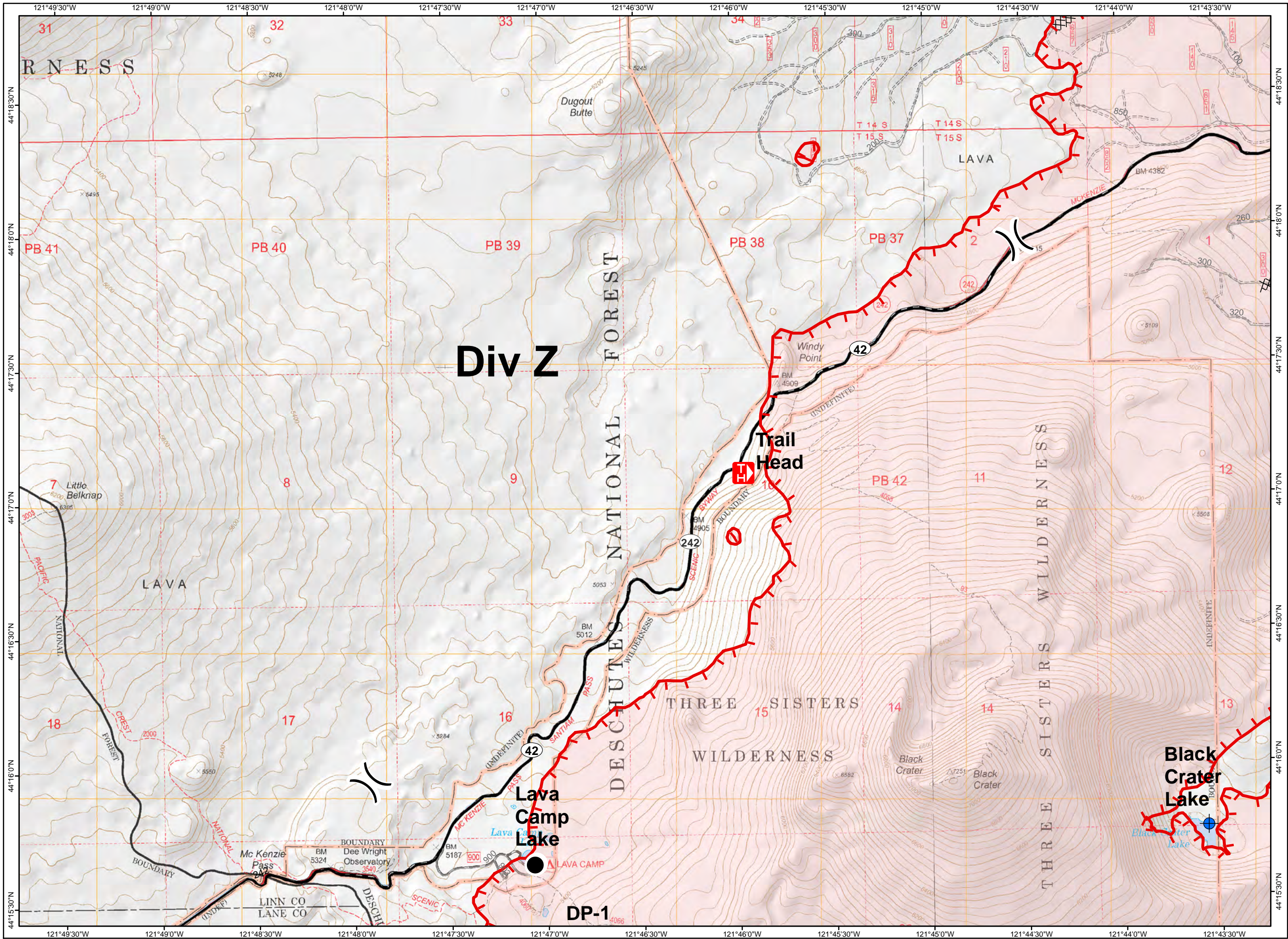
1,000 0 1,000 2,000  
Feet

1:24,000

1	2	3
4	5	6
7	8	9
10	11	12
	13	14























**MILLI**  
**IAP MAP**  
**PAGE 7**  
**OR-DEF-000843**  
**8/30/2017**

GIS Acres 21,100  
8/29/2017 0202



-  Camp
-  Mobile Weather Unit
-  Trail Head
-  Helispot
-  Dip Site
-  Drop Point
-  Helibase
-  Staging Area
-  Water Source
-  Division Break
-  Forest Boundary
-  Uncontrolled Fire Edge
-  Completed Line
-  Completed Dozer Line
-  Completed Hand Line
-  Wildfire Daily Fire Perimeter

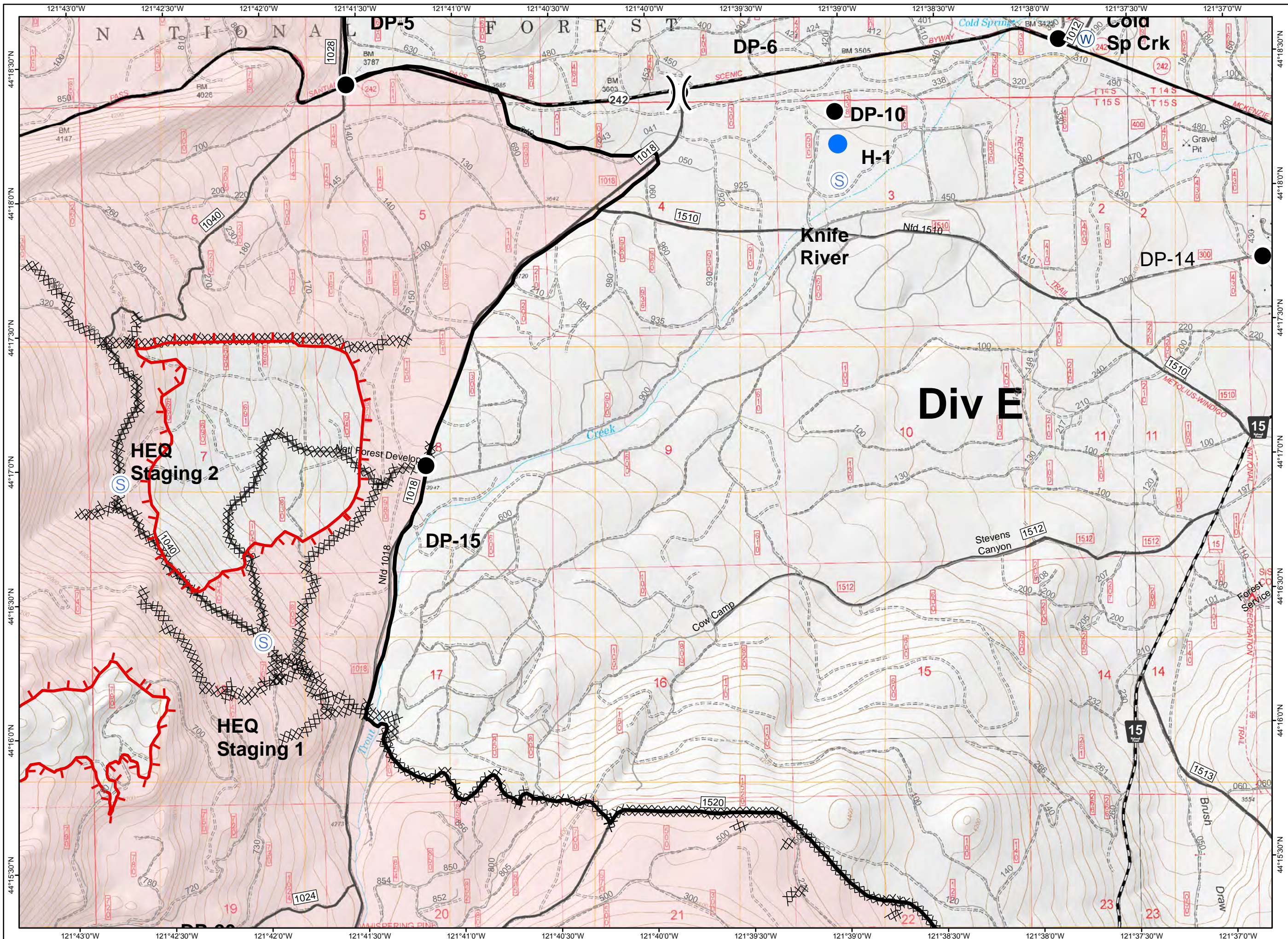



1,000 0 1,000 2,000  
Feet

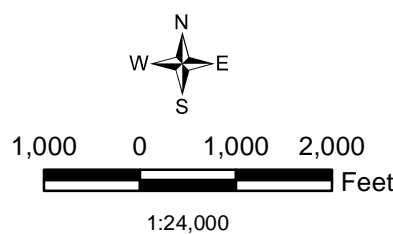
1:24,000

1	2	3
4	5	6
7	8	9
10	11	12
	13	14





-  Camp
-  Mobile Weather Unit
-  Trail Head
-  Helispot
-  Dip Site
-  Drop Point
-  Helibase
-  Staging Area
-  Water Source
-  Division Break
-  Forest Boundary
-  Uncontrolled Fire Edge
-  Completed Line
-  Completed Dozer Line
-  Completed Hand Line
-  Wildfire Daily Fire Perimeter



















1	2	3
4	5	6
7	15	9
10	11	12
	13	14



**MILLI**  
**IAP MAP**  
**PAGE 9**  
**OR-DEF-000843**  
**8/30/2017**

GIS Acres 21,100  
8/29/2017 0202

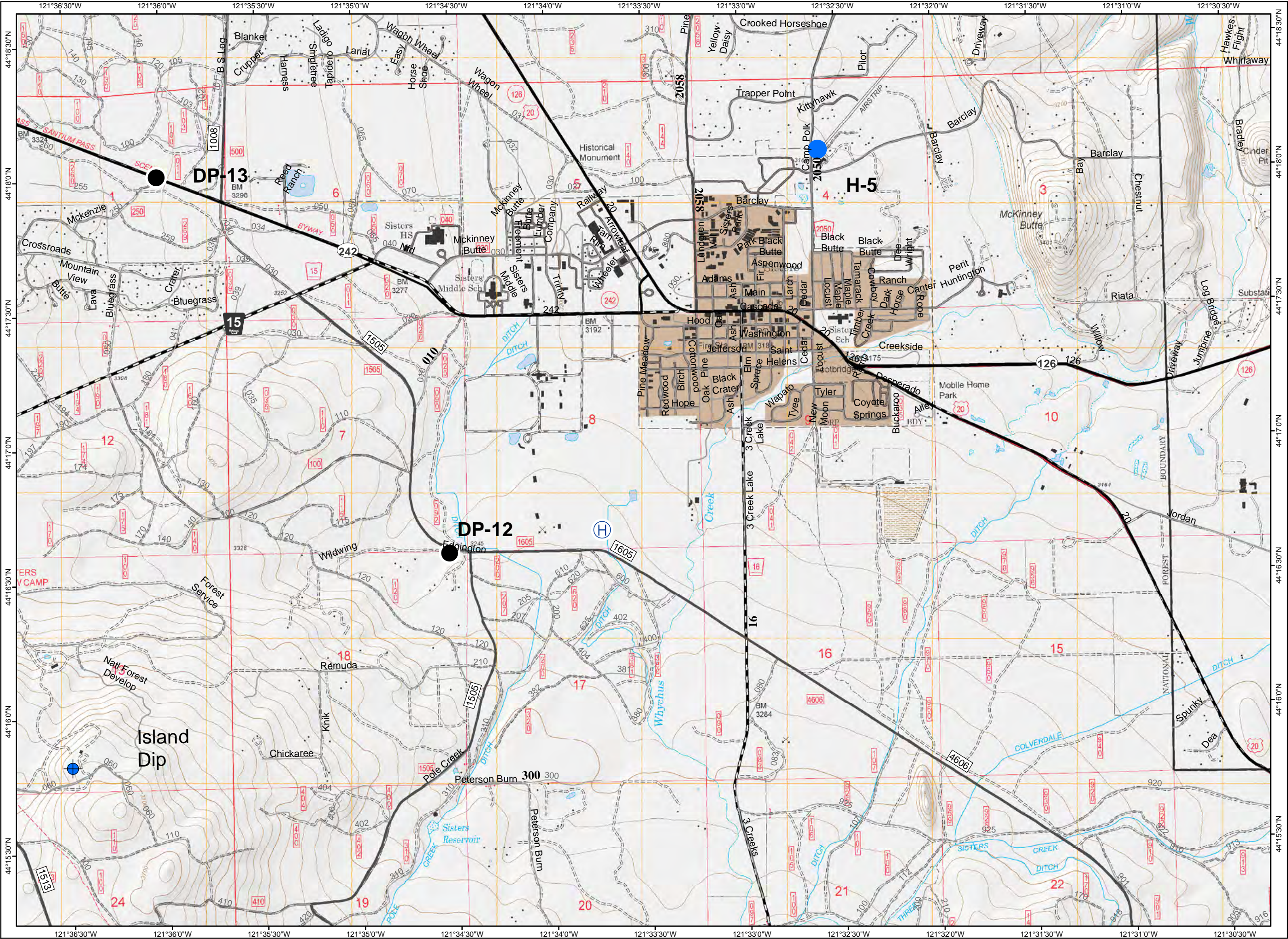


-  Camp
-  Mobile Weather Unit
-  Trail Head
-  Helispot
-  Dip Site
-  Drop Point
-  Helibase
-  Staging Area
-  Water Source
-  Division Break
-  Forest Boundary
-  Uncontrolled Fire Edge
-  Completed Line
-  Completed Dozer Line
-  Completed Hand Line
-  Wildfire Daily Fire Perimeter

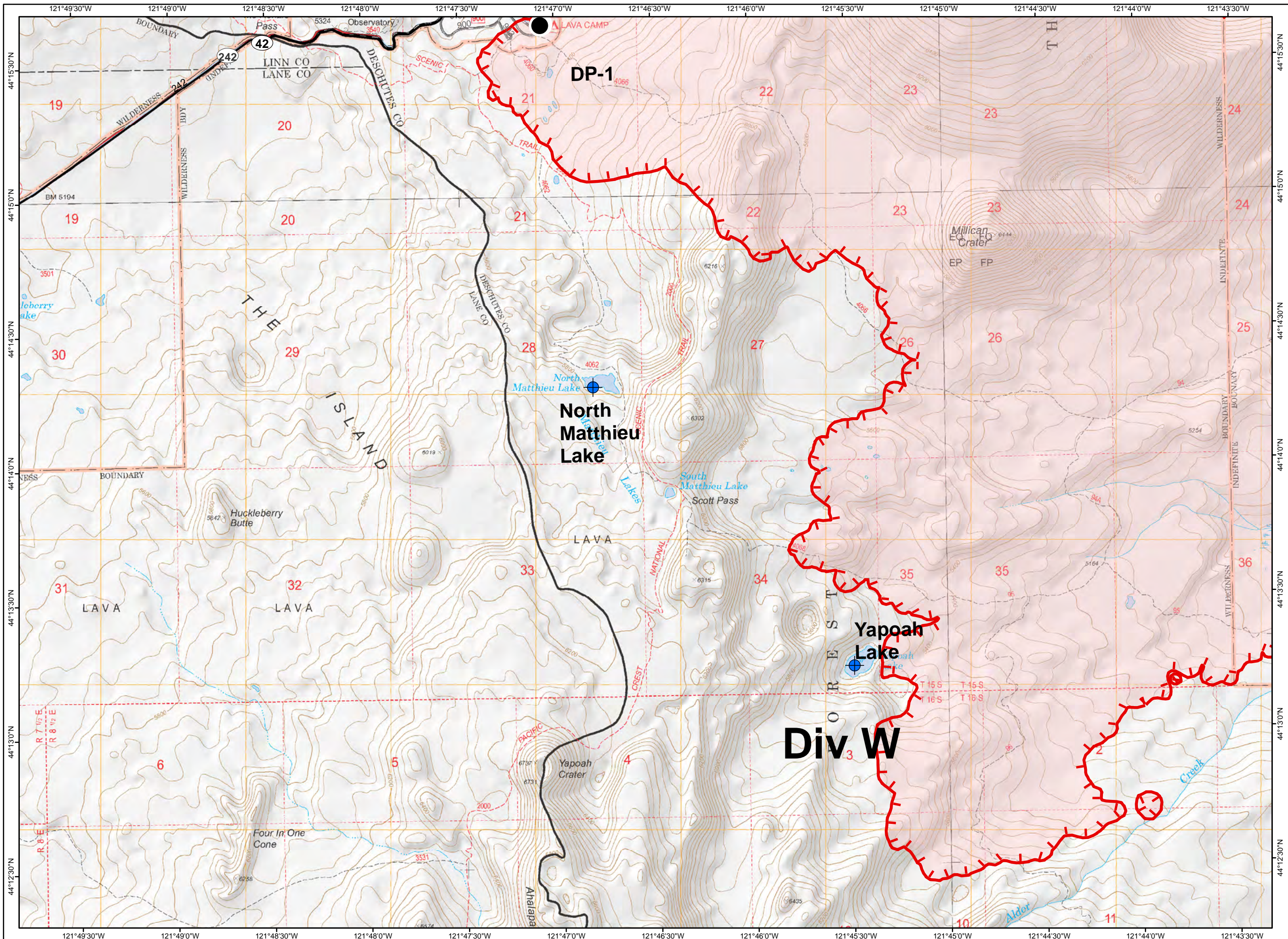



1,000 0 1,000 2,000 Feet  
1:24,000

1	2	3
4	5	6
7	15	8
10	11	12
	13	14







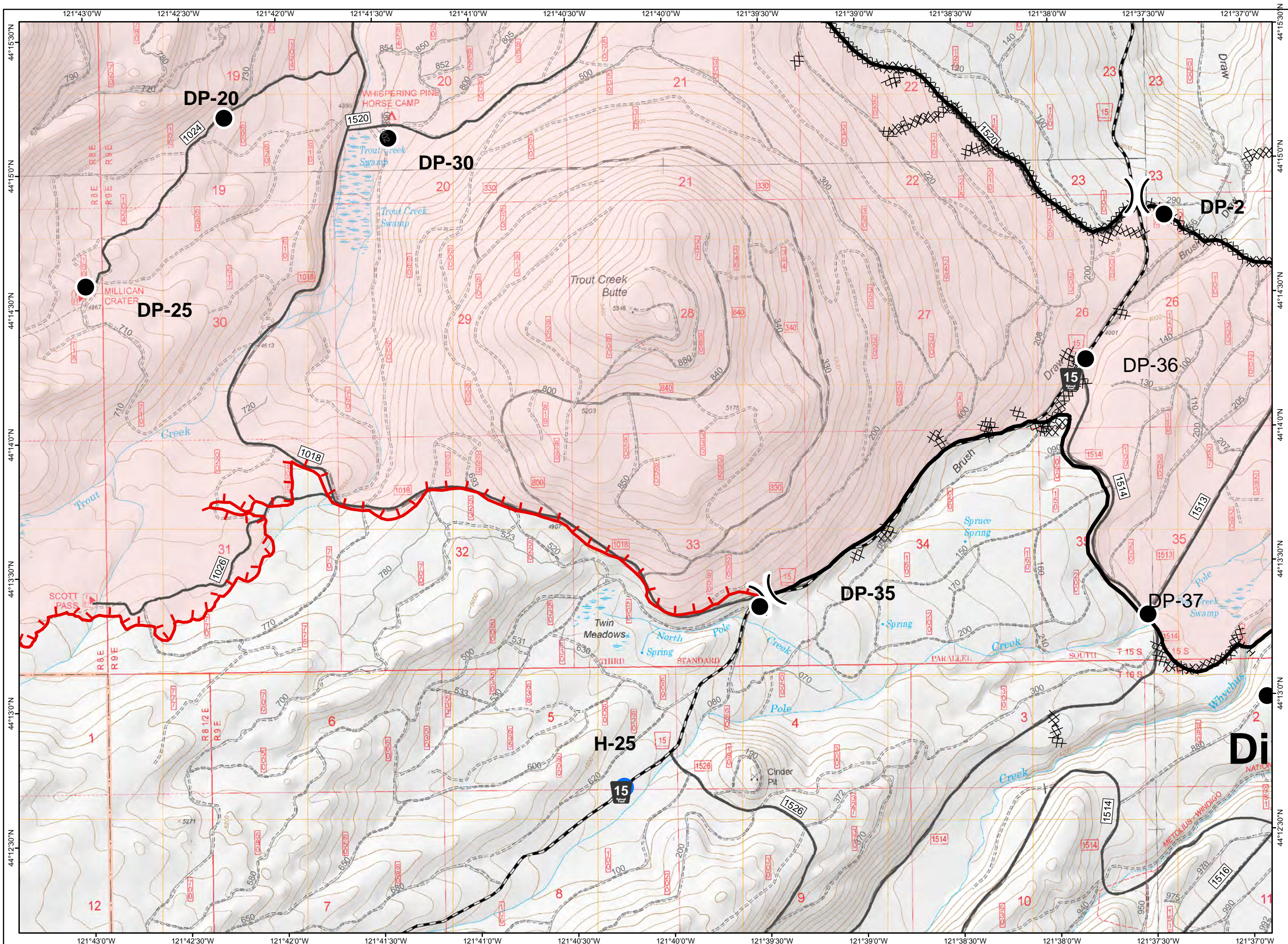
-  Camp
-  Mobile Weather Unit
-  Trail Head
-  Helispot
-  Dip Site
-  Drop Point
-  Helibase
-  Staging Area
-  Water Source
-  Division Break
-  Forest Boundary
-  Uncontrolled Fire Edge
-  Completed Line
-  Completed Dozer Line
-  Completed Hand Line
-  Wildfire Daily Fire Perimeter



















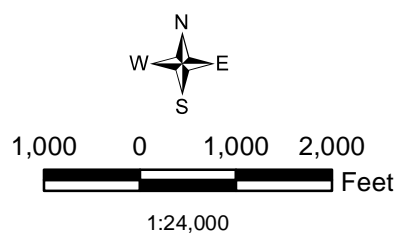
1,000 0 1,000 2,000  
Feet  
1:24,000

1	2	3
4	5	6
7	8	9
10	11	12
	13	14



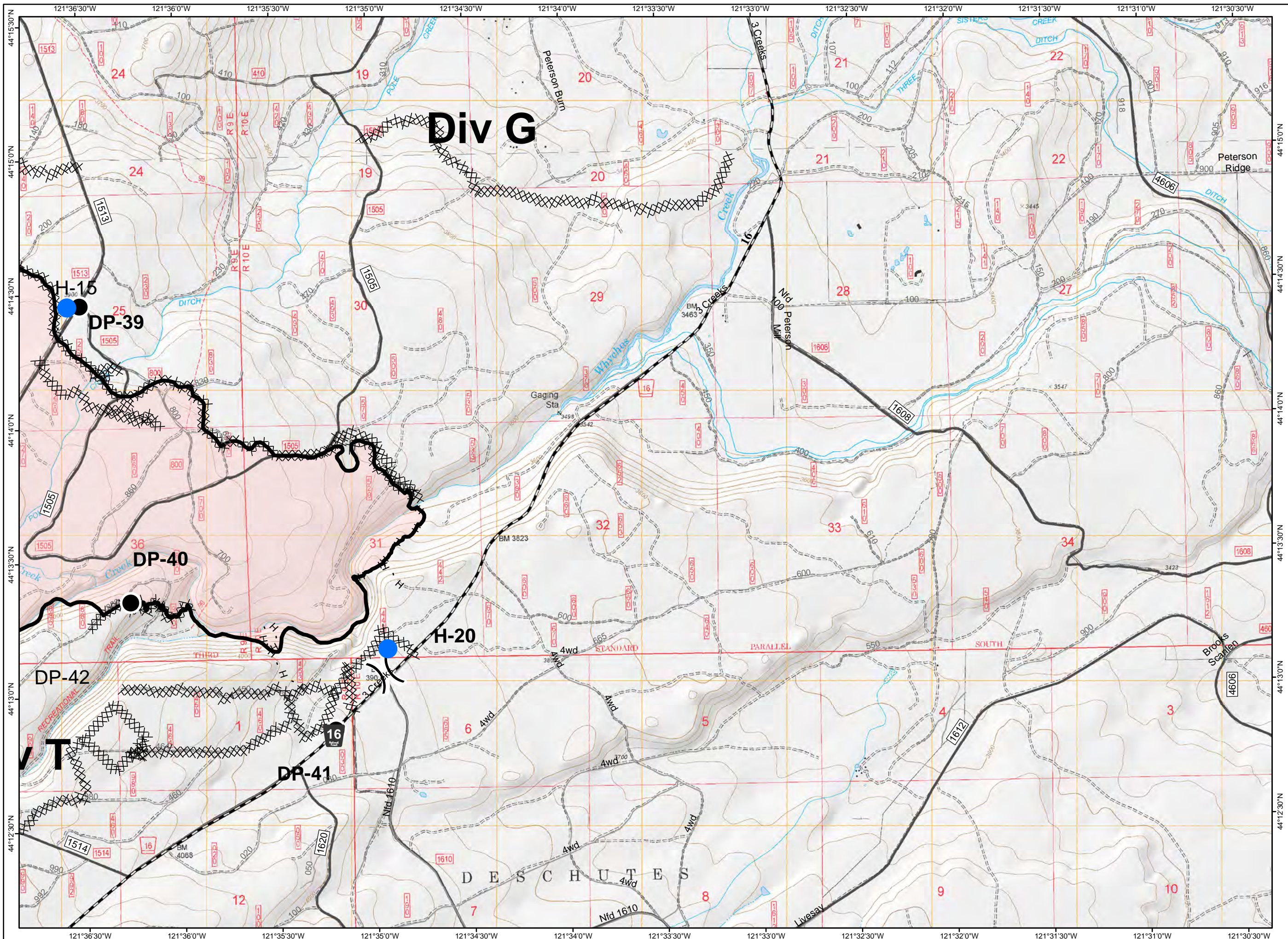


















-  Camp
-  Mobile Weather Unit
-  Trail Head
-  Helispot
-  Dip Site
-  Drop Point
-  Helibase
-  Staging Area
-  Water Source
-  Division Break
-  Forest Boundary
-  Uncontrolled Fire Edge
-  Completed Line
-  Completed Dozer Line
-  Completed Hand Line
-  Wildfire Daily Fire Perimeter




1	2	3
4	5	6
7	15	9
10	11	12
	13	14



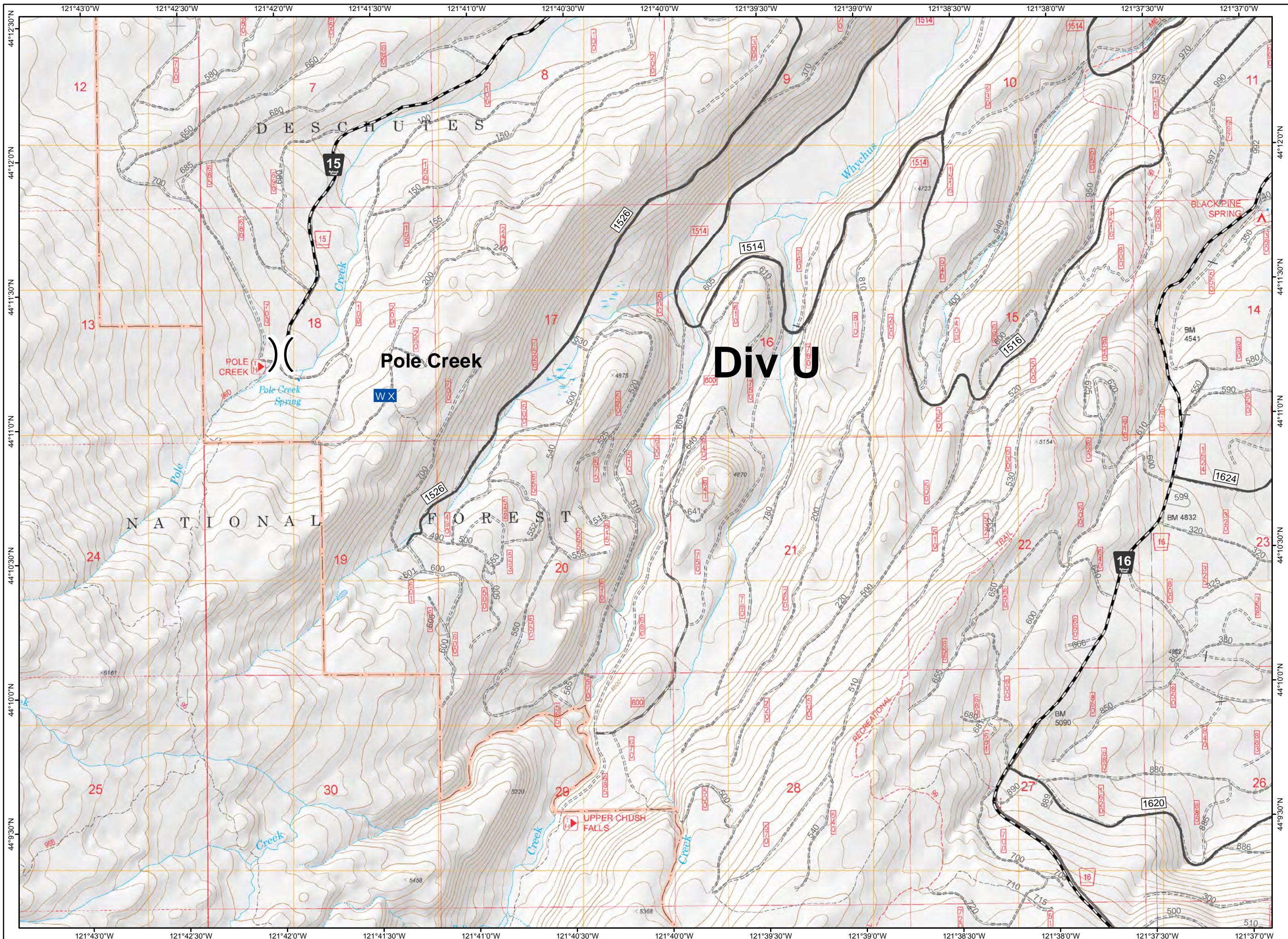



-  Camp
-  Mobile Weather Unit
-  Trail Head
-  Helispot
-  Dip Site
-  Drop Point
-  Helibase
-  Staging Area
-  Water Source
-  Division Break
-  Forest Boundary
-  Uncontrolled Fire Edge
-  Completed Line
-  Completed Dozer Line
-  Completed Hand Line
-  Wildfire Daily Fire Perimeter

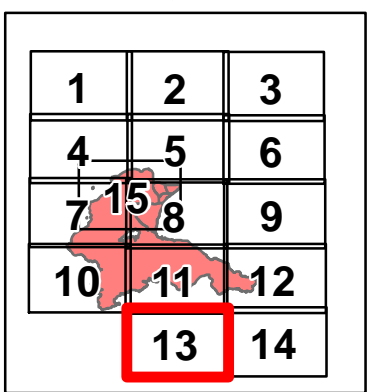



1	2	3
4	5	6
7	15	8
10	11	12
	13	14





-  Camp
-  Mobile Weather Unit
-  Trail Head
-  Helispot
-  Dip Site
-  Drop Point
-  Helibase
-  Staging Area
-  Water Source
-  Division Break
-  Forest Boundary
-  Uncontrolled Fire Edge
-  Completed Line
-  Completed Dozer Line
-  Completed Hand Line
-  Wildfire Daily Fire Perimeter





















**MILLI**  
**IAP MAP**  
**PAGE 14**  
**OR-DEF-000843**  
**8/30/2017**

GIS Acres 21,100  
8/29/2017 0202

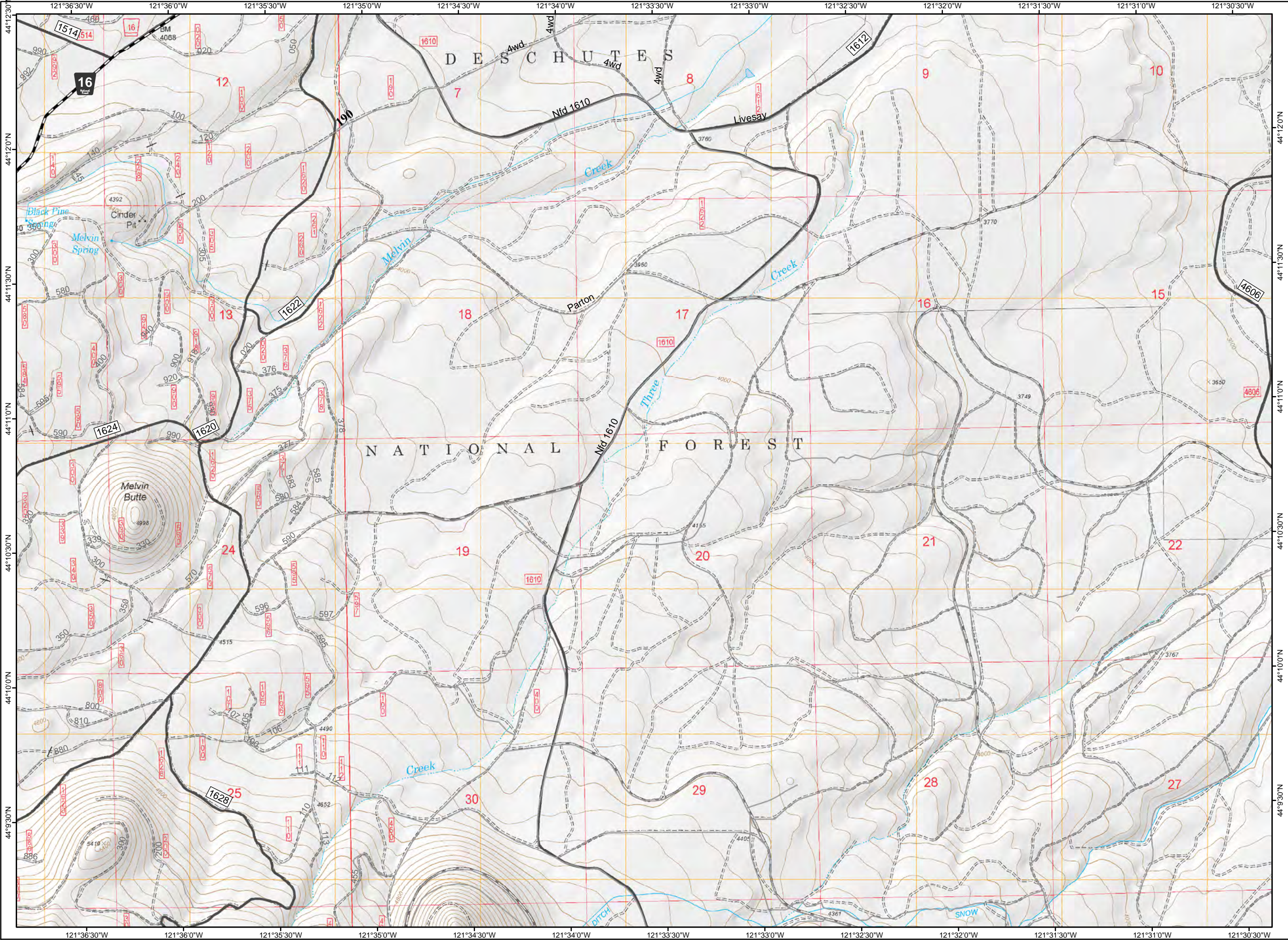


-  Camp
-  Mobile Weather Unit
-  Trail Head
-  Helispot
-  Dip Site
-  Drop Point
-  Helibase
-  Staging Area
-  Water Source
-  Division Break
-  Forest Boundary
-  Uncontrolled Fire Edge
-  Completed Line
-  Completed Dozer Line
-  Completed Hand Line
-  Wildfire Daily Fire Perimeter

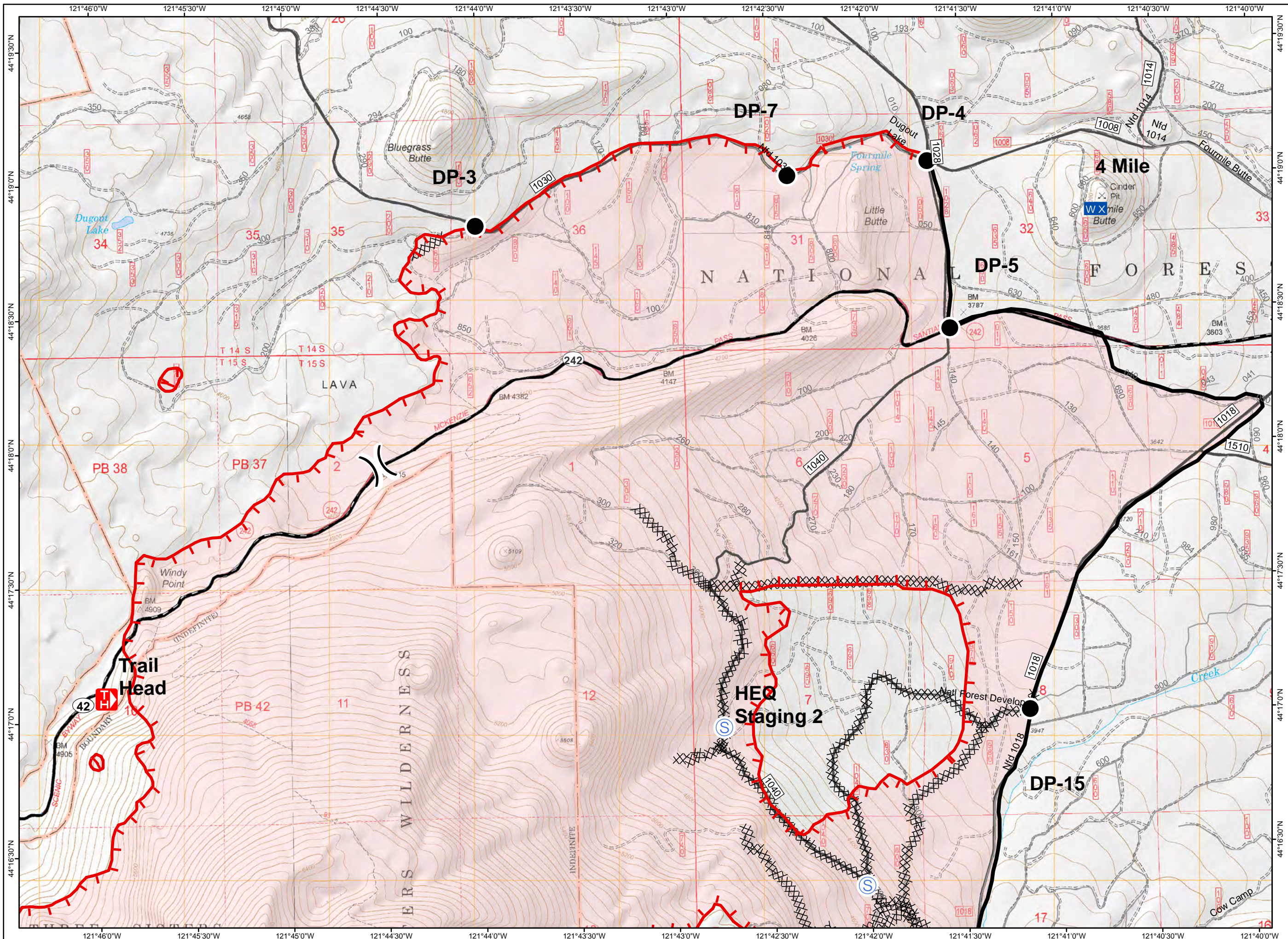


















1,000 0 1,000 2,000  
Feet  
1:24,000

1	2	3
4	5	6
7	15	8
10	11	12
	13	14







-  Camp
-  Mobile Weather Unit
-  Trail Head
-  Helispot
-  Dip Site
-  Drop Point
-  Helibase
-  Staging Area
-  Water Source
-  Division Break
-  Forest Boundary
-  Uncontrolled Fire Edge
-  Completed Line
-  Completed Dozer Line
-  Completed Hand Line
-  Wildfire Daily Fire Perimeter

