



















**MILLI**  
**IAP INDEX MAP**  
**OR-DEF-000843**  
**8/30/2017**  
GIS Acres 21,100  
8/29/2017 0202



-  Camp
-  Mobile Weather Unit
-  Unknown
-  Helispot
-  Dip Site
-  Drop Point
-  Helibase
-  Staging Area
-  Water Source
-  Other
-  Division Break
-  Forest Boundary
-  Uncontrolled Fire Edge
-  Completed Line
-  Completed Dozer Line
-  Completed Hand Line
-  Unknown
-  Wildfire Daily Fire Perimeter

