



SOUTHWEST AREA TYPE 1

INCIDENT MANAGEMENT TEAM 2

JOHN PIERSON - INCIDENT COMMANDER

MILLI

DIV G

OPERATIONS MAP

OR-DEF-000843

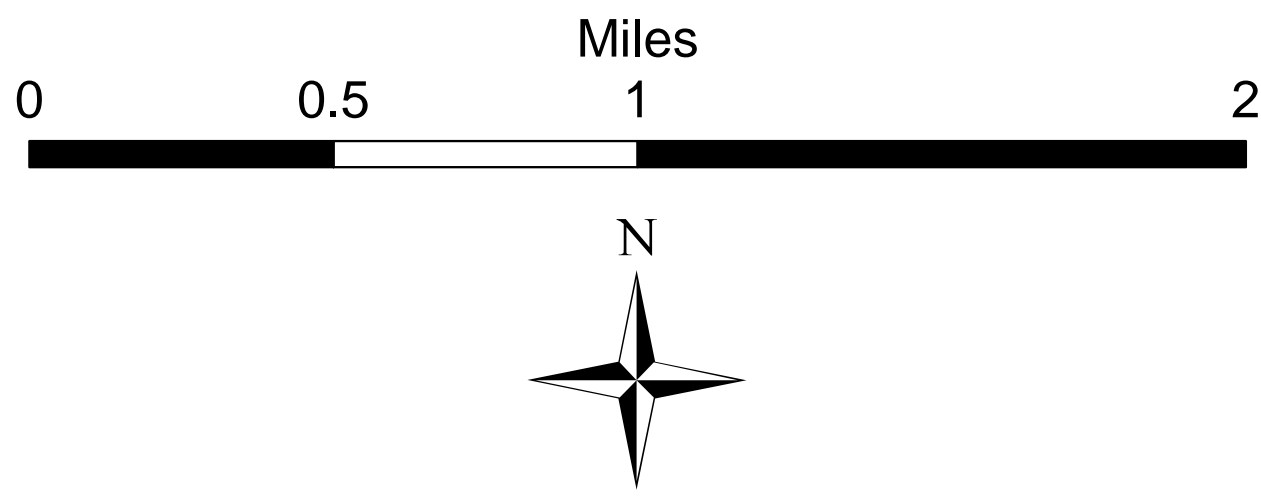
DAY SHIFT


8/29/2017


GIS ACRES 18,067


8/27/2017 2122








- 


Camp
- 


Dip Site
- 


Drop Point
- 


Helispot
- 


Pump
- 

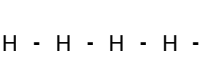
Staging Area
- 


Water Source
- 


Division Break
- 


Uncontrolled Fire Edge
- 


Completed Line
- 


Completed Dozer Line
- 


Completed Hand Line
- 

fire\_history\_1960+
- 

Wilderness
- 

Forest Service
- 

BLM
- 

State
- 

Private

