



SOUTHWEST AREA TYPE 1

INCIDENT MANAGEMENT TEAM 2

JOHN PIERSON - INCIDENT COMMANDER

MILLI

DIV A/Z

OPERATIONS MAP

OR-DEF-000843

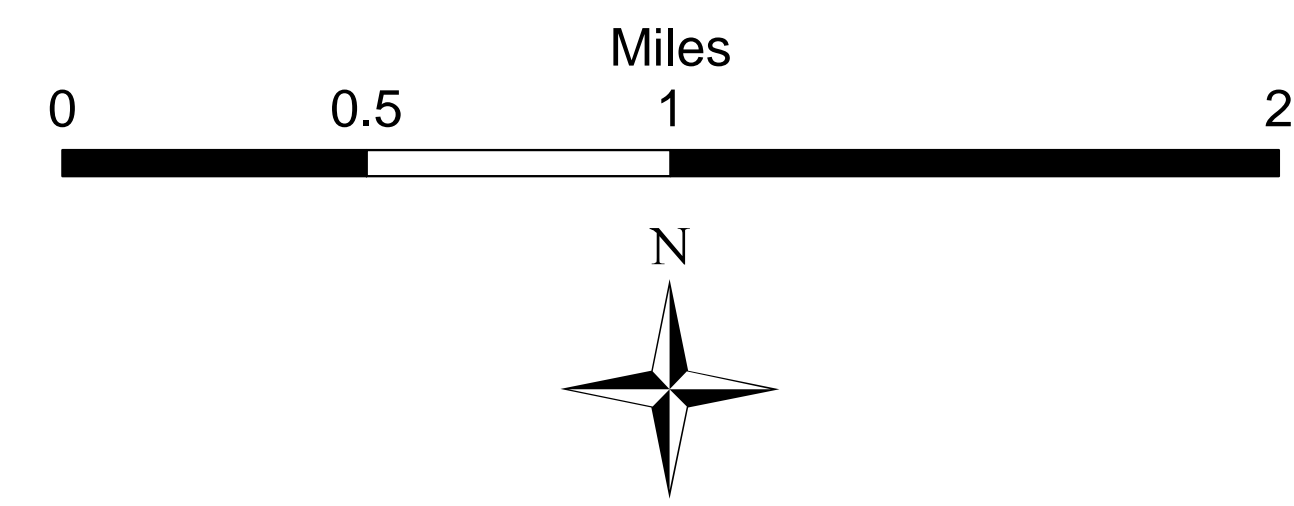
DAY SHIFT


8/29/2017


GIS ACRES 18,067


8/27/2017 2122








 Dip Site


 Drop Point


 Helispot


 Hot Spot


 Mobile Weather Unit


 Spot Fire


 Staging Area


 Water Source


 Trailhead


 Division Break


 Uncontrolled Fire Edge


 Completed Line

 Completed Dozer Line

 fire_history_1960+

 Wilderness

 Forest Service

 Private

