

















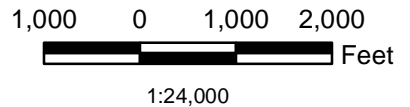


**MILLI**  
**IAP MAP**  
**PAGE 1**  
**OR-DEF-000843**  
**DAY SHIFT**  
**8/29/2017**  
GIS Acres 18,067  
8/27/2017 2122

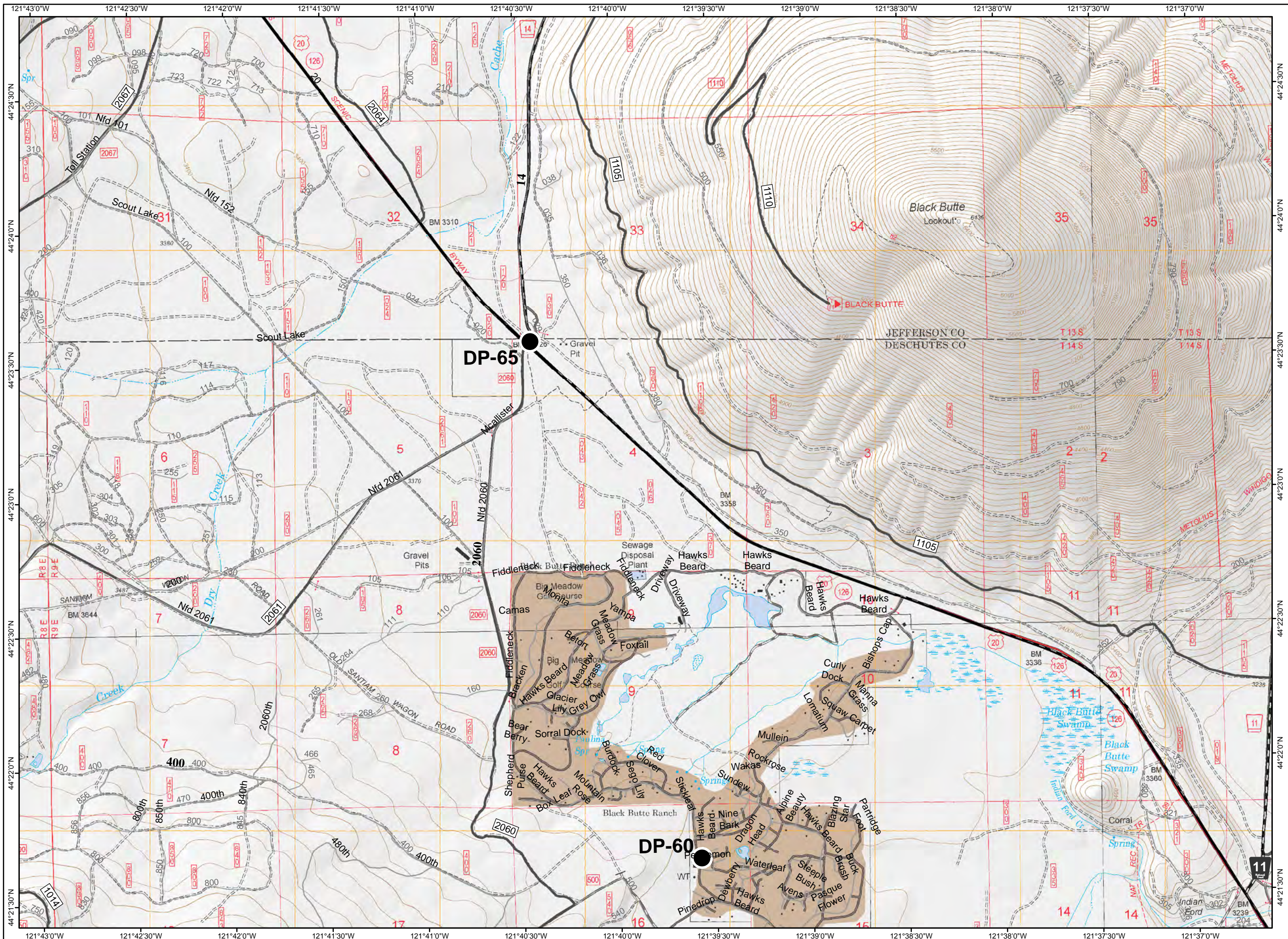




















-  Camp
-  Mobile Weather Unit
-  Unknown
-  Helispot
-  Dip Site
-  Drop Point
-  Helibase
-  Staging Area
-  Water Source
-  Other
-  Division Break
-  Forest Boundary
-  Uncontrolled Fire Edge
-  Completed Line
-  Completed Dozer Line
-  Completed Hand Line
-  Proposed Burnout
-  Wildfire Daily Fire Perimeter



1	2	3
4	5	6
7	15	8
10	11	12
	13	14





-  Camp
-  Mobile Weather Unit
-  Unknown
-  Helispot
-  Dip Site
-  Drop Point
-  Helibase
-  Staging Area
-  Water Source
-  Other
-  Division Break
-  Forest Boundary
-  Uncontrolled Fire Edge
-  Completed Line
-  Completed Dozer Line
-  Completed Hand Line
-  Proposed Burnout
-  Wildfire Daily Fire Perimeter

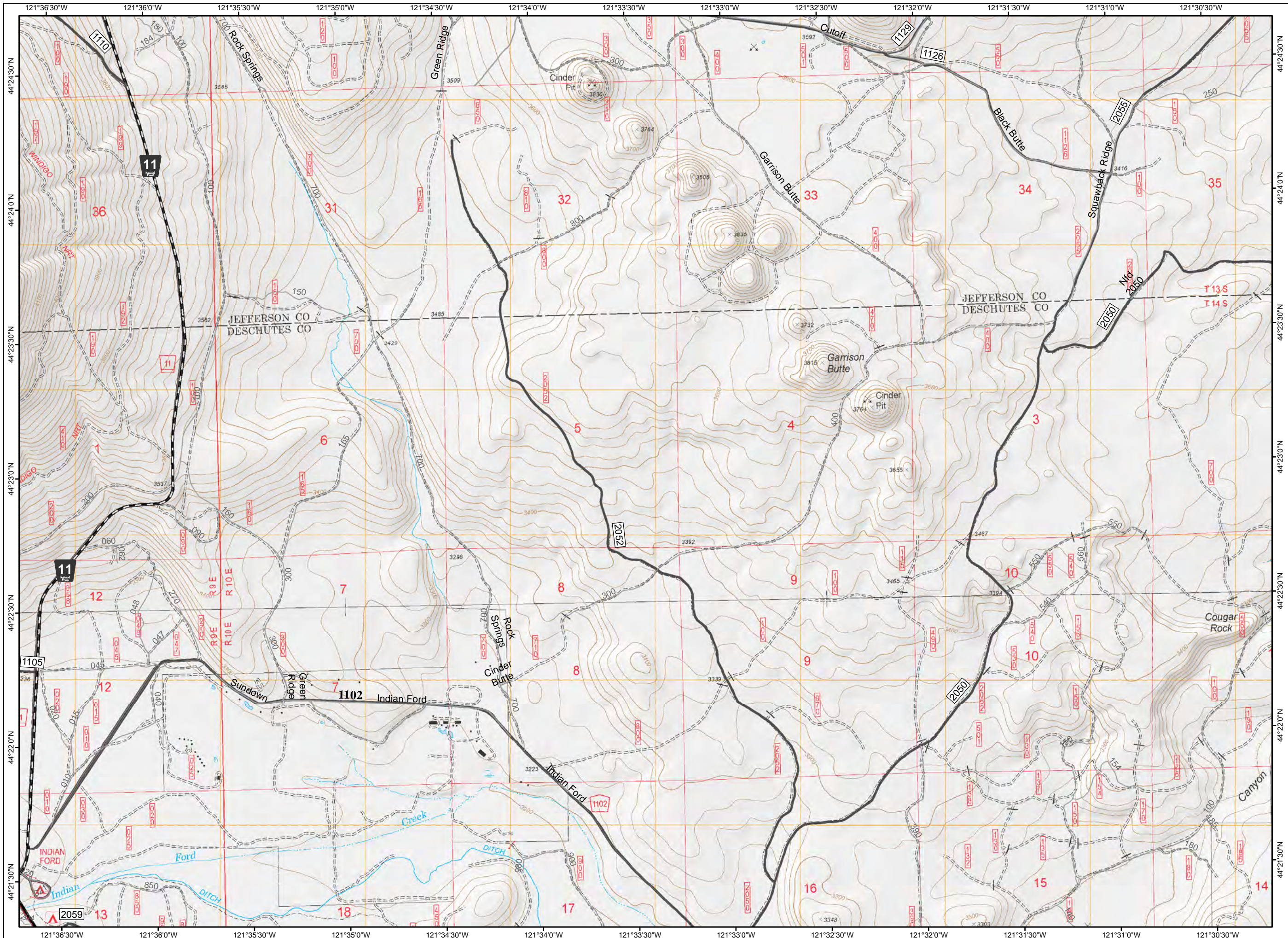


1,000 0 1,000 2,000  
Feet

1:24,000

1	2	3
4	5	6
7	15	8
10	11	12
	13	14























**MILLI**  
**IAP MAP**  
**PAGE 3**  
**OR-DEF-000843**  
**DAY SHIFT**  
**8/29/2017**

GIS Acres 18,067  
8/27/2017 2122



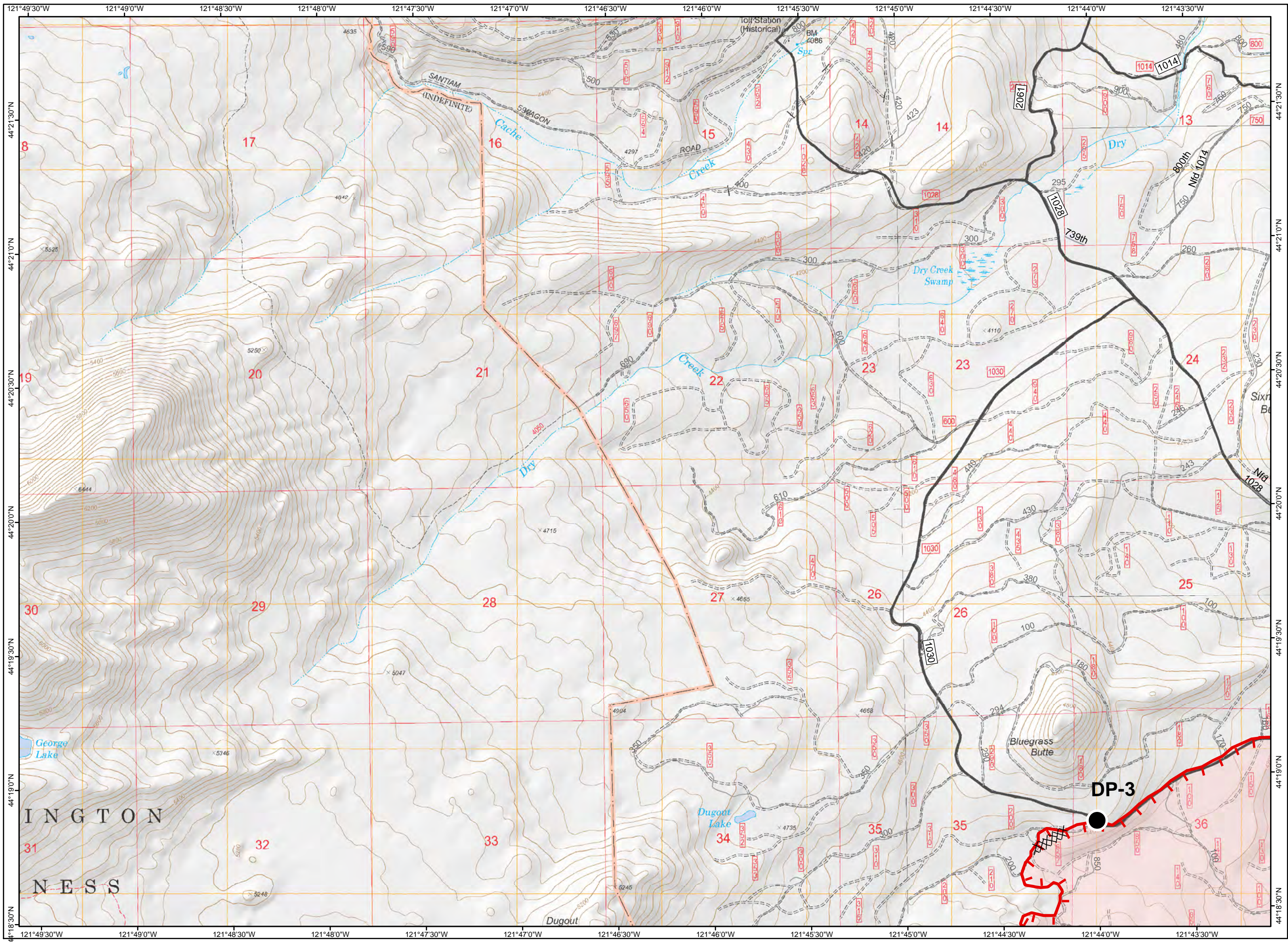
-  Camp
-  Mobile Weather Unit
-  Unknown
-  Helispot
-  Dip Site
-  Drop Point
-  Helibase
-  Staging Area
-  Water Source
-  Other
-  Division Break
-  Forest Boundary
-  Uncontrolled Fire Edge
-  Completed Line
-  Completed Dozer Line
-  Completed Hand Line
-  Proposed Burnout
-  Wildfire Daily Fire Perimeter



1,000 0 1,000 2,000  
Feet  
1:24,000

1	2	3
4	5	6
7	15	8
10	11	12
	13	14





















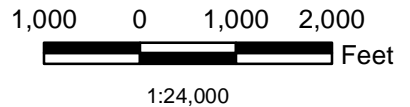


**MILLIE**  
**IAP MAP**  
**PAGE 4**  
**OR-DEF-000843**  
**DAY SHIFT**  
**8/29/2017**

GIS Acres 18,067  
8/27/2017 2122

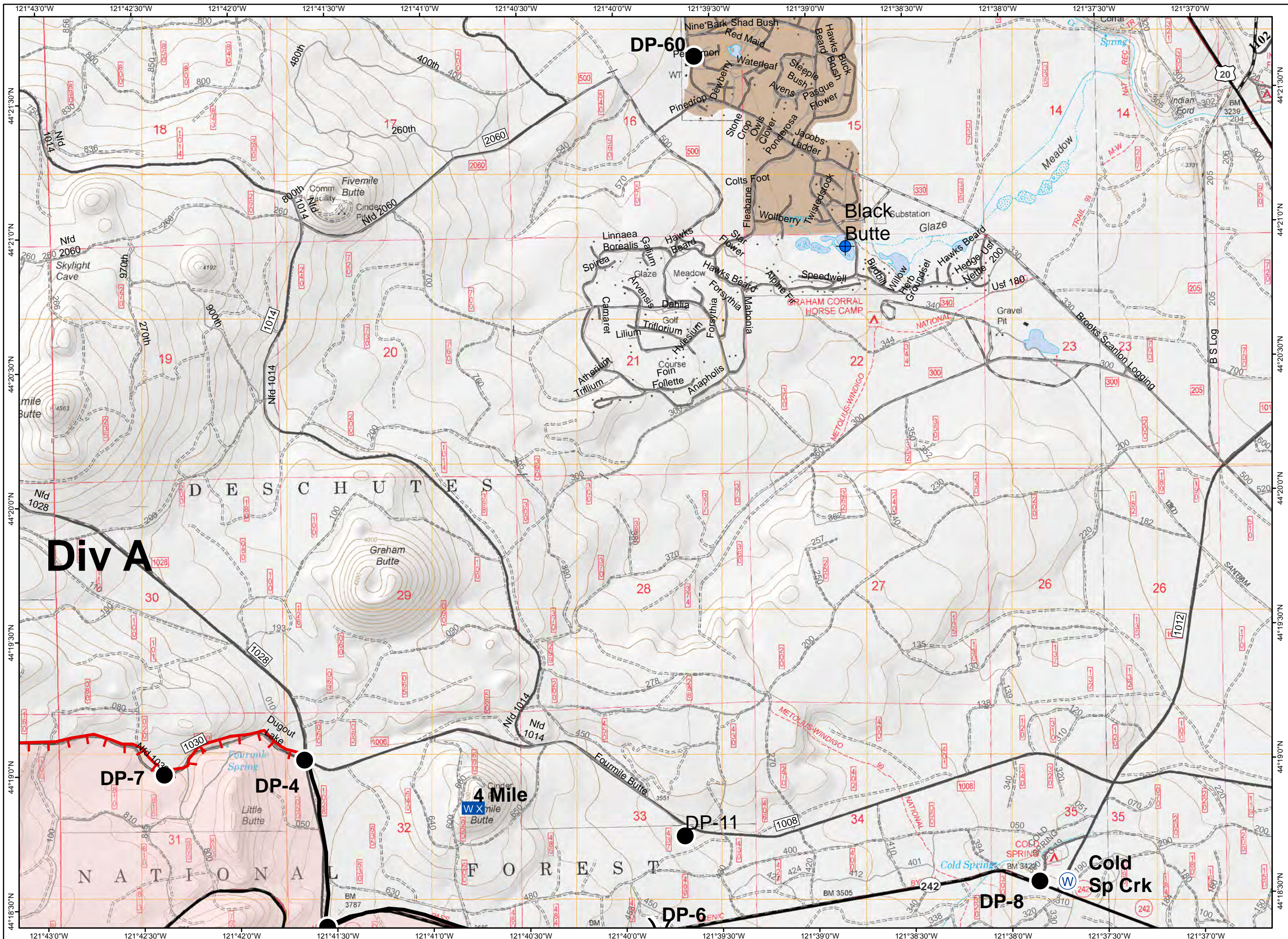




















-  Camp
-  Mobile Weather Unit
-  Unknown
-  Helispot
-  Dip Site
-  Drop Point
-  Helibase
-  Staging Area
-  Water Source
-  Other
-  Division Break
-  Forest Boundary
-  Uncontrolled Fire Edge
-  Completed Line
-  Completed Dozer Line
-  Completed Hand Line
-  Proposed Burnout
-  Wildfire Daily Fire Perimeter



1	2	3
4	5	6
7	15	8
10	11	12
	13	14





-  Camp
-  Mobile Weather Unit
-  Unknown
-  Helispot
-  Dip Site
-  Drop Point
-  Helibase
-  Staging Area
-  Water Source
-  Other
-  Division Break
-  Forest Boundary
-  Uncontrolled Fire Edge
-  Completed Line
-  Completed Dozer Line
-  Completed Hand Line
-  Proposed Burnout
-  Wildfire Daily Fire Perimeter

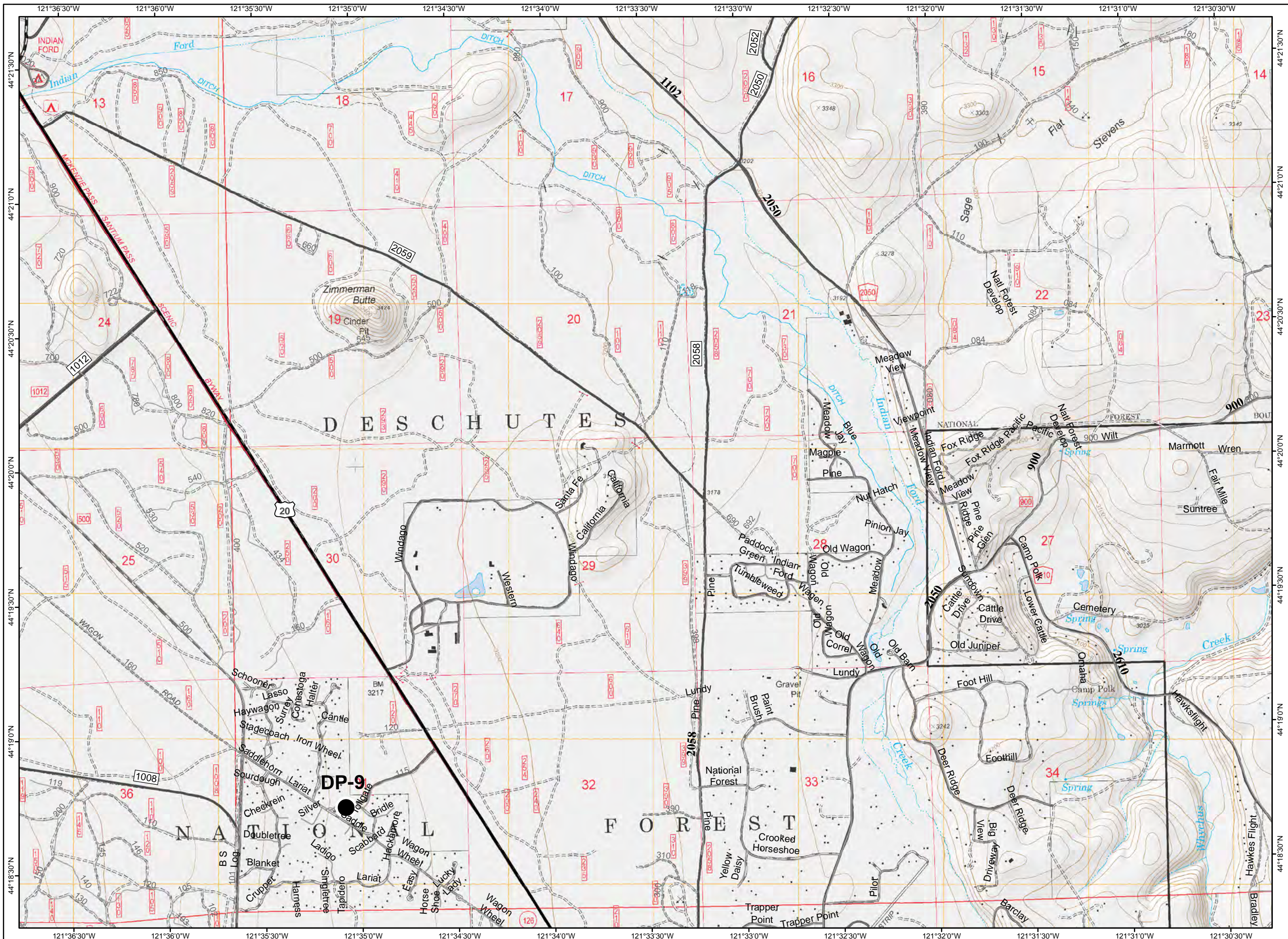


1,000 0 1,000 2,000  
Feet

1:24,000

1	2	3
4	5	6
7	8	9
10	11	12
	13	14





















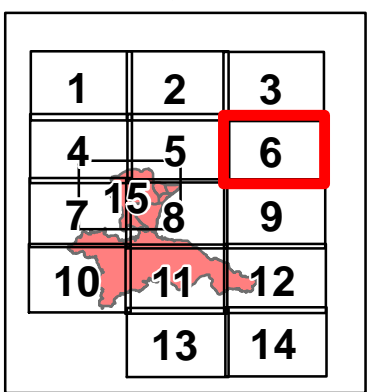
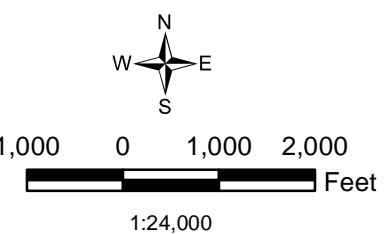


**MILLI**  
**IAP MAP**  
**PAGE 6**  
**OR-DEF-000843**  
**DAY SHIFT**  
**8/29/2017**

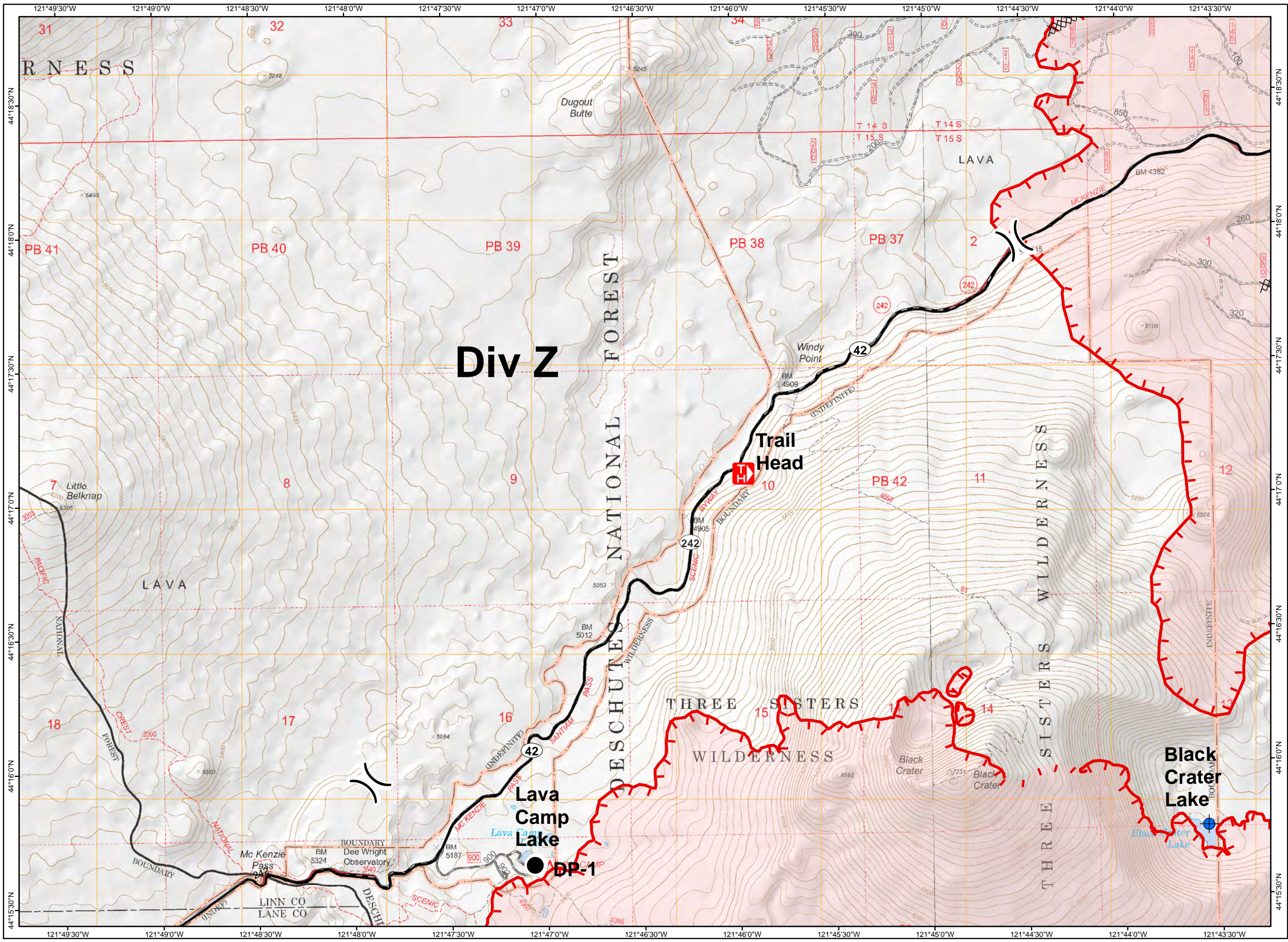
GIS Acres 18,067  
8/27/2017 2122



-  Camp
-  Mobile Weather Unit
-  Unknown
-  Helispot
-  Dip Site
-  Drop Point
-  Helibase
-  Staging Area
-  Water Source
-  Other
-  Division Break
-  Forest Boundary
-  Uncontrolled Fire Edge
-  Completed Line
-  Completed Dozer Line
-  Completed Hand Line
-  Proposed Burnout
-  Wildfire Daily Fire Perimeter

























**MILLI**  
**IAP MAP**  
**PAGE 7**  
**OR-DEF-000843**  
**DAY SHIFT**  
**8/29/2017**

GIS Acres 18,067  
8/27/2017 2122



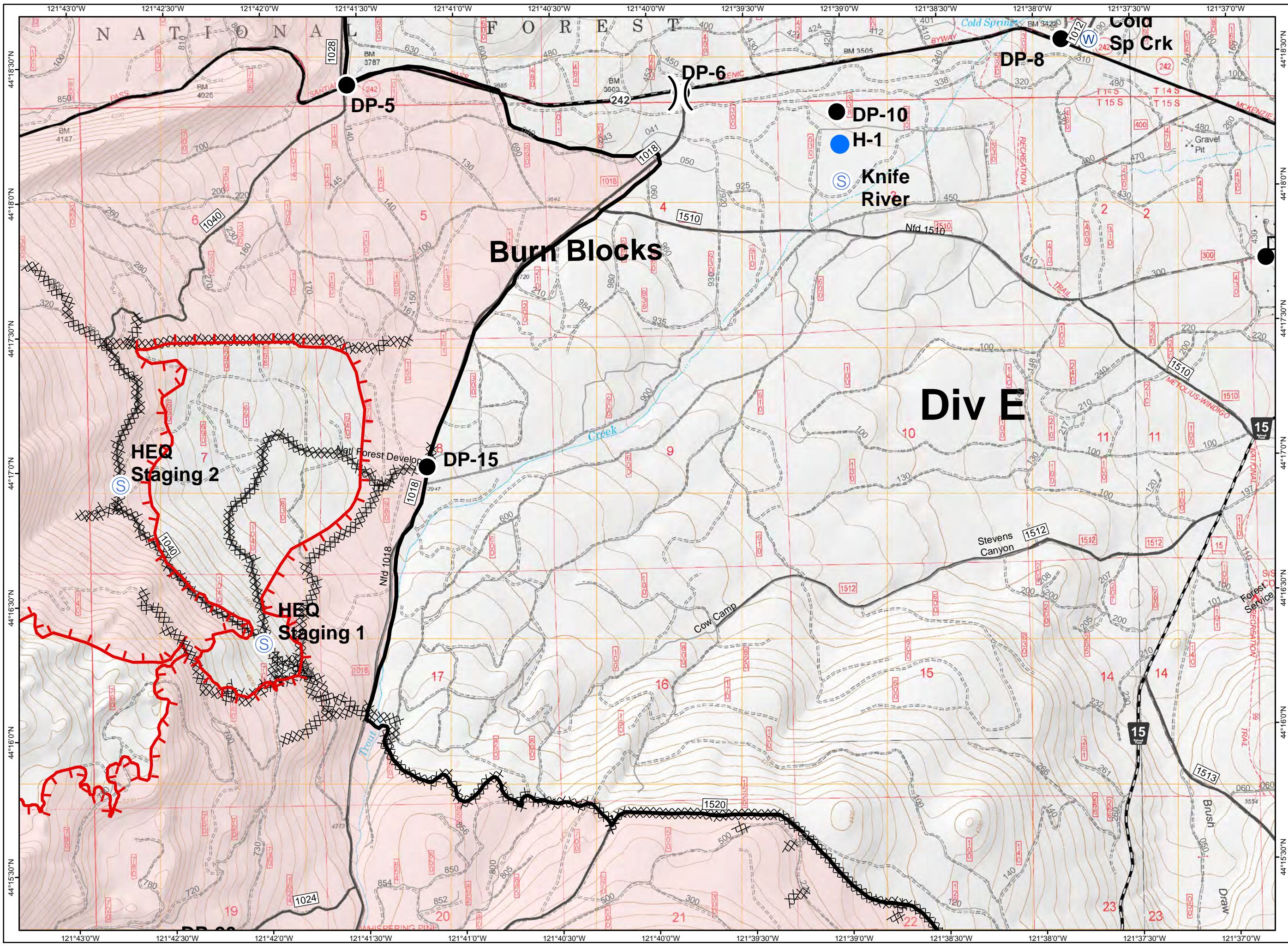
-  Camp
-  Mobile Weather Unit
-  Unknown
-  Helispot
-  Dip Site
-  Drop Point
-  Helibase
-  Staging Area
-  Water Source
-  Other
-  Division Break
-  Forest Boundary
-  Uncontrolled Fire Edge
-  Completed Line
-  Completed Dozer Line
-  Completed Hand Line
-  Proposed Burnout
-  Wildfire Daily Fire Perimeter




1,000 0 1,000 2,000  
Feet  
1:24,000

1	2	3
4	5	6
7	8	9
10	11	12
	13	14








**SOUTHWEST AREA TYPE 1**  
**INCIDENT MANAGEMENT TEAM 2**  
JOHN PETERSON - INCIDENT COMMANDER

**MILLI**  
**IAP MAP**  
**PAGE 8**  
**OR-DEF-000843**  
**DAY SHIFT**  
**8/29/2017**  
GIS Acres 18,067  
8/27/2017 2122



Ⓒ Camp  
Wx Mobile Weather Unit  
Unknown  
● Helispot  
⦿ Dip Site  
● Drop Point  
Ⓗ Helibase  
Ⓔ Staging Area  
⒲ Water Source  
⊕ Other  
) ( Division Break  
▭ Forest Boundary  
▬ Uncontrolled Fire Edge  
▬ Completed Line  
▬ Completed Dozer Line  
H - Completed Hand Line  
▬ Proposed Burnout  
▭ Wildfire Daily Fire Perimeter

N  
W E  
S

1,000 0 1,000 2,000 Feet  
1:24,000



















1	2	3
4	5	6
7	15	9
10	11	12
	13	14



**MILLI**  
**IAP MAP**  
**PAGE 9**  
**OR-DEF-000843**  
**DAY SHIFT**  
**8/29/2017**

GIS Acres 18,067  
8/27/2017 2122

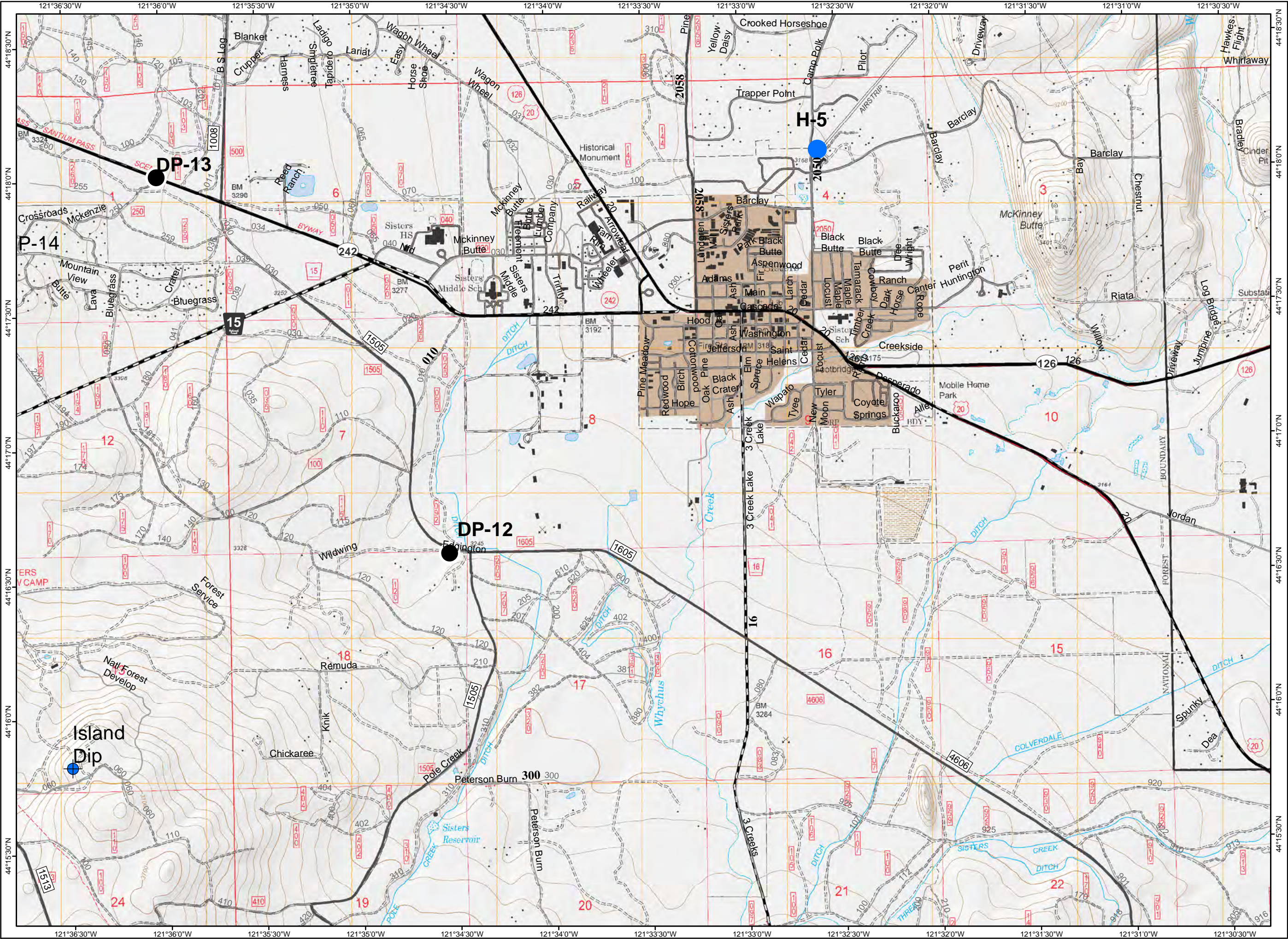


-  Camp
-  Mobile Weather Unit
-  Unknown
-  Helispot
-  Dip Site
-  Drop Point
-  Helibase
-  Staging Area
-  Water Source
-  Other
-  Division Break
-  Forest Boundary
-  Uncontrolled Fire Edge
-  Completed Line
-  Completed Dozer Line
-  Completed Hand Line
-  Proposed Burnout
-  Wildfire Daily Fire Perimeter

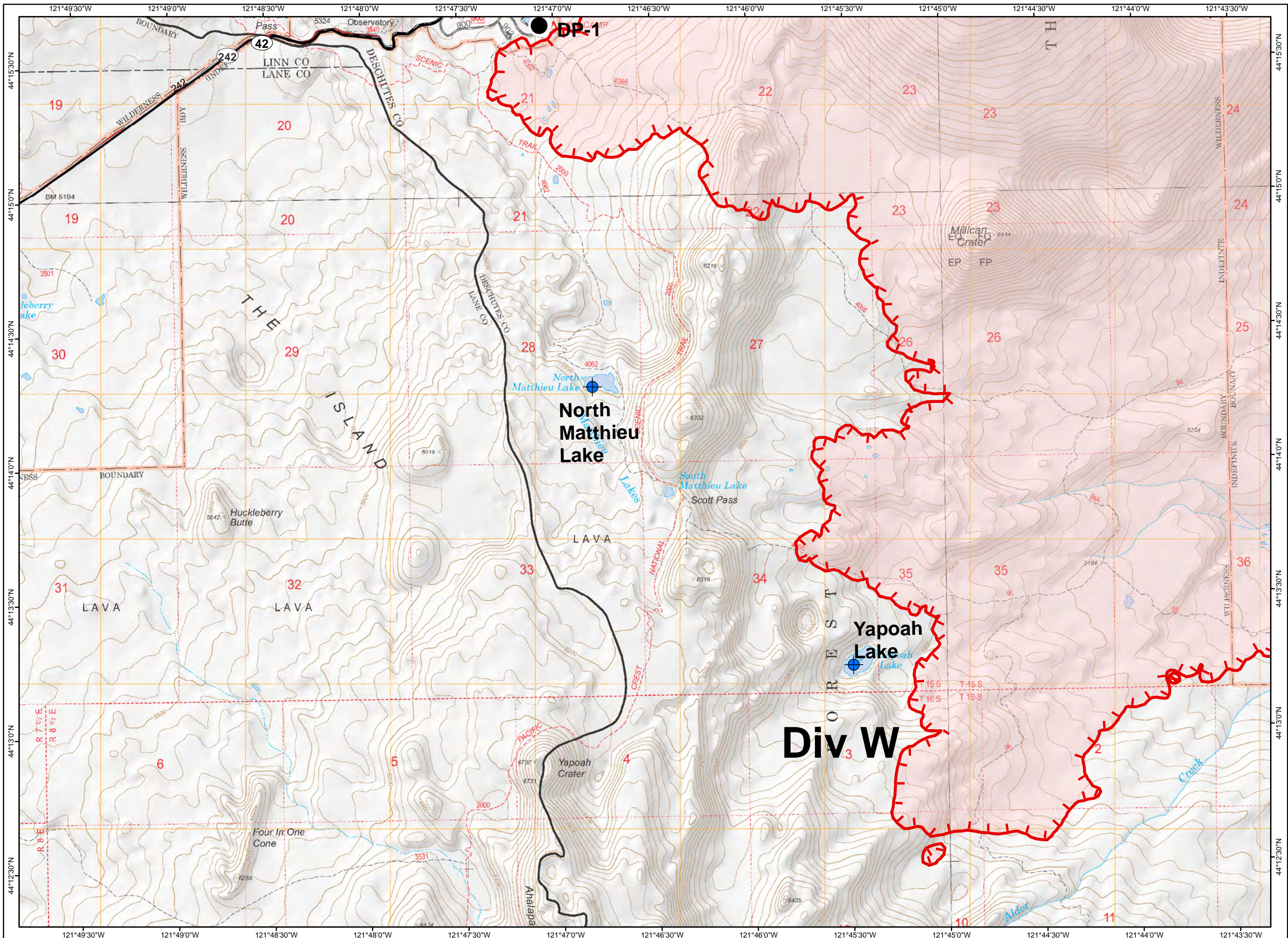



1,000 0 1,000 2,000 Feet  
1:24,000

1	2	3
4	5	6
7	15	8
10	11	12
	13	14













**SOUTHWEST AREA TYPE 1**  
**INCIDENT MANAGEMENT TEAM 2**  
JOHN PETERSON - INCIDENT COMMANDER


**MILLI**  
**IAP MAP**  
**PAGE 10**  
**OR-DEF-000843**  
**DAY SHIFT**  
**8/29/2017**  
GIS Acres 18,067  
8/27/2017 2122





 Camp


 Mobile Weather Unit


 Unknown


 Helispot


 Dip Site


 Drop Point


 Helibase


 Staging Area


 Water Source


 Other


 Division Break


 Forest Boundary


 Uncontrolled Fire Edge


 Completed Line

 Completed Dozer Line

 Completed Hand Line

 Proposed Burnout

 Wildfire Daily Fire Perimeter

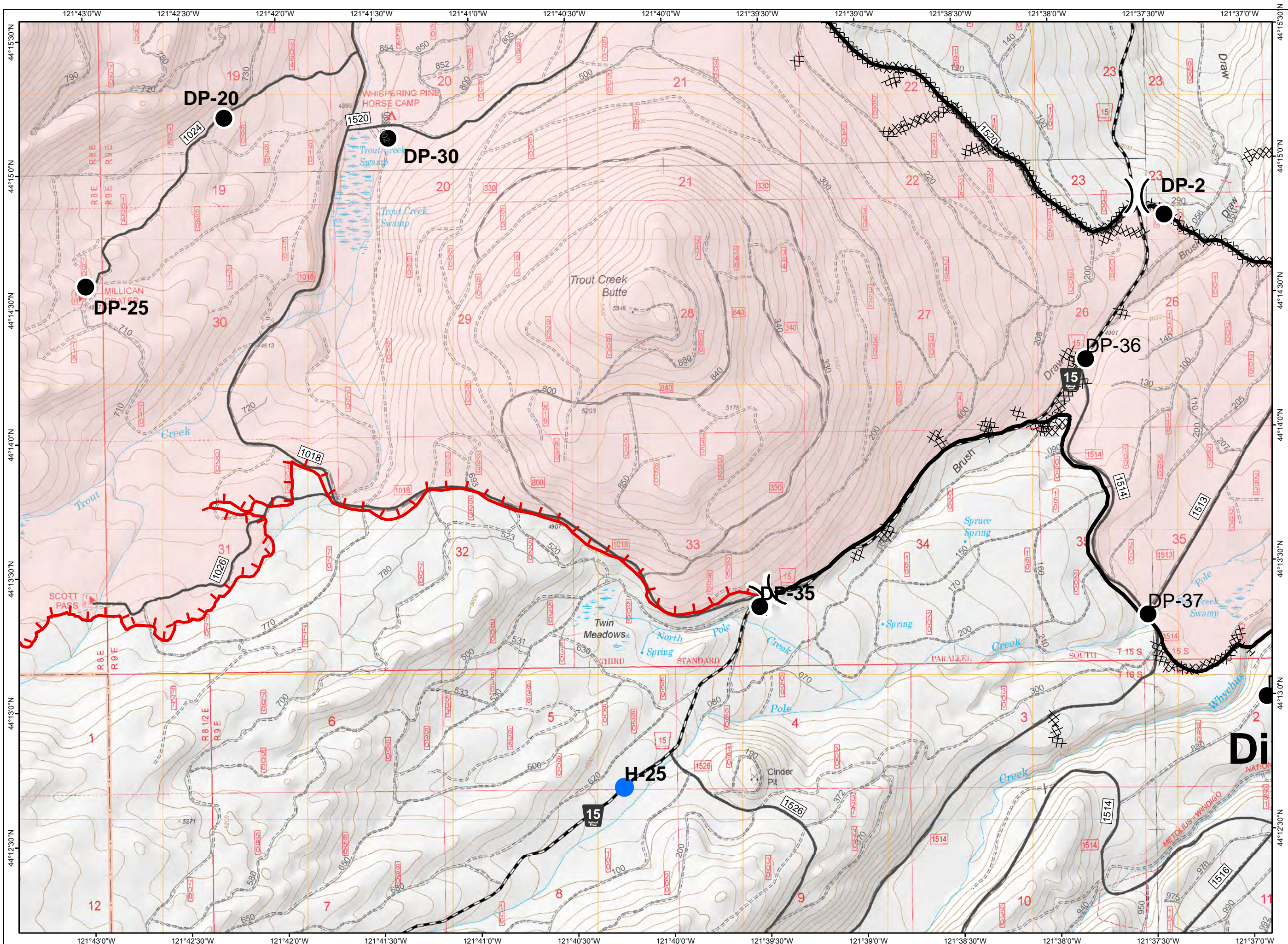


1,000 0 1,000 2,000  
Feet

1:24,000

1	2	3
4	5	6
7	15	9
10	11	12
	13	14





**MILLI**  
**IAP MAP**  
**PAGE 11**  
**OR-DEF-000843**  
**DAY SHIFT**  
**8/29/2017**  
GIS Acres 18,067  
8/27/2017 2122

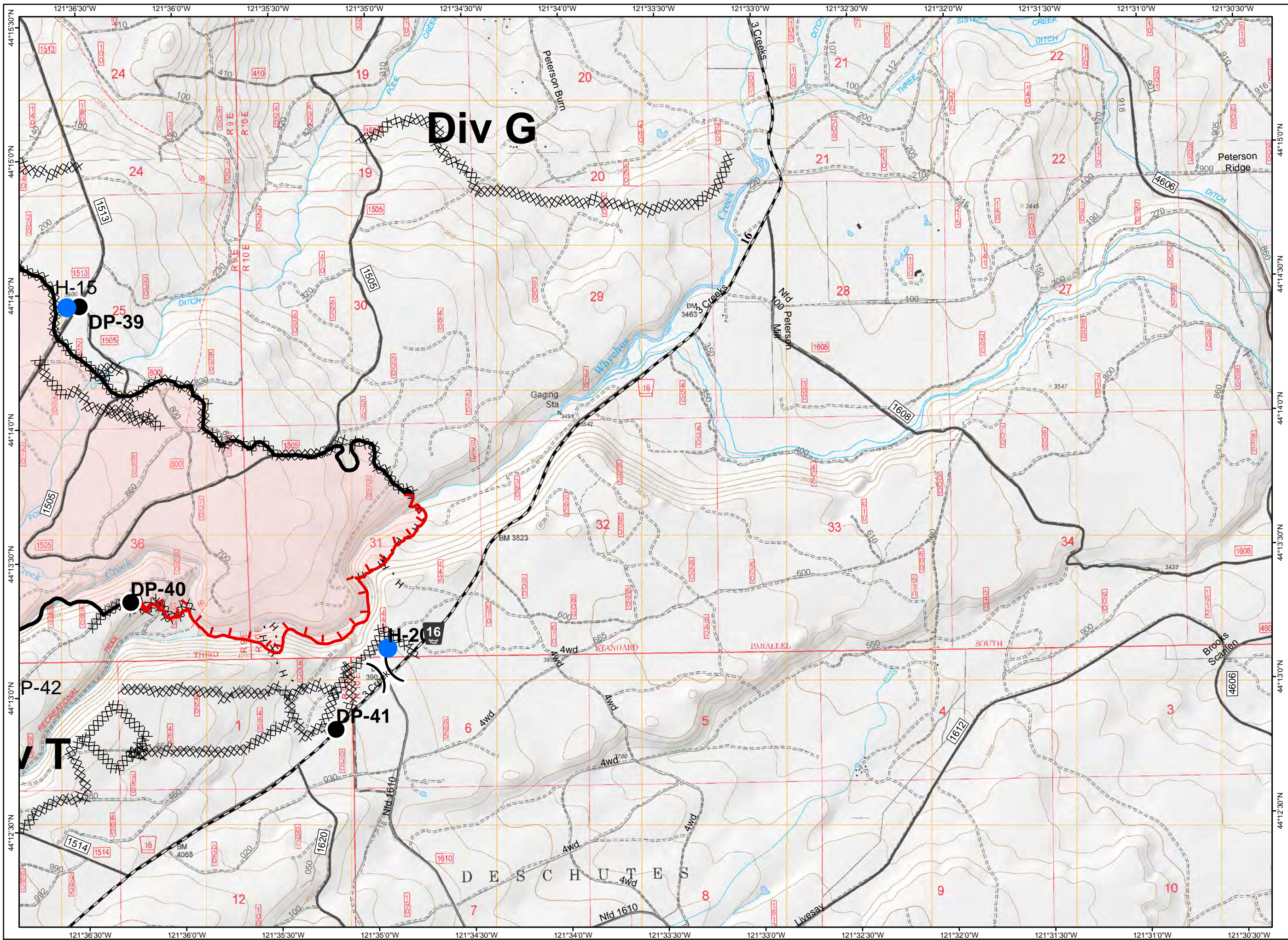
Ⓒ Camp  
WX Mobile Weather Unit  
Ⓜ Unknown  
● Helispot  
⦿ Dip Site  
● Drop Point  
Ⓗ Helibase  
Ⓕ Staging Area  
⒲ Water Source  
⊕ Other  
) ( Division Break  
▭ Forest Boundary  
▬ Uncontrolled Fire Edge  
▬ Completed Line  
XXXX Completed Dozer Line  
H - Completed Hand Line  
Ⓜ Proposed Burnout  
▭ Wildfire Daily Fire Perimeter



















N  
W E  
S

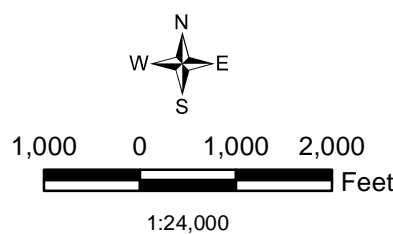
1,000 0 1,000 2,000 Feet  
1:24,000

1	2	3
4	5	6
7	15	8
10	11	12
	13	14



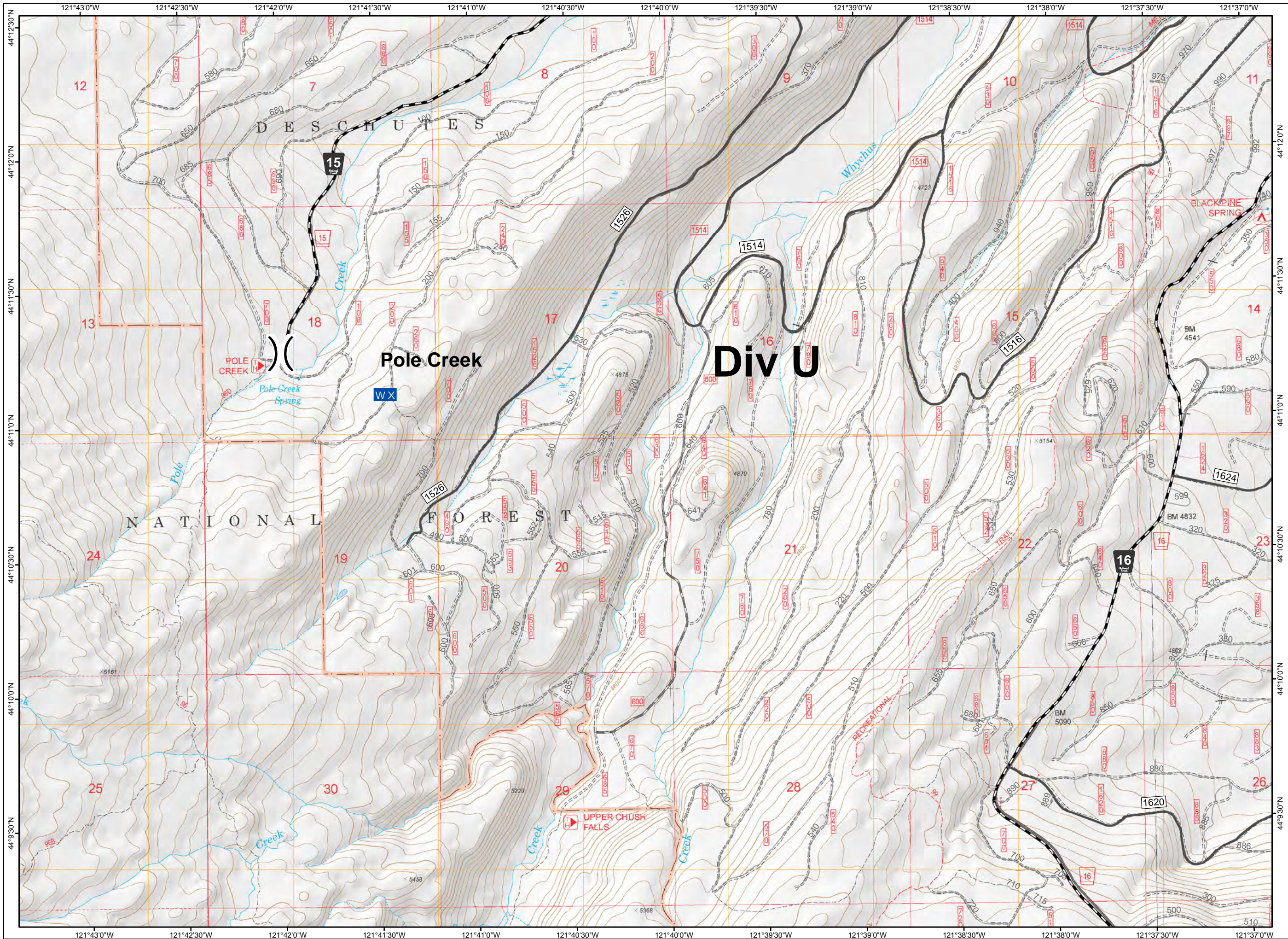


-  Camp
-  Mobile Weather Unit
-  Unknown
-  Helispot
-  Dip Site
-  Drop Point
-  Helibase
-  Staging Area
-  Water Source
-  Other
-  Division Break
-  Forest Boundary
-  Uncontrolled Fire Edge
-  Completed Line
-  Completed Dozer Line
-  Completed Hand Line
-  Proposed Burnout
-  Wildfire Daily Fire Perimeter



1	2	3
4	5	6
7	15	8
10	11	12
	13	14























**MILLI**  
**IAP MAP**  
**PAGE 13**  
**OR-DEF-000843**  
**DAY SHIFT**  
**8/29/2017**

GIS Acres 18,067  
8/27/2017 2122



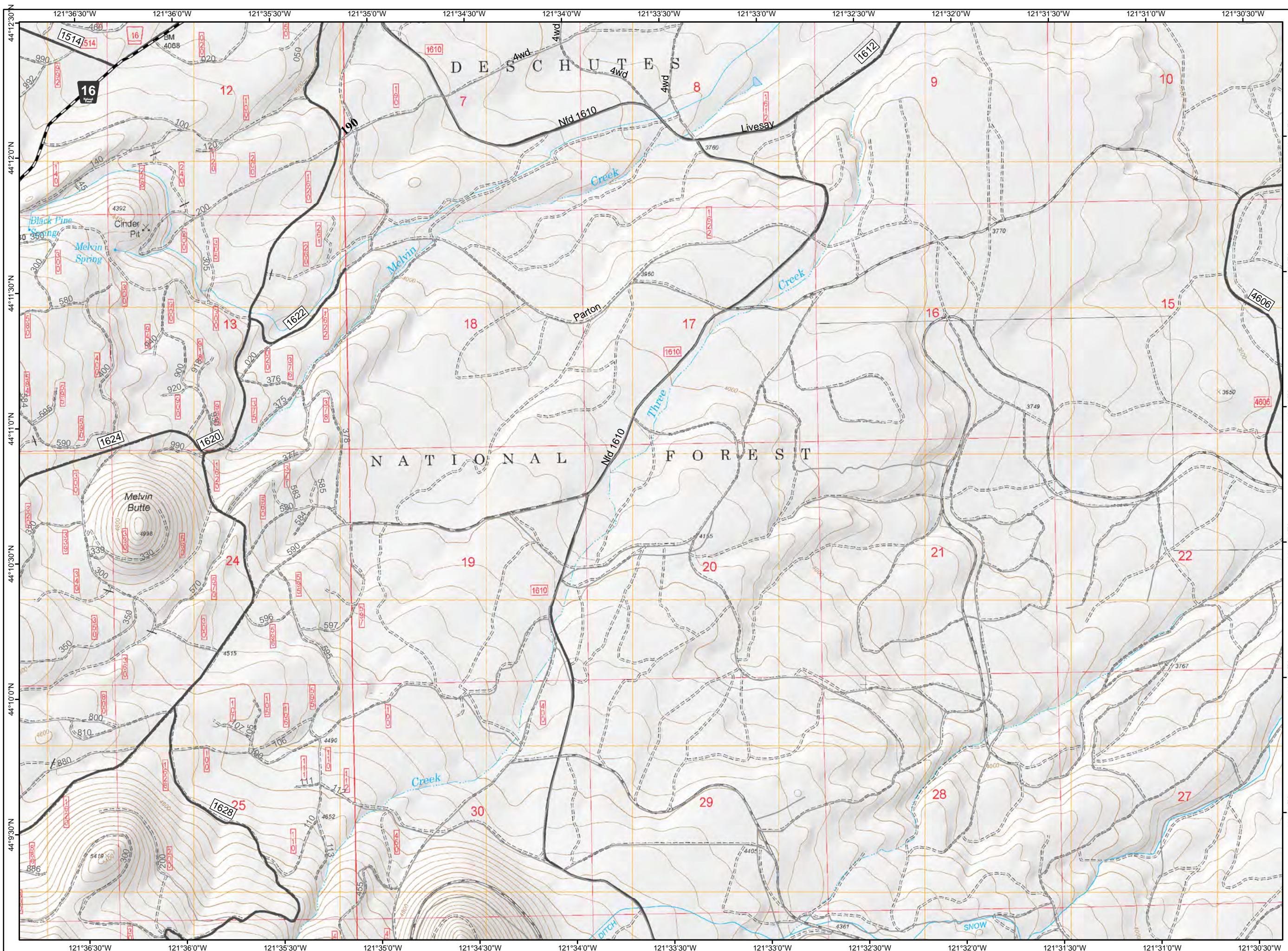
-  Camp
-  Mobile Weather Unit
-  Unknown
-  Helispot
-  Dip Site
-  Drop Point
-  Helibase
-  Staging Area
-  Water Source
-  Other
-  Division Break
-  Forest Boundary
-  Uncontrolled Fire Edge
-  Completed Line
-  Completed Dozer Line
-  Completed Hand Line
-  Proposed Burnout
-  Wildfire Daily Fire Perimeter




1,000 0 1,000 2,000  
Feet  
1:24,000

1	2	3
4	5	6
7	15	9
10	11	12
	13	14











**SOUTHWEST AREA TYPE 1**  
**INCIDENT MANAGEMENT TEAM 2**  
JOHN PERDUE - INCIDENT COMMANDER


**MILLI**  
**IAP MAP**  
**PAGE 14**  
**OR-DEF-000843**  
**DAY SHIFT**  
**8/29/2017**  
GIS Acres 18,067  
8/27/2017 2122





 Camp


 Mobile Weather Unit


 Unknown


 Helispot


 Dip Site


 Drop Point


 Helibase


 Staging Area


 Water Source


 Other


 Division Break


 Forest Boundary


 Uncontrolled Fire Edge


 Completed Line

 Completed Dozer Line

 Completed Hand Line

 Proposed Burnout

 Wildfire Daily Fire Perimeter

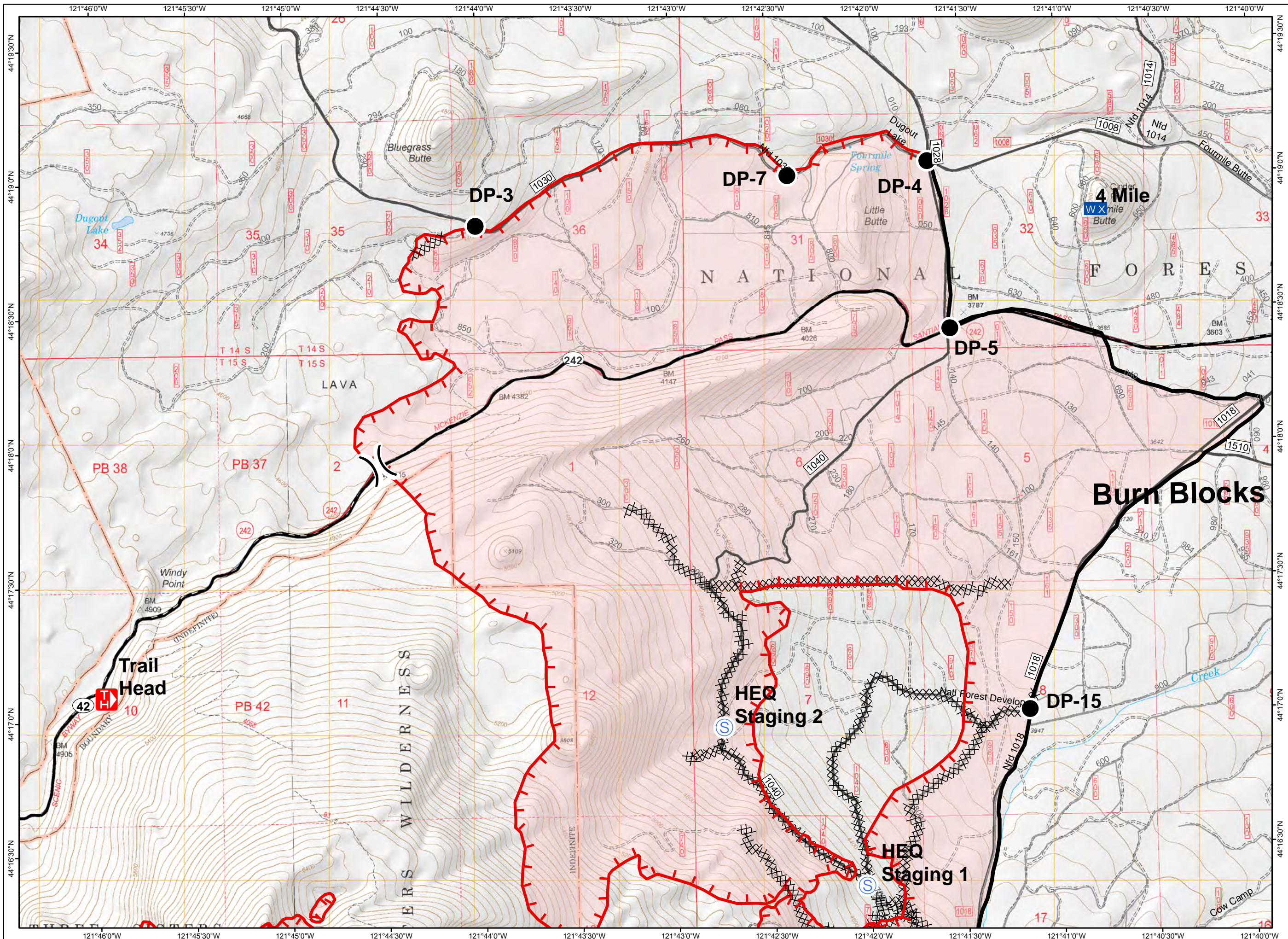




















1,000 0 1,000 2,000 Feet

1:24,000

1	2	3
4	5	6
7	15	8
10	11	12
	13	14





-  Camp
-  Mobile Weather Unit
-  Unknown
-  Helispot
-  Dip Site
-  Drop Point
-  Helibase
-  Staging Area
-  Water Source
-  Other
-  Division Break
-  Forest Boundary
-  Uncontrolled Fire Edge
-  Completed Line
-  Completed Dozer Line
-  Completed Hand Line
-  Proposed Burnout
-  Wildfire Daily Fire Perimeter



1,000 0 1,000 2,000  
Feet

1:24,000

1	2	3
4	5	6
7	15	9
10	11	12
	13	14