

SOUTHWEST AREA TYPE 1

INCIDENT MANAGEMENT TEAM 2

JOHN PIERSON - INCIDENT COMMANDER

MILLI

IAP INDEX MAP


OR-DEF-000843


DAY SHIFT


8/29/2017


GIS Acres 18,067


8/27/2017 2122





 Camp


 Mobile Weather Unit


 Unknown


 Helispot


 Dip Site


 Drop Point


 Helibase


 Staging Area


 Water Source


 Other


 Division Break


 Forest Boundary


 Uncontrolled Fire Edge


 Completed Line


 Completed Dozer Line

 H - H Completed Hand Line

 Unknown

 Proposed Burnout

 Wildfire Daily Fire Perimeter



W  
N  
E  
S

0

1

2

Miles