



SOUTHWEST AREA TYPE 1

INCIDENT MANAGEMENT TEAM 2

JOHN PIERSON - INCIDENT COMMANDER

MILLI

DIV G

OPERATIONS MAP

OR-DEF-000843

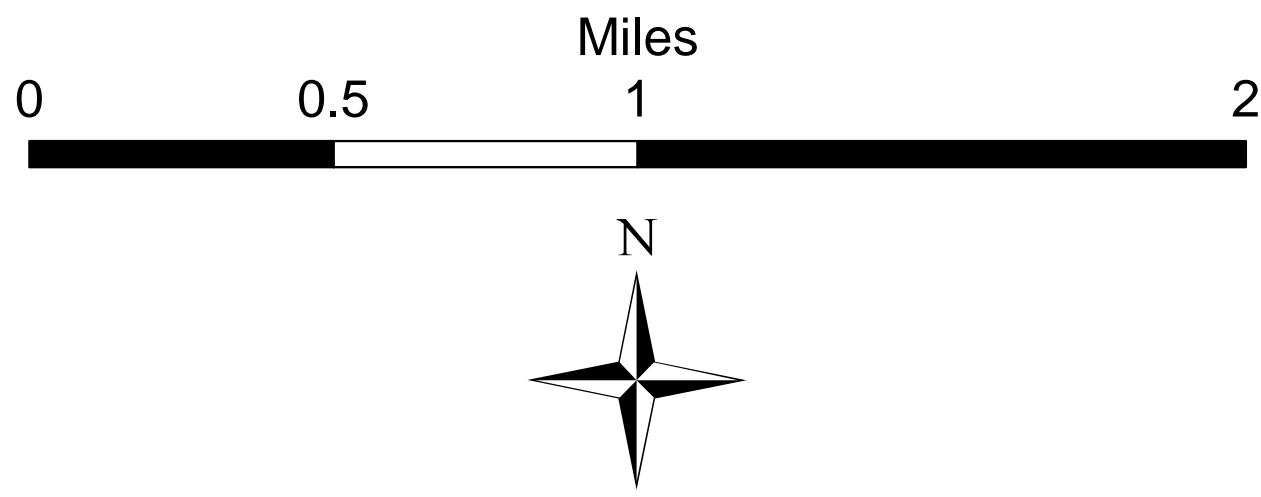
DAY SHIFT


8/28/2017


GIS ACRES 15,509


8/27/2017 0143








Camp


Drop Point


Helispot


Staging Area

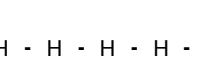
Water Source


Division Break


Uncontrolled Fire Edge


Completed Line


Completed Dozer Line


Completed Hand Line


fire_history_1960+

Wilderness

Forest Service

BLM

State

Private

