



SOUTHWEST AREA TYPE 1

INCIDENT MANAGEMENT TEAM 2

JOHN PIERSON - INCIDENT COMMANDER

MILLI

DIV A/Z

OPERATIONS MAP

OR-DEF-000843

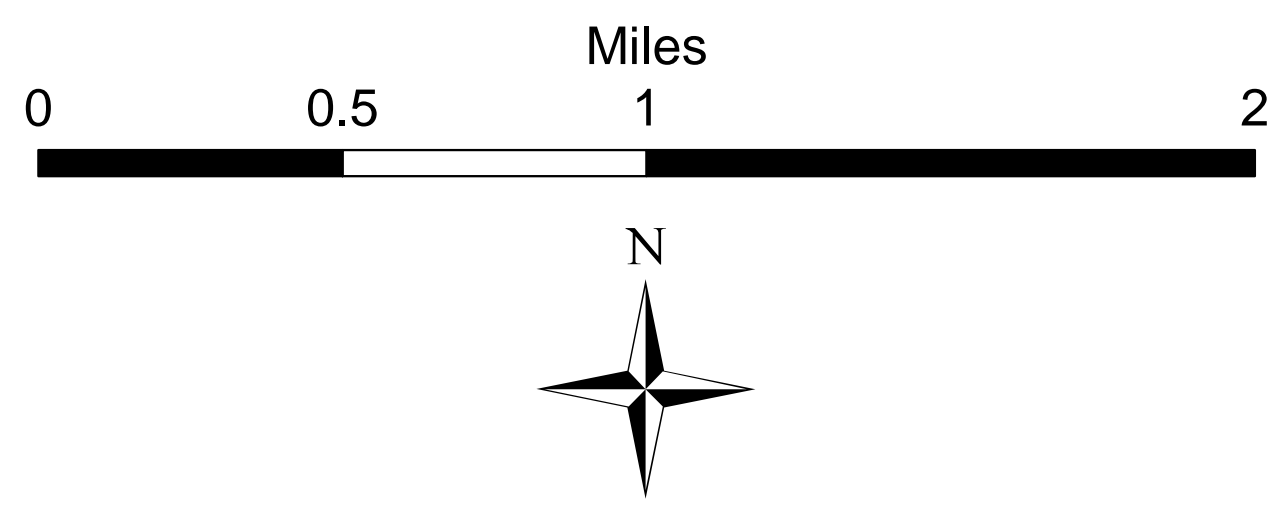
DAY SHIFT


8/28/2017


GIS ACRES 15,509


8/27/2017 0143








- 


Dip Site
- 


Drop Point
- 


Helispot
- 


Mobile Weather Unit
- 


Staging Area
- 


Water Source
- 


Trailhead
- 


Division Break
- 


Uncontrolled Fire Edge
- 

Completed Line
- 

Completed Dozer Line
- 

fire_history_1960+
- 

Wilderness
- 

Forest Service
- 

Private

