



SOUTHWEST AREA TYPE 1

INCIDENT MANAGEMENT TEAM 2

JOHN PIERSON - INCIDENT COMMANDER

MILLI

DIV G

OPERATIONS MAP

OR-DEF-000843

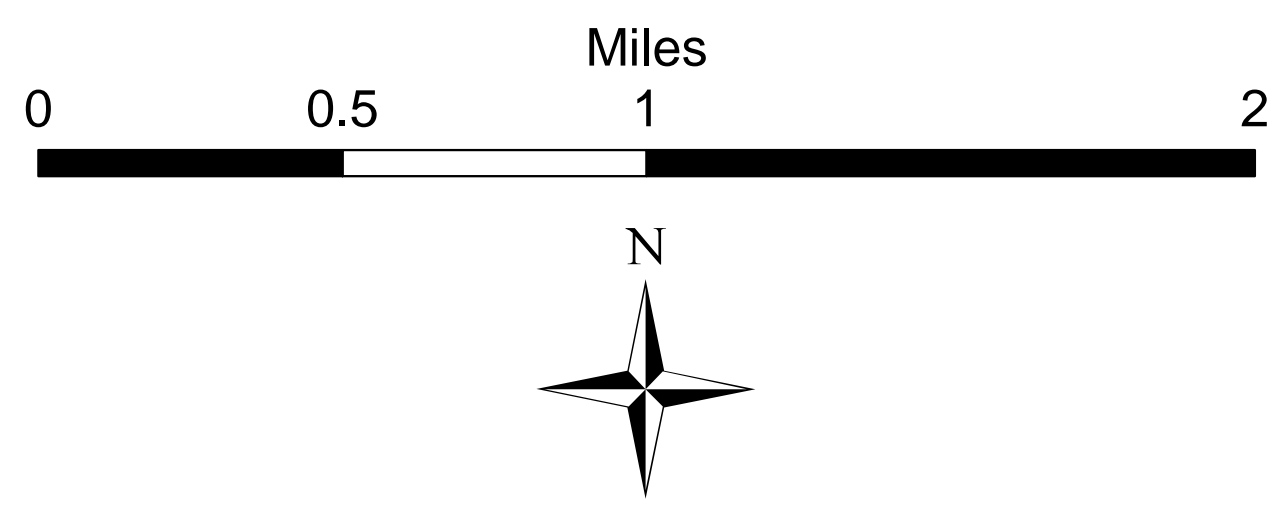
DAY SHIFT


8/27/2017


GIS ACRES 13,780


8/25/2017 2013








Camp


Drop Point


Helispot


Staging Area

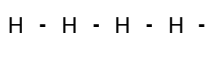
Water Source


Division Break


Uncontrolled Fire Edge


Completed Line


Completed Dozer Line


Completed Hand Line


fire\_history\_1960+

Wilderness

Forest Service

BLM

State

Private

