

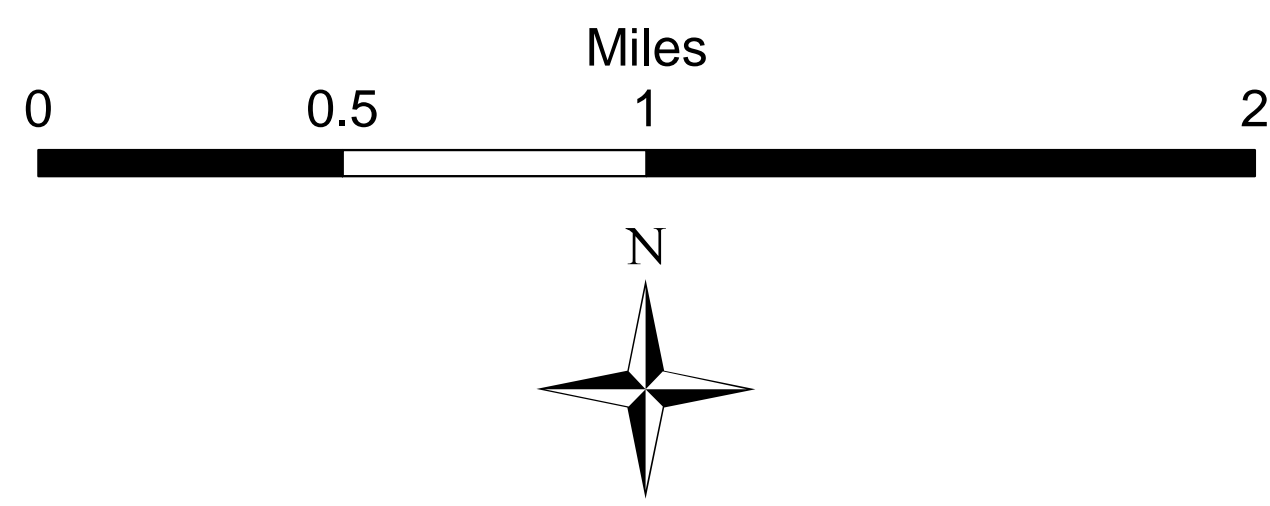



**SOUTHWEST AREA TYPE 1**  
**INCIDENT MANAGEMENT TEAM 2**  
JOHN PIERSON - INCIDENT COMMANDER


**MILLI DIV E**  
**OPERATIONS MAP**  
**OR-DEF-000843**  
**DAY SHIFT**  
**8/27/2017**


GIS ACRES 13,780  
8/25/2017 2013








- 


Camp
- 


Drop Point
- 


Helispot
- 


Mobile Weather Unit
- 

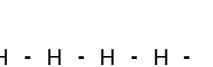
Staging Area
- 


Water Source
- 


Division Break
- 


Uncontrolled Fire Edge
- 


Completed Line
- 

Completed Dozer Line
- 

Completed Hand Line
- 

fire\_history\_1960+
- 

Forest Service
- 

State
- 

Private

