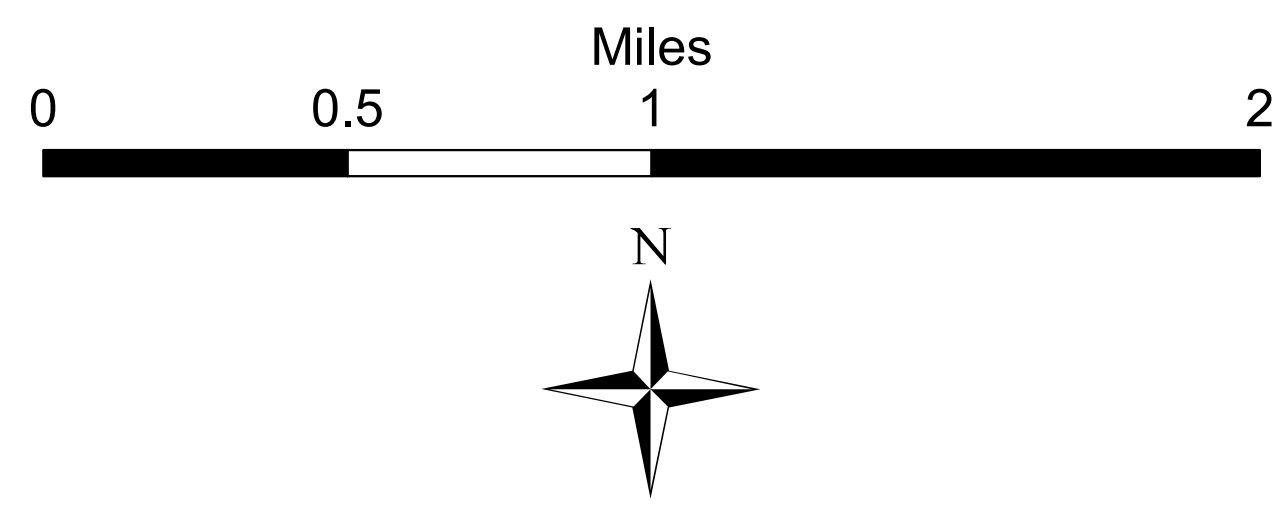









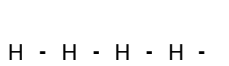








MILLI DIV G OPERATIONS MAP OR-DEF-000843 DAY SHIFT 8/26/2017

GIS ACRES 13,485
8/25/2017 0119



-  Camp
-  Drop Point
-  Helispot
-  Staging Area
-  Water Source
-  Division Break
-  Uncontrolled Fire Edge
-  Completed Line
-  Completed Dozer Line
-  Completed Hand Line
-  fire_history_1960+
-  Wilderness
-  Forest Service
-  BLM
-  State
-  Private

