



SOUTHWEST AREA TYPE 1

INCIDENT MANAGEMENT TEAM 2

JOHN PIERSON - INCIDENT COMMANDER

MILLI

DIV E

OPERATIONS MAP

OR-DEF-000843

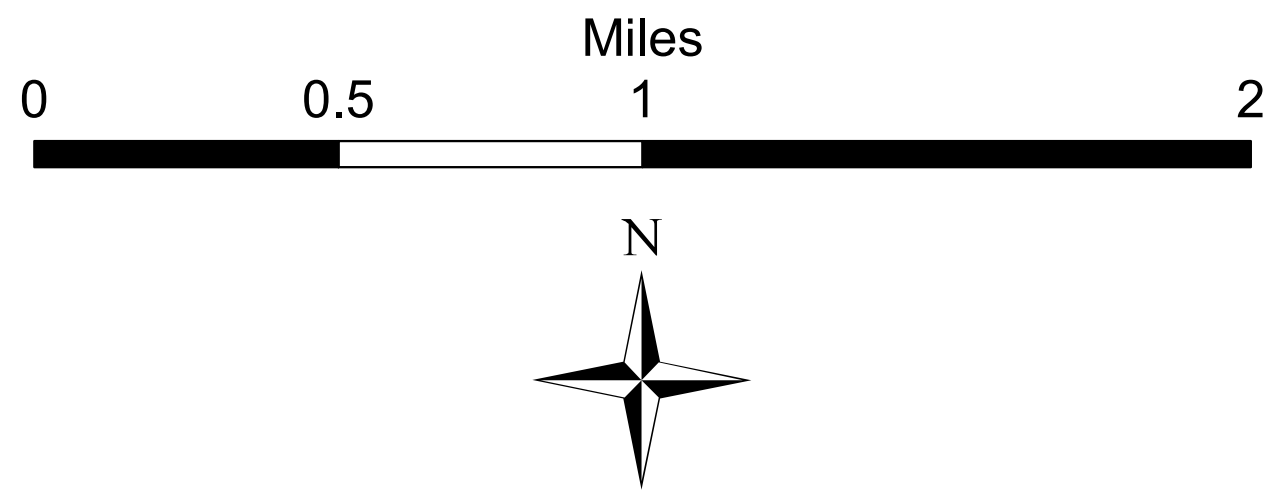
DAY SHIFT


8/26/2017


GIS ACRES 13,485


8/25/2017 0119








- 


 Camp
- 


 Drop Point
- 


 Helispot
- 


 Mobile Weather Unit
- 

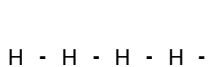
 Staging Area
- 


 Water Source
- 


 Division Break
- 


 Uncontrolled Fire Edge
- 


 Completed Line
- 

 Completed Dozer Line
- 

 Completed Hand Line
- 

 fire_history_1960+
- 

 Forest Service
- 

 State
- 

 Private

