



SOUTHWEST AREA TYPE 1

INCIDENT MANAGEMENT TEAM 2

JOHN PIERSON - INCIDENT COMMANDER

MILLI

DIV A/Z

OPERATIONS MAP

OR-DEF-000843

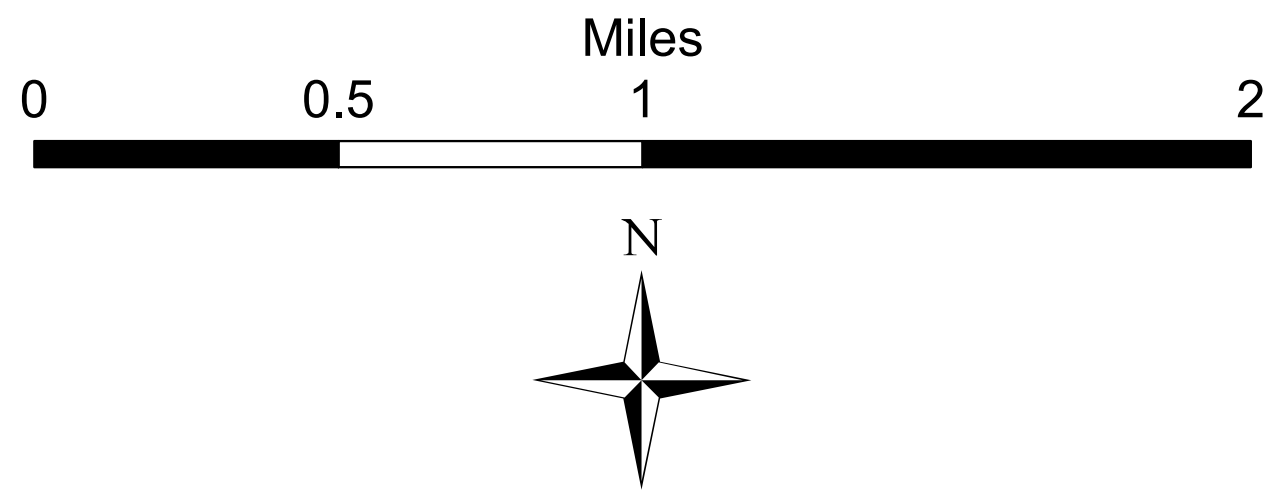
DAY SHIFT


8/26/2017


GIS ACRES 13,485


8/25/2017 0119








 Dip Site


 Drop Point


 Helispot


 Mobile Weather Unit


 Staging Area


 Water Source


 Trailhead


 Division Break


 Uncontrolled Fire Edge


 Completed Line

 Completed Dozer Line

 fire\_history\_1960+

 Wilderness

 Forest Service

 Private

