



SOUTHWEST AREA TYPE 1

INCIDENT MANAGEMENT TEAM 2

JOHN PIERSON - INCIDENT COMMANDER

MILLI

DIV W

OPERATIONS MAP

OR-DEF-000843

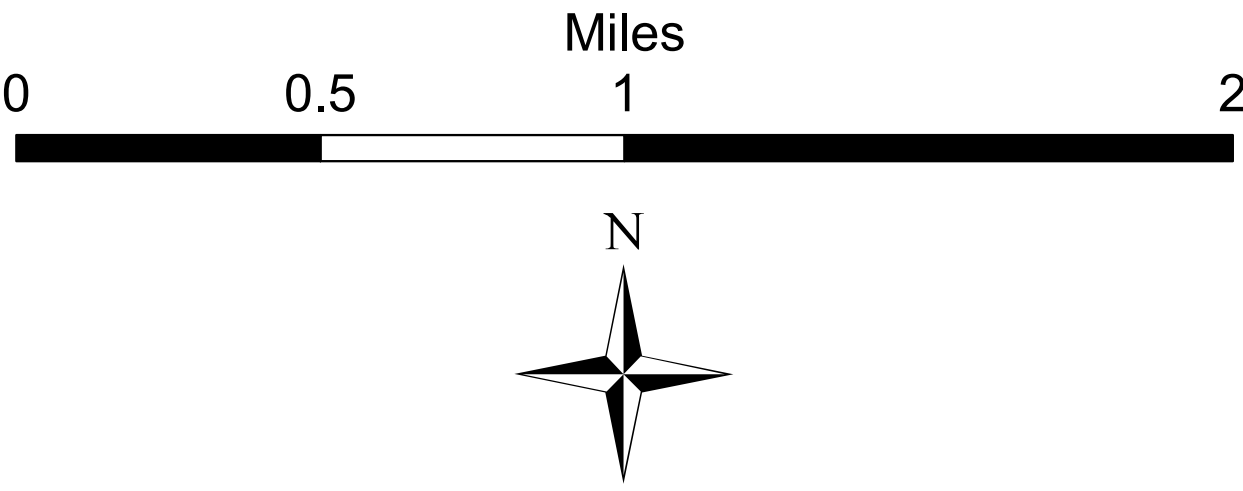
DAY SHIFT


8/23/2017


GIS ACRES 11,236


8/21/2017 2120








 Dip Site


 Drop Point


 Staging Area


 Water Source


 Trailhead


 Division Break


 Uncontrolled Fire Edge


 Completed Line

 Completed Dozer Line

 fire_history_1960+

 Wilderness

 Forest Service

 Private

