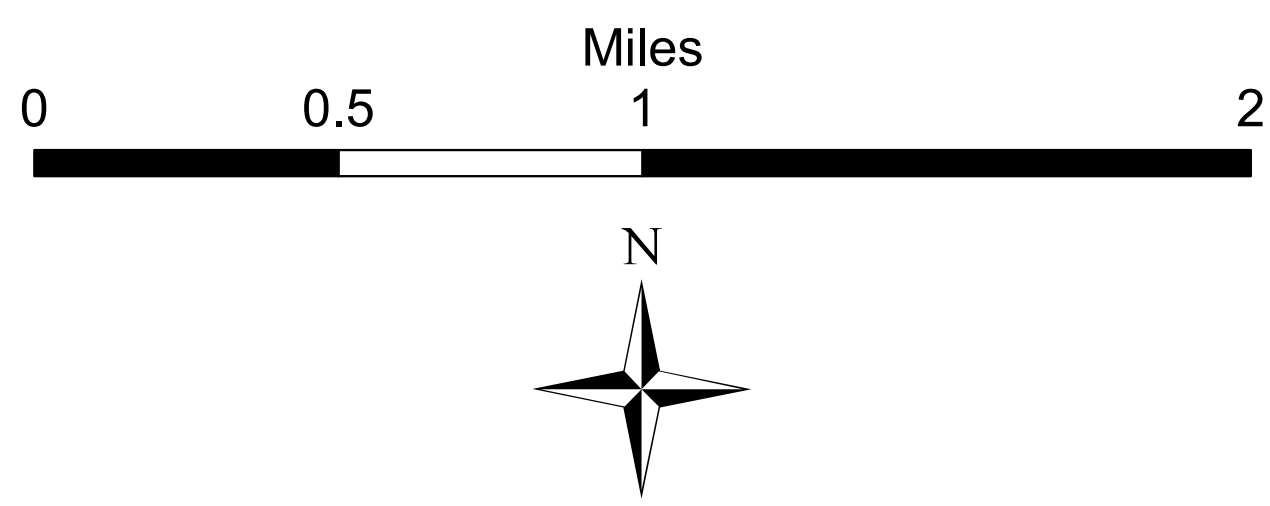















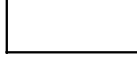
MILLI DIV E/G OPERATIONS MAP OR-DEF-000843 DAY SHIFT 8/23/2017

GIS ACRES 11,236
8/21/2017 2120



-  Camp
-  Drop Point
-  Helispot
-  Staging Area
-  Water Source
-  High School Medivac



-  Uncontrolled Fire Edge
-  Completed Line
-  Completed Dozer Line
-  fire_history_1960+
-  Forest Service
-  State
-  Private

