


**MILLI
OPERATIONS MAP
OR-DEF-000843
DAY SHIFT
8/21/2017**
GIS ACRES 9,331
8/19/2017 2152



0 1 2 4
Miles

Div A




DIV E




Div G

Div T

Div W


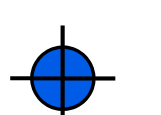





Legend


-  Completed Line
-  Uncontrolled Fire Edge
-  Management Action Point

-  US Forest Service
-  US Bureau of Land Management
-  Oregon Dept of State Lands

Roads

-  US Highway
-  State Highway and Route
-  Other Major Road
-  Other Minor Road
-  Arterial Road
-  Collector Road
-  Local Road

-  Camp
-  Dip Site
-  Drop Point
-  Helispot
-  Staging Area
-  Water Source
-  High School Medivac



Division Break

 Streams, Ditches, Canals