

SOUTHWEST AREA TYPE 1

INCIDENT MANAGEMENT TEAM 2

JOHN PIERSON - INCIDENT COMMANDER

Milli Fire

Eclipse Map

OR-DEF-000843

8/21/2017

GIS Acres 9,331

8/19/2017 2152

Based on Data from:

<https://svs.gsfc.nasa.gov/4518>

N

Miles

012

10:19

10:20


Div A

Div E

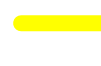
Div G

Div W


Div T




Totality Path




10:19 Totality Timing




10:20 Totality Timing




Camp




Helipad




Dp Site




Drop Point



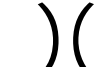
Staging Area




Water Source




Other




Division Break




Forest Boundary




Uncontrolled Fire Edge




Completed Line




Wilderness




Public Ownership




Forest Service




BLM



State



Private



TFR FB1917