

 **SOUTHWEST AREA TYPE 1
INCIDENT MANAGEMENT TEAM 2**
JOHN PIERSON - INCIDENT COMMANDER


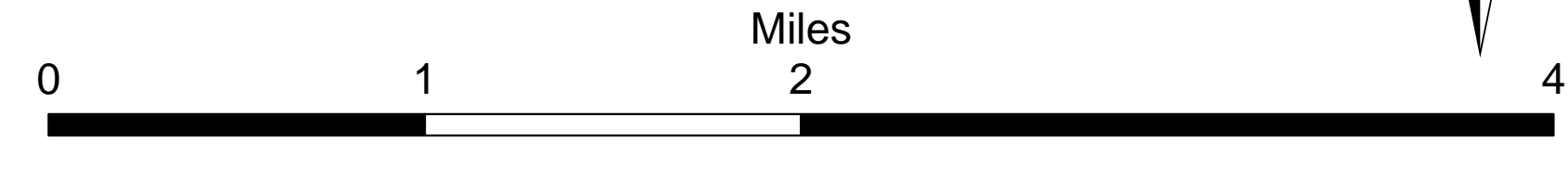
MILLI FIRE

OPERATIONS MAP

OR-DEF-843

8/20/2017

9,331 ACRES
IR 08/19 @ 2152



DIV A


DIV E


DIV W


DIV G


DIV T


Legend

 Uncontrolled Fire Edge


 Management Action Point


 US Forest Service


 US Bureau of Land Management

 Oregon Dept of State Lands


Roads


 1 - BASIC CUSTODIAL CARE (CLOSED)


 2 - HIGH CLEARANCE VEHICLES


 3 - SUITABLE FOR PASSENGER CARS


Streams, Ditches, Canals





 Camp


 Drop Point

 Helibase

 Staging Area

 Water Source

 Other

 Division Break

DP-4 DP-5 DP-6 DP-10 DP-8

Cold Sp Crk

Knife River

Crossroads

High School MediVac

Sisters

126

HEQ Staging 2

HEQ Staging 1

Lava Camp Lake

DP-20 DP-30 DP-25

Edgington/
Remuda

Rodeo Grounds

Plainview

16 Road

3

20

2

1

1

2

3