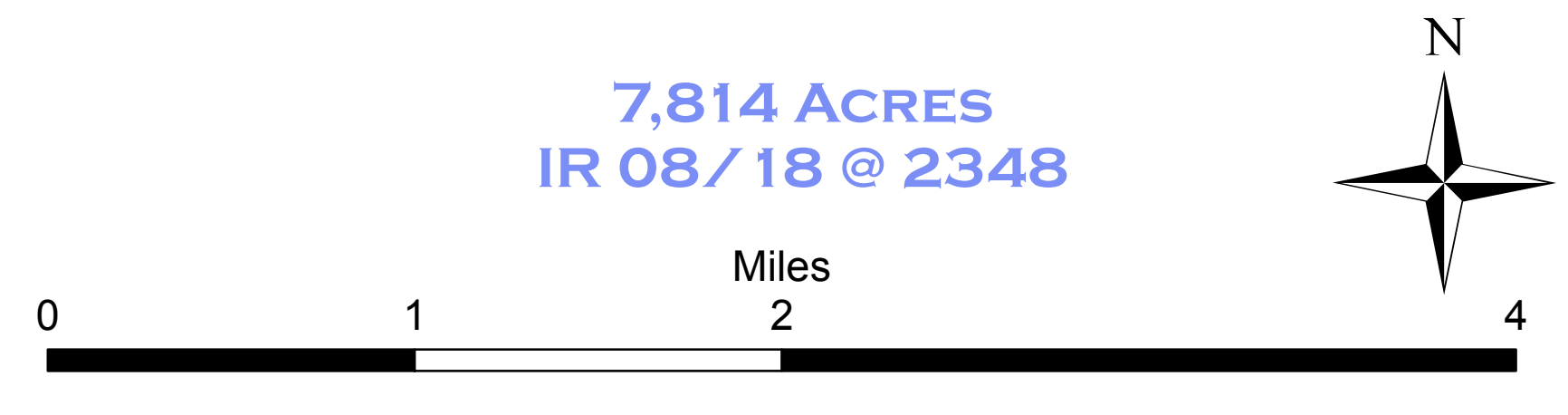


 **SOUTHWEST AREA TYPE 1  
INCIDENT MANAGEMENT TEAM 2**  
JOHN PIERSON - INCIDENT COMMANDER

# MILLI FIRE BRIEFING MAP OR-DEF-843 8/19/2017

7,814 ACRES  
IR 08/18 @ 2348



**DIV A**

DP-2

HEQ Staging 2

HEQ Staging 1

**DIV W**

Lava Camp Lake

DP-25

DP-20

DP-30

DP-15

DP-6

DP-4

DP-5

DP-10

DP-8

Knife River

Cold Sp Crk

**DIV E**

High School Medivac







**Sisters**



**DIV G**

Rodeo Grounds


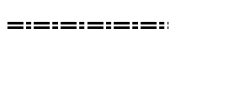

**DIV T**

## Legend

-  Camp
-  Drop Point
-  Helibase
-  Staging Area
-  Water Source
-  High School Meivac
-  Division Break

-  Uncontrolled Fire Edge
-  Management Action Point

## Roads

-  1 - BASIC CUSTODIAL CARE (CLOSED)
-  2 - HIGH CLEARANCE VEHICLES
-  3 - SUITABLE FOR PASSENGER CARS

## Streams, Ditches, Canals

-  US Bureau of Land Management
-  Oregon Dept of State Lands
-  Private
-  State of Oregon
-  US Forest Service
-  Structure