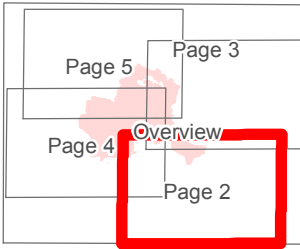
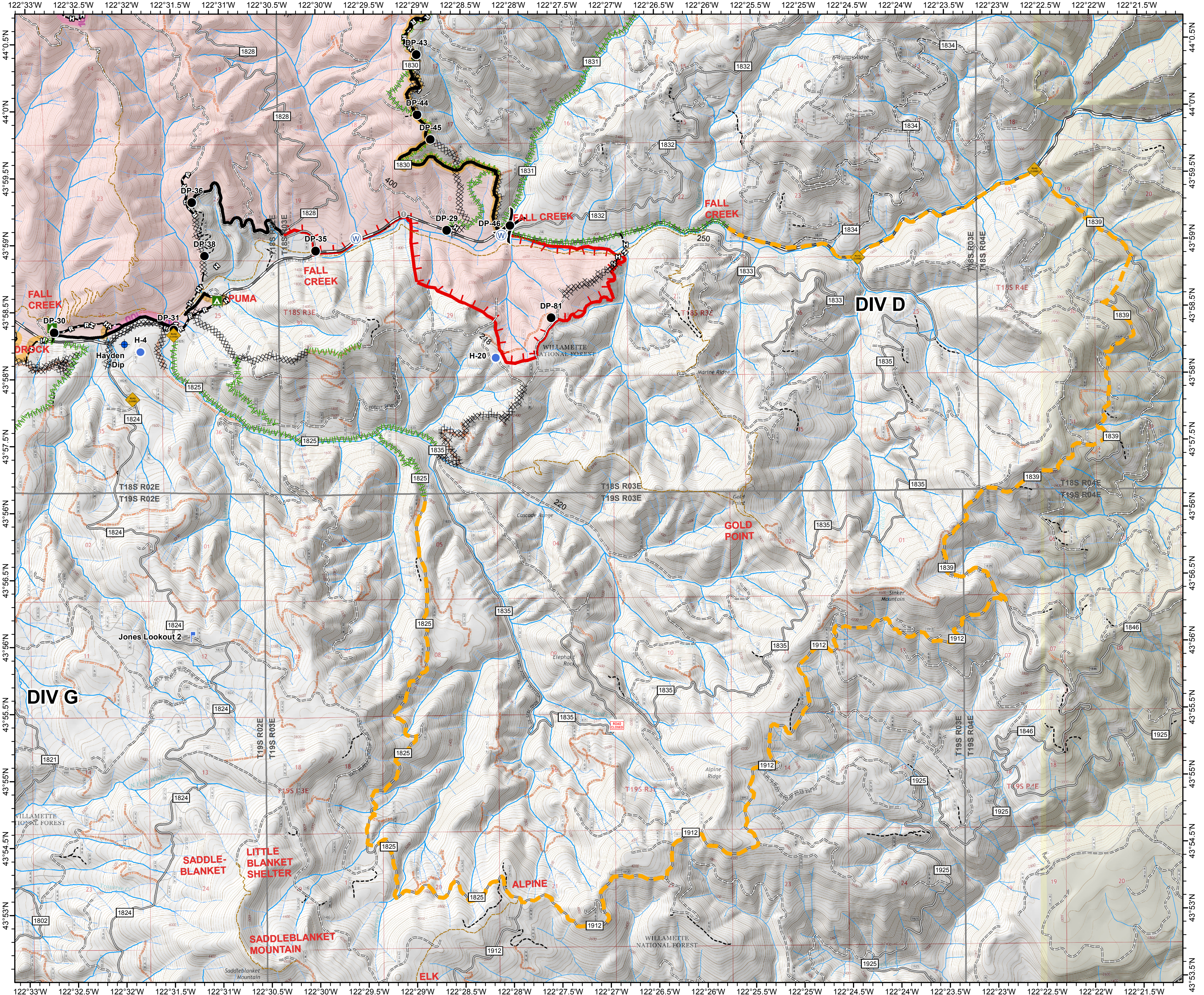
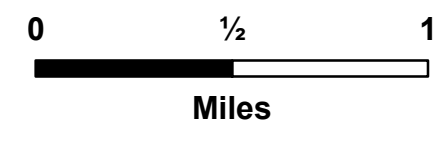


**JONES FIRE  
OR-WIF-170191  
IAP**

Datum: North American 1983  
09/21/2017  
Day Shift  
Perimeter as of: 09/17/17 @ 2329  
Approx: 10,017 ac



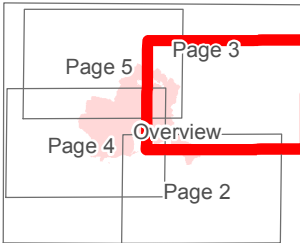
- Dip Site
- Drop Point
- Helispot
- Lookout
- Road Closure (Fire Traffic Only)
- Water Source
- Hazard Tree
- Uncontrolled Fire Edge
- Completed Line
- Completed Dozer Line
- Completed Hand Line
- Road as Completed Line
- Brushed Road
- Planned Fire Line
- SlideFS1835
- Mop-Up 25'-50'
- Mop-Up 100'



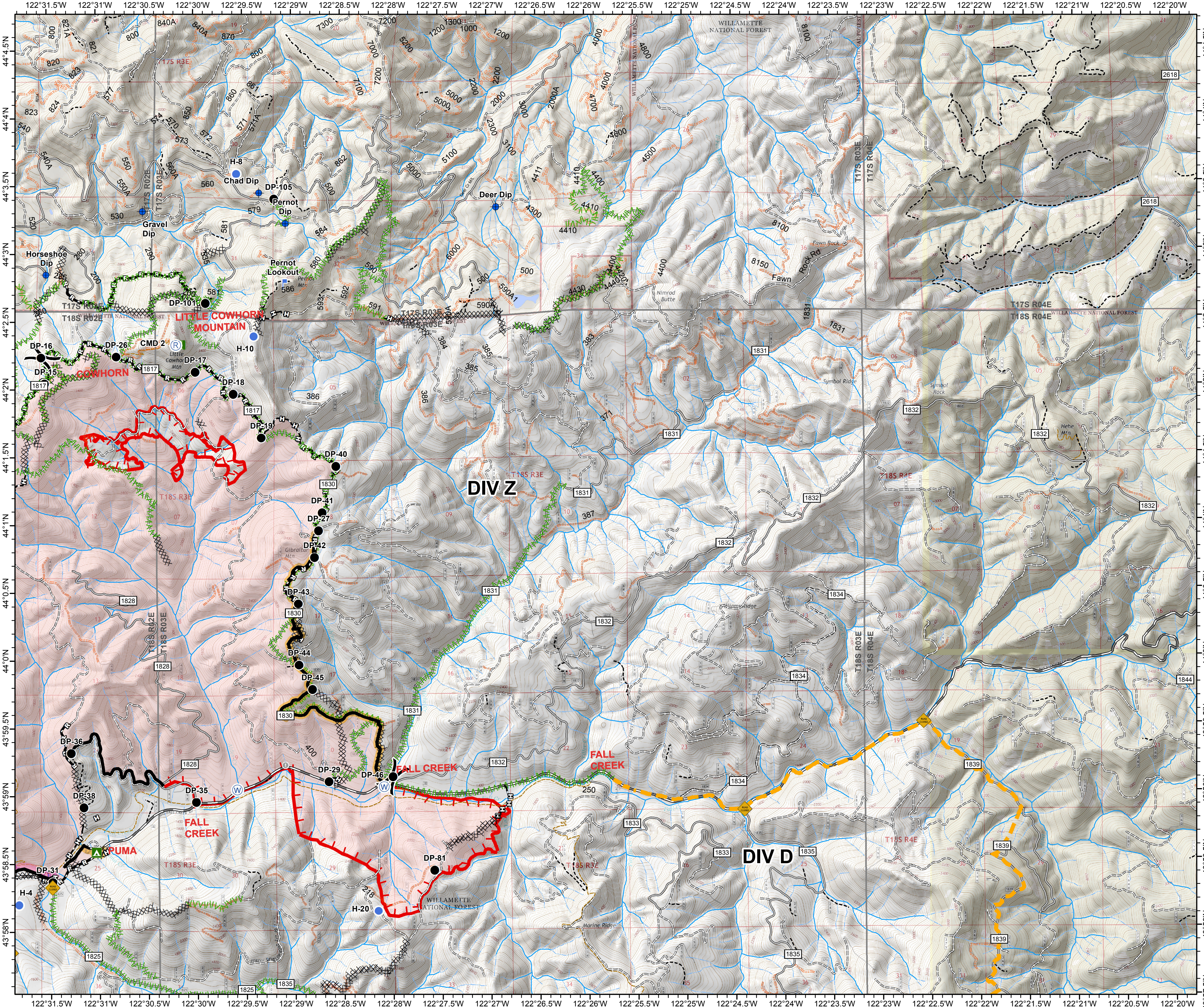
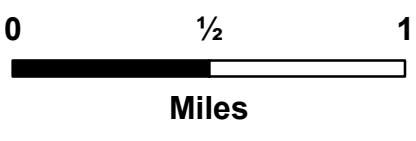


**JONES FIRE  
OR-WIF-170191  
IAP**

Datum: North American 1983  
09/21/2017  
Day Shift  
Perimeter as of: 09/17/17 @ 2329  
Approx: 10,017 ac



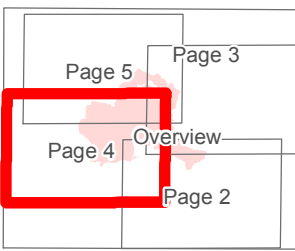
- Dip Site
- Drop Point
- Helispot
- └ Lookout
- Ⓡ Repeater
- ◆ Road Closure (Fire Traffic Only)
- Ⓜ Water Source
- Hazard Tree
- └ Uncontrolled Fire Edge
- Completed Line
- XXXX Completed Dozer Line
- Completed Hand Line
- Road as Completed Line
- /// Brushed Road
- Planned Fire Line
- 50 Mop-Up 25'-50'
- 100 Mop-Up 100'





# JONES FIRE OR-WIF-170191 IAP

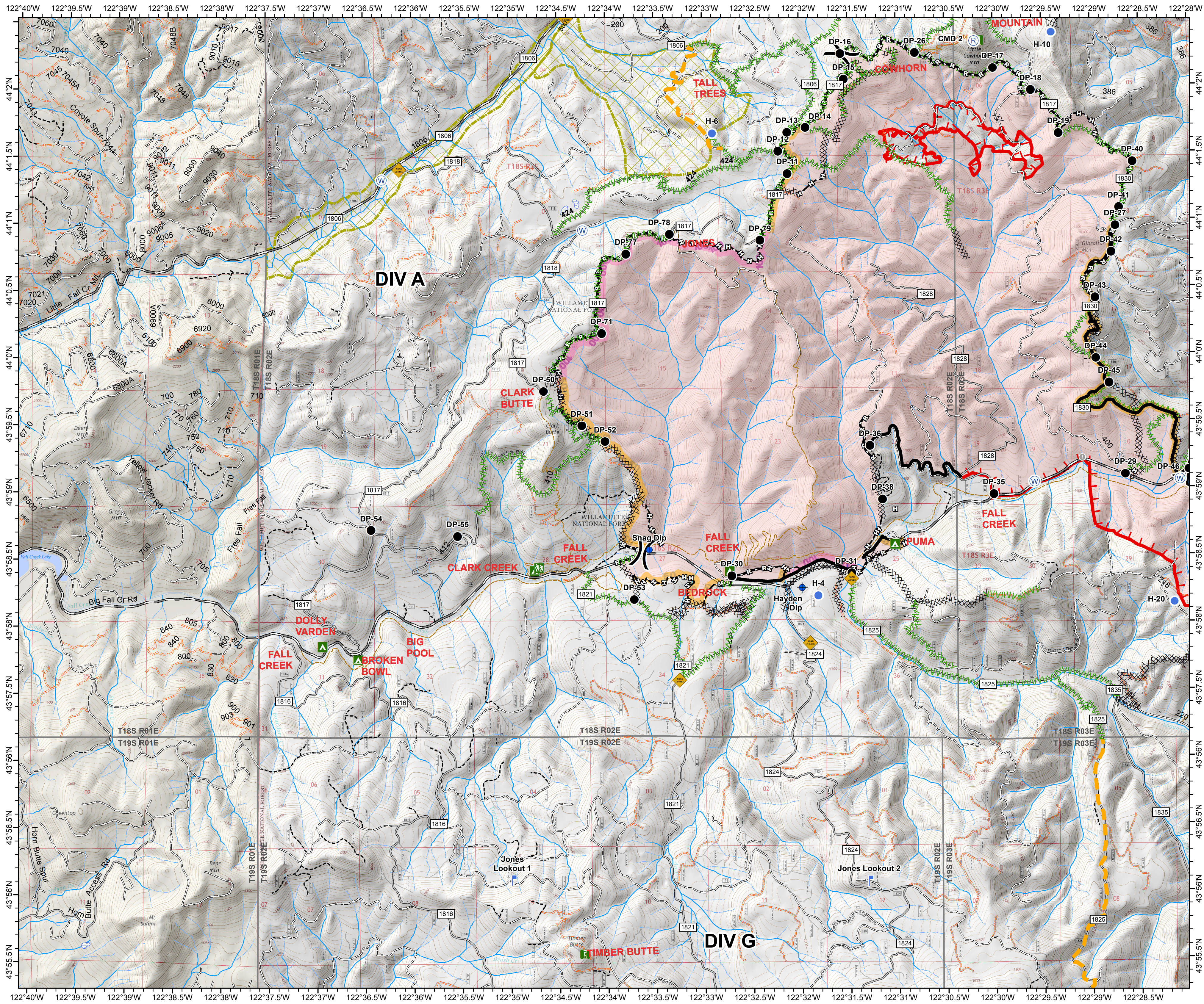
Datum: North American 1983  
09/21/2017  
Day Shift  
Perimeter as of: 09/17/17 @ 2329  
Approx: 10,017 ac



- Dip Site
- Drop Point
- Helispot
- Lookout
- Repeater
- Road Closure (Fire Traffic Only)
- Water Source
- Hazard Tree
- Late Successional Reserve
- Uncontrolled Fire Edge
- Completed Line
- Completed Dozer Line
- Completed Hand Line
- Road as Completed Line
- Brushed Road
- Planned Fire Line
- Mop-Up 25'-50'
- Mop-Up 100'



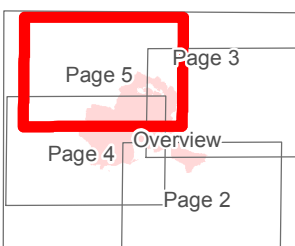
0 1/2 1  
Miles





# JONES FIRE OR-WIF-170191 IAP

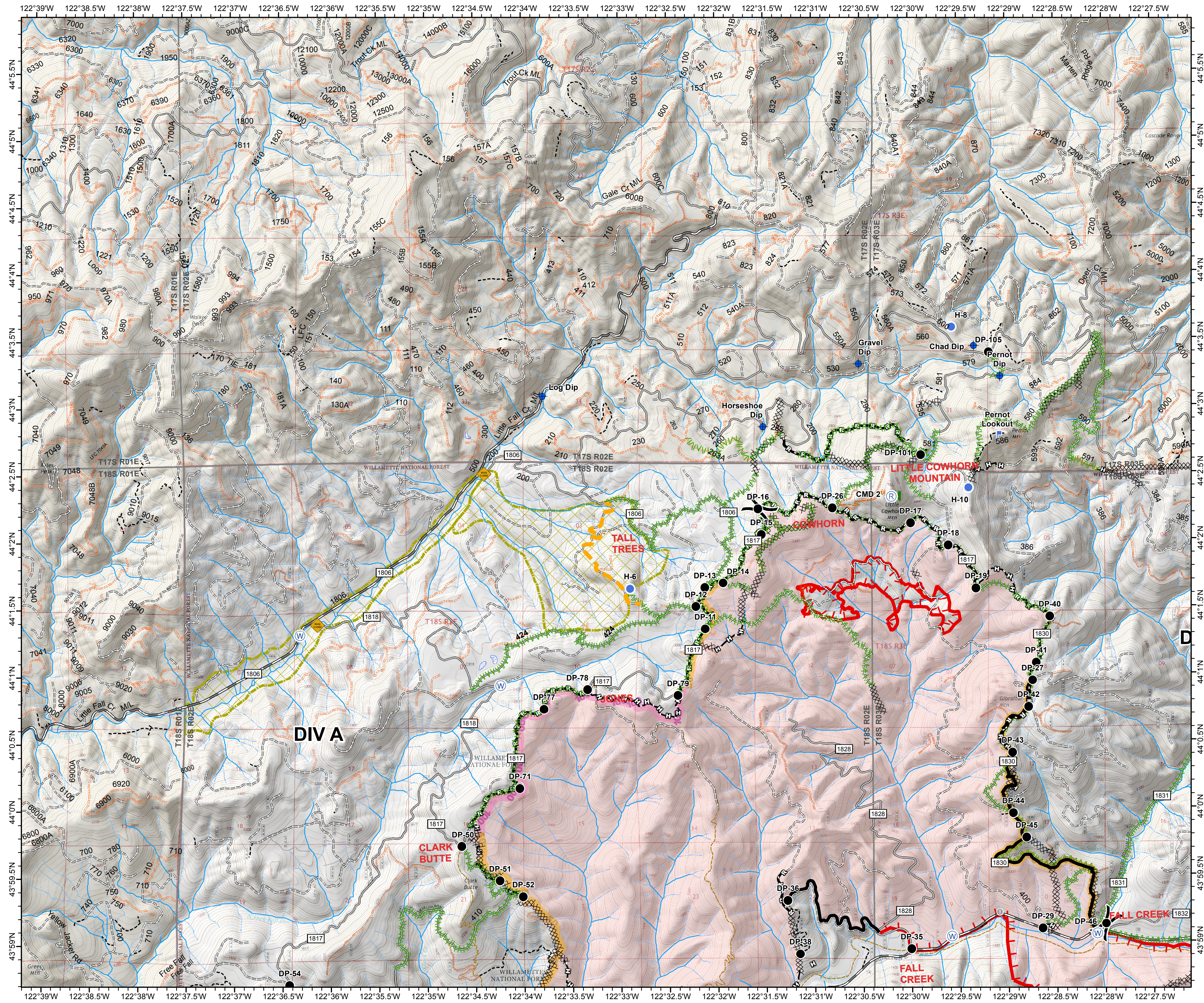
Datum: North American 1983  
09/21/2017  
Day Shift  
Perimeter as of: 09/17/17 @ 2329  
Approx: 10,017 ac



- Dip Site
- Drop Point
- Helispot
- Lookout
- Repeater
- Road Closure (Fire Traffic Only)
- Water Source
- Hazard Tree
- Late Successional Reserve
- Uncontrolled Fire Edge
- Completed Line
- Completed Dozer Line
- Completed Hand Line
- Road as Completed Line
- Brushed Road
- Planned Fire Line
- Mop-Up 25'-50'
- Mop-Up 100'



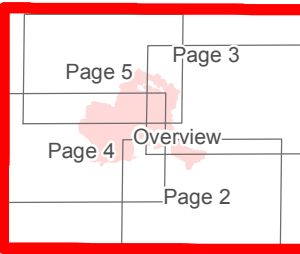
0 1/2 1  
Miles





**JONES FIRE  
OR-WIF-170191  
IAP**

Datum: North American 1983  
**09/21/2017**  
Day Shift  
Perimeter as of: 09/17/17 @ 2329  
Approx: 10,017 ac



- Dip Site
- Drop Point
- Helispot
- Lookout
- Repeater
- Road Closure (Fire Traffic Only)
- Water Source
- Hazard Tree
- Late Successional Reserve
- Uncontrolled Fire Edge
- Completed Line
- Completed Dozer Line
- Completed Hand Line
- Road as Completed Line
- Brushed Road
- Planned Fire Line
- SlideFS1835
- Mop-Up 25'-50'
- Mop-Up 100'

