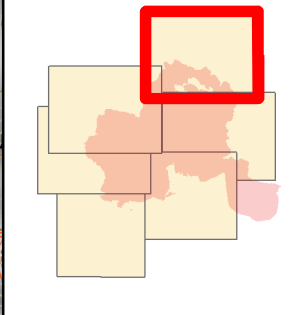


JONES FIRE
BRANCH I
OR-WIF-170191
Repair Status Map
Datum: North American 1983
09/19/2017
Day Shift
Perimeter as of: 09/19/17
Approx: 10,514ac



Repair Status

FirePoint Repair

- No Repair Needed
- Not Applicable
- Completed - Inspected
- In Progress, Completed - Ready for Inspection
- Repair Needed
- Other - See Comments
- Unknown

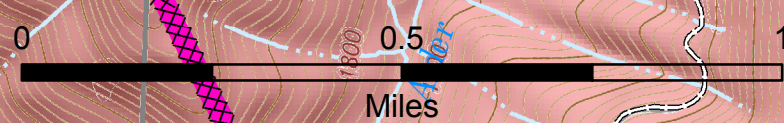
FireLine Repair

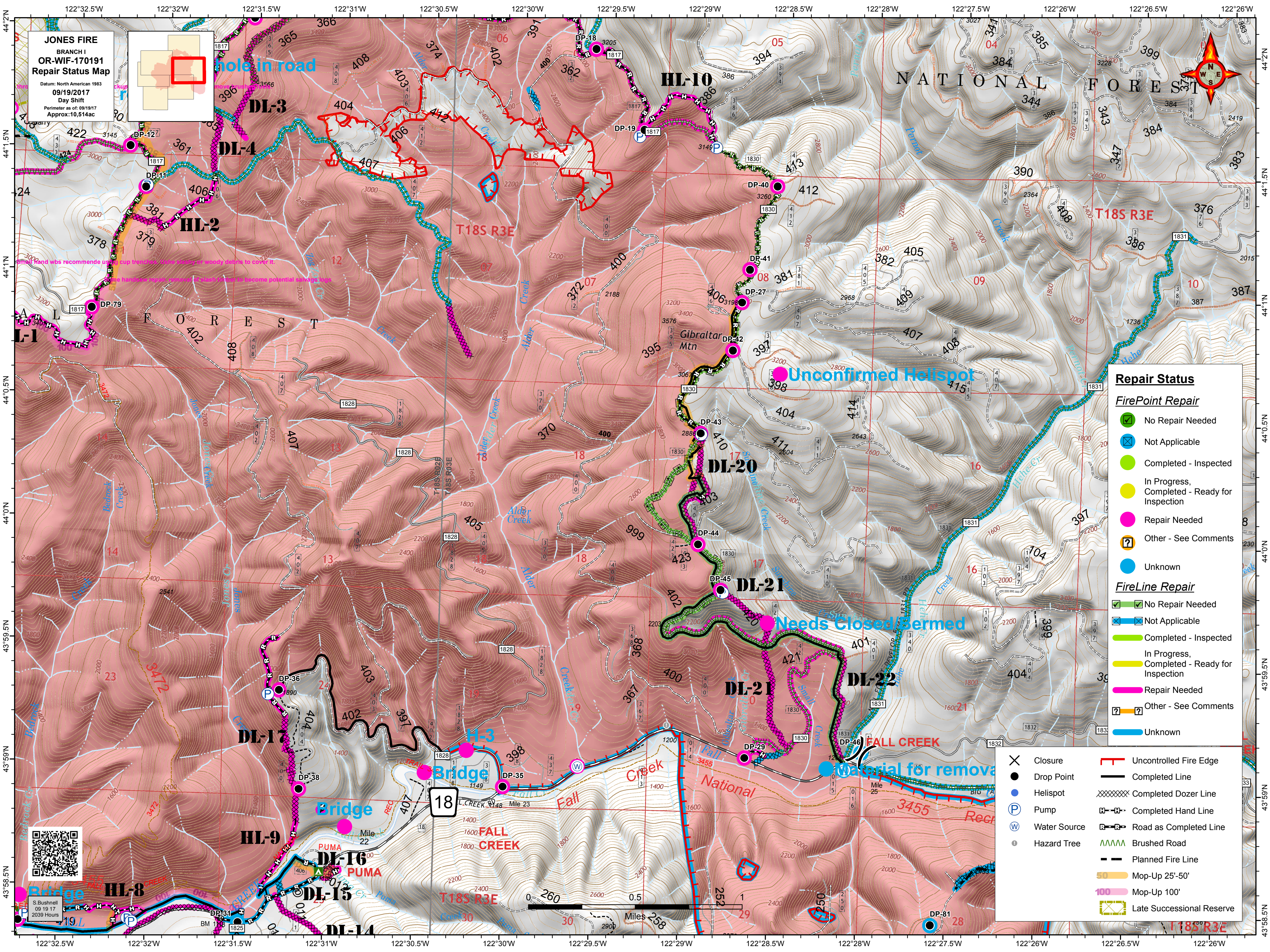
- No Repair Needed
- Not Applicable
- Completed - Inspected
- In Progress, Completed - Ready for Inspection
- Repair Needed
- Other - See Comments
- Unknown

- Dip Site
- Drop Point
- Helispot
- Lookout
- Pump
- Repeater
- Uncontrolled Fire Edge
- Completed Line
- Completed Dozer Line
- Completed Hand Line
- Road as Completed Line
- Brushed Road
- Planned Fire Line
- Mop-Up 25'-50'
- Mop-Up 100'
- Late Successional Reserve


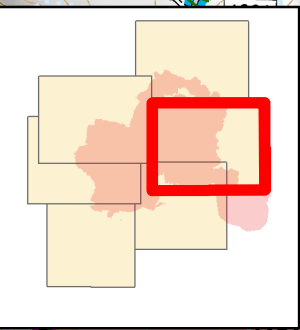


S. Bushnell
09 19 17
2037 Hours



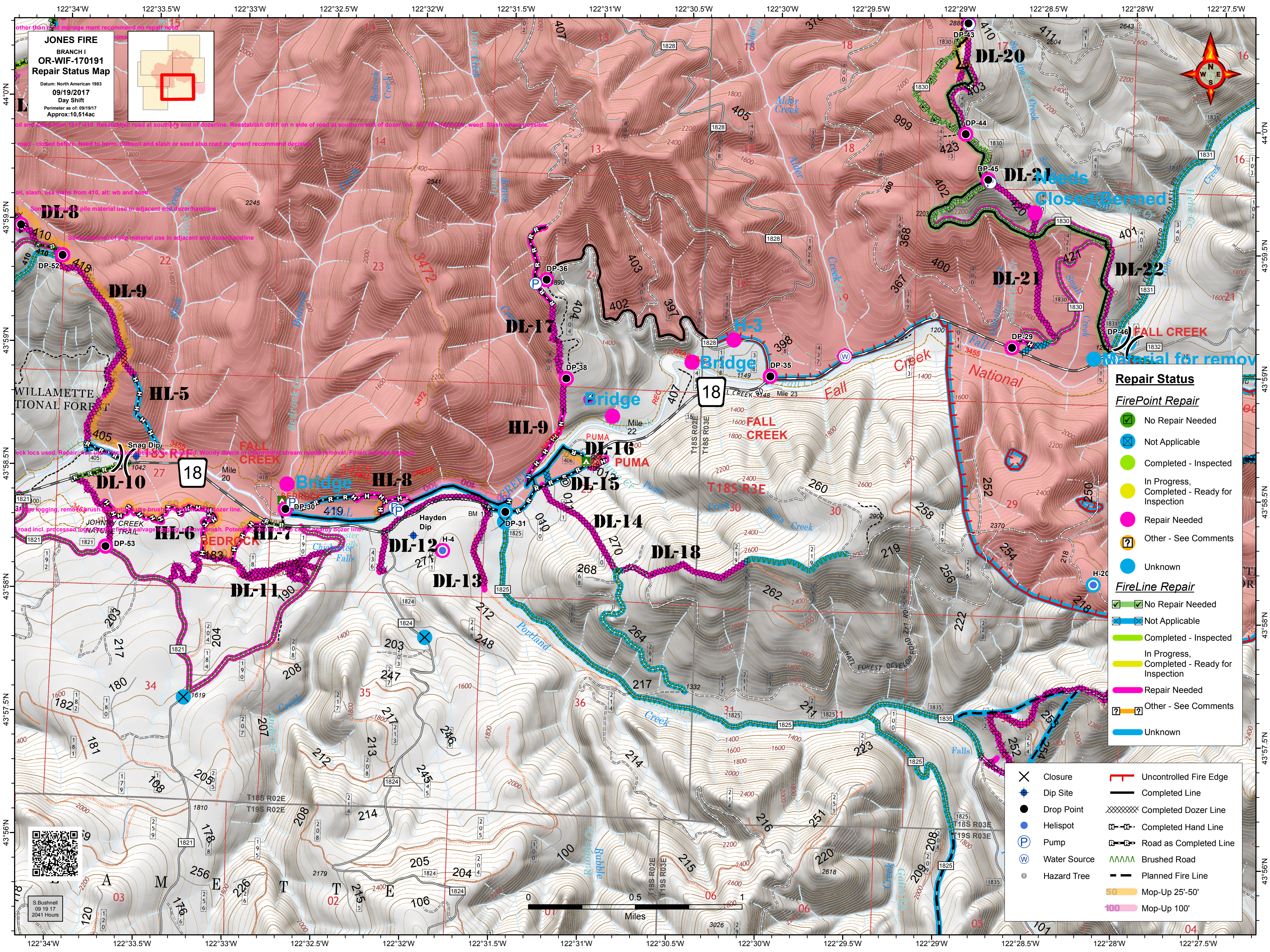


JONES FIRE
BRANCH I
OR-WIF-170191
Repair Status Map
Datum: North American 1983
09/19/2017
Day Shift
Perimeter as of: 09/19/17
Approx: 10,514ac

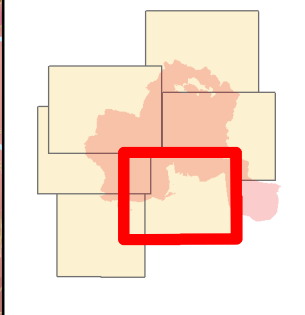


- Repair Status**
- FirePoint Repair**
- ☒ No Repair Needed
 - ☒ Not Applicable
 - ☒ Completed - Inspected
 - ☒ In Progress, Completed - Ready for Inspection
 - ☒ Repair Needed
 - ☒ Other - See Comments
 - ☒ Unknown
- FireLine Repair**
- ☒ No Repair Needed
 - ☒ Not Applicable
 - ☒ Completed - Inspected
 - ☒ In Progress, Completed - Ready for Inspection
 - ☒ Repair Needed
 - ☒ Other - See Comments
 - ☒ Unknown

- ☒ Closure
- ☒ Drop Point
- ☒ Helispot
- ☒ Pump
- ☒ Water Source
- ☒ Hazard Tree
- ☒ Uncontrolled Fire Edge
- ☒ Completed Line
- ☒ Completed Dozer Line
- ☒ Completed Hand Line
- ☒ Road as Completed Line
- ☒ Brushed Road
- ☒ Planned Fire Line
- ☒ Mop-Up 25'-50'
- ☒ Mop-Up 100'
- ☒ Late Successional Reserve



JONES FIRE
BRANCH I
OR-WIF-170191
Repair Status Map
Datum: North American 1983
09/19/2017
Day Shift
Perimeter as of: 09/19/17
Approx: 10,514ac



Repair Status

FirePoint Repair

- No Repair Needed
- Not Applicable
- Completed - Inspected
- In Progress, Completed - Ready for Inspection
- Repair Needed
- Other - See Comments
- Unknown

FireLine Repair

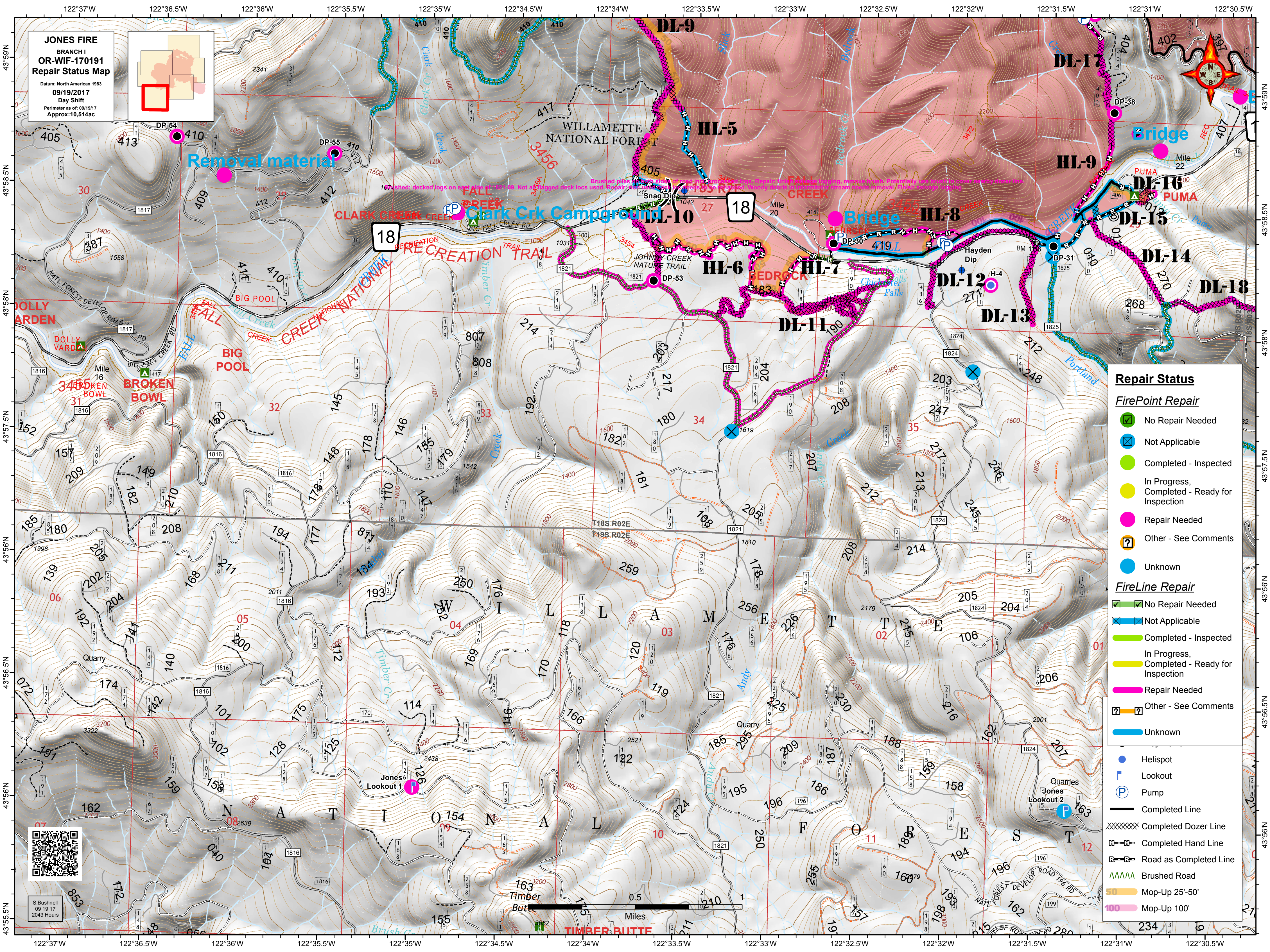
- No Repair Needed
- Not Applicable
- Completed - Inspected
- In Progress, Completed - Ready for Inspection
- Repair Needed
- Other - See Comments
- Unknown

- Closure
- Dip Site
- Drop Point
- Helispot
- Pump
- Water Source
- Hazard Tree
- Uncontrolled Fire Edge
- Completed Line
- Completed Dozer Line
- Completed Hand Line
- Road as Completed Line
- Brushed Road
- Planned Fire Line
- Mop-Up 25'-50'
- Mop-Up 100'



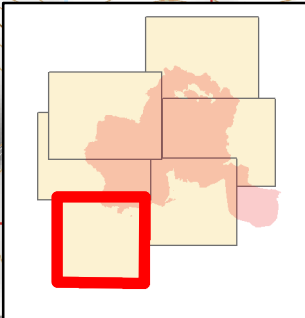
S. Bushnell
09/19/17
2041 Hours





JONES FIRE
BRANCH I
OR-WIF-170191
Repair Status Map

Datum: North American 1983
09/19/2017
Day Shift
Perimeter as of: 09/19/17
Approx: 10,514ac



Repair Status

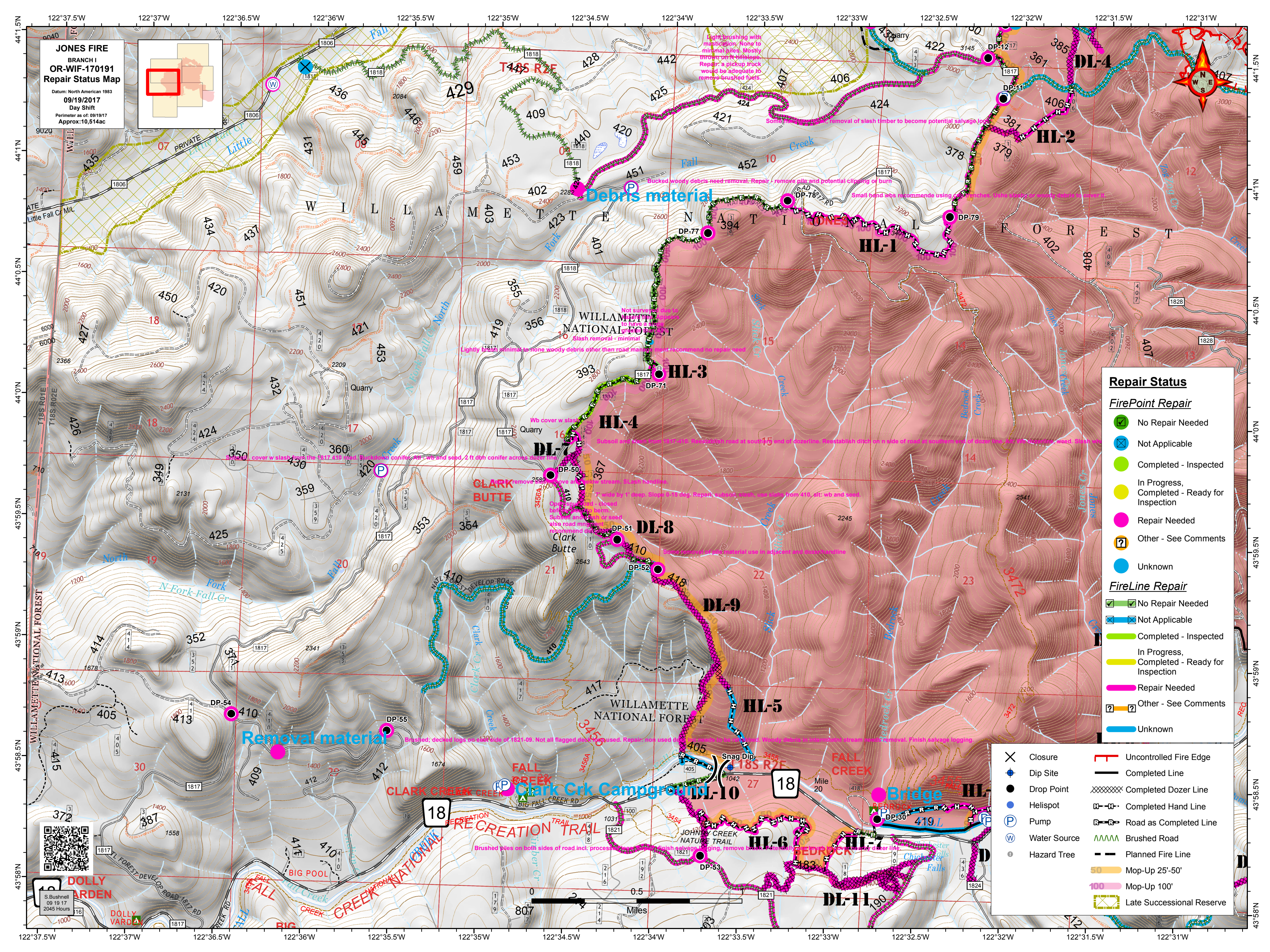
FirePoint Repair

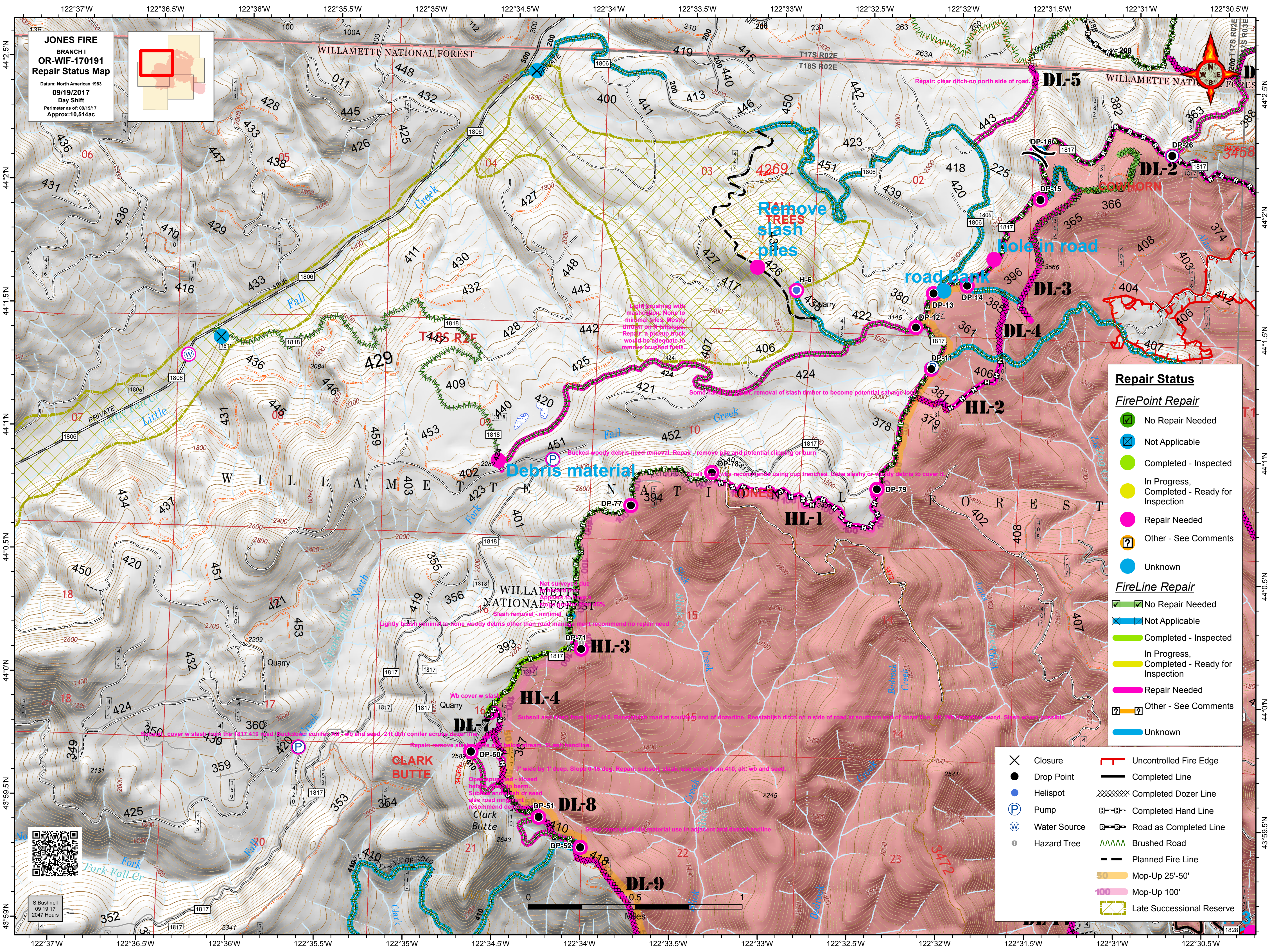
- No Repair Needed
- Not Applicable
- Completed - Inspected
- In Progress, Completed - Ready for Inspection
- Repair Needed
- Other - See Comments
- Unknown

FireLine Repair

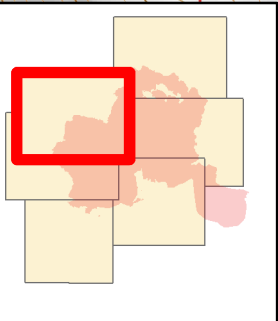
- No Repair Needed
- Not Applicable
- Completed - Inspected
- In Progress, Completed - Ready for Inspection
- Repair Needed
- Other - See Comments
- Unknown

- Helispot
- Lookout
- Pump
- Completed Line
- Completed Dozer Line
- Completed Hand Line
- Road as Completed Line
- Brushed Road
- Mop-Up 25'-50'
- Mop-Up 100'





JONES FIRE
BRANCH I
OR-WIF-170191
Repair Status Map
Datum: North American 1983
09/19/2017
Day Shift
Perimeter as of: 09/19/17
Approx: 10,514ac



Repair Status

FirePoint Repair

- No Repair Needed
- Not Applicable
- Completed - Inspected
- In Progress, Completed - Ready for Inspection
- Repair Needed
- Other - See Comments
- Unknown

FireLine Repair

- No Repair Needed
- Not Applicable
- Completed - Inspected
- In Progress, Completed - Ready for Inspection
- Repair Needed
- Other - See Comments
- Unknown

- | | |
|--------------|---------------------------|
| Closure | Uncontrolled Fire Edge |
| Drop Point | Completed Line |
| Helispot | Completed Dozer Line |
| Pump | Completed Hand Line |
| Water Source | Road as Completed Line |
| Hazard Tree | Brushed Road |
| | Planned Fire Line |
| | Mop-Up 25'-50' |
| | Mop-Up 100' |
| | Late Successional Reserve |



S. Bushnell
09/19/17
2047 Hours

