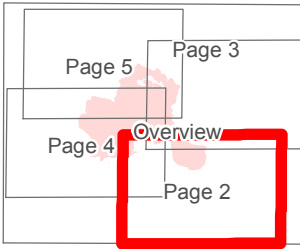
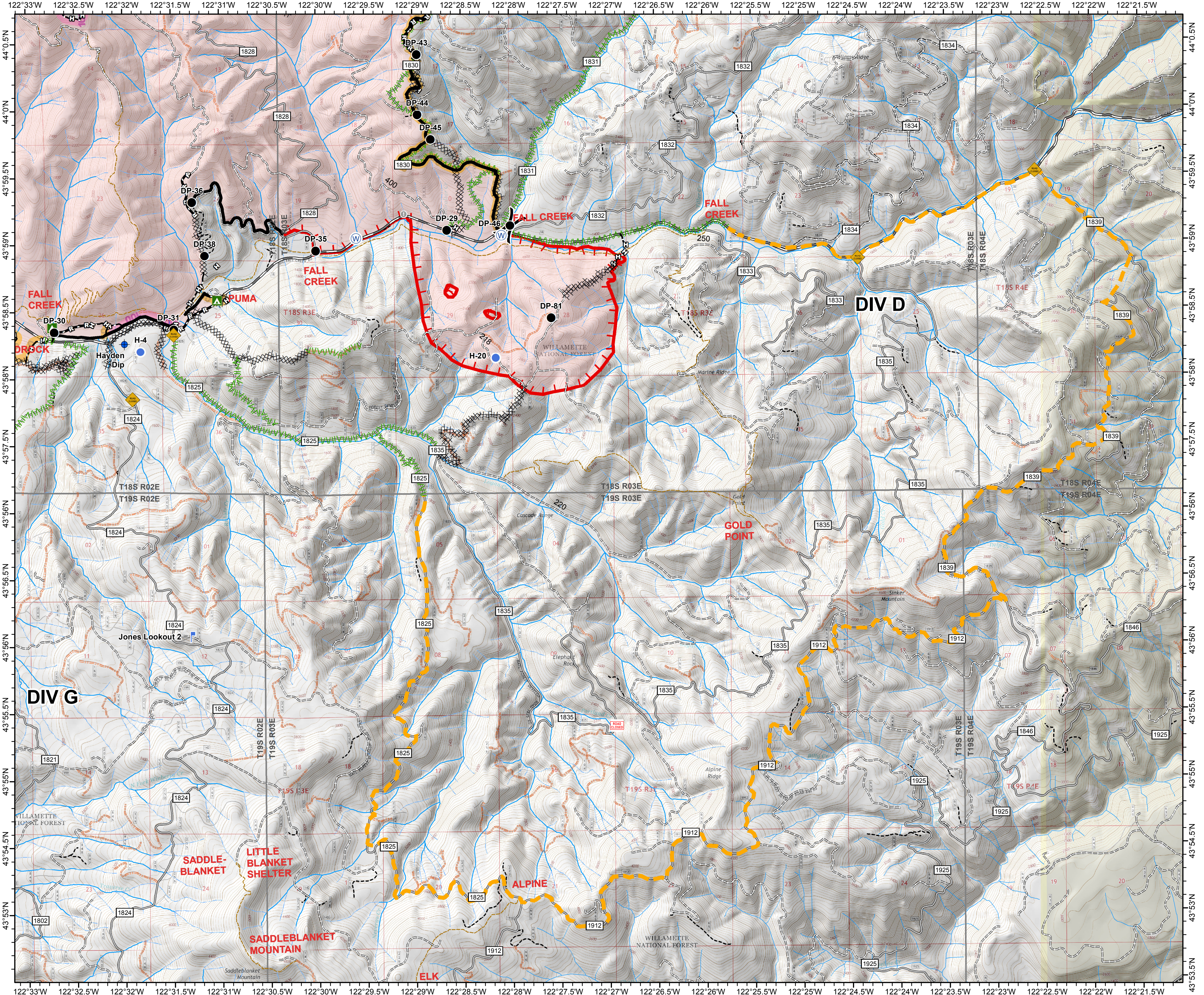
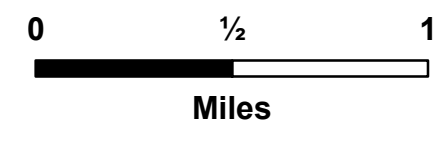


**JONES FIRE
OR-WIF-170191
IAP**

Datum: North American 1983
09/20/2017
Day Shift
Perimeter as of: 09/17/17 @ 2329
Approx: 10,514 ac

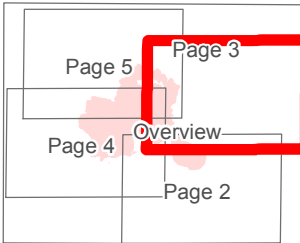


- Dip Site
- Drop Point
- Helispot
- Lookout
- Road Closure (Fire Traffic Only)
- Water Source
- Hazard Tree
- Uncontrolled Fire Edge
- Completed Line
- Completed Dozer Line
- Completed Hand Line
- Road as Completed Line
- Brushed Road
- Planned Fire Line
- SlideFS1835
- Mop-Up 25'-50'
- Mop-Up 100'

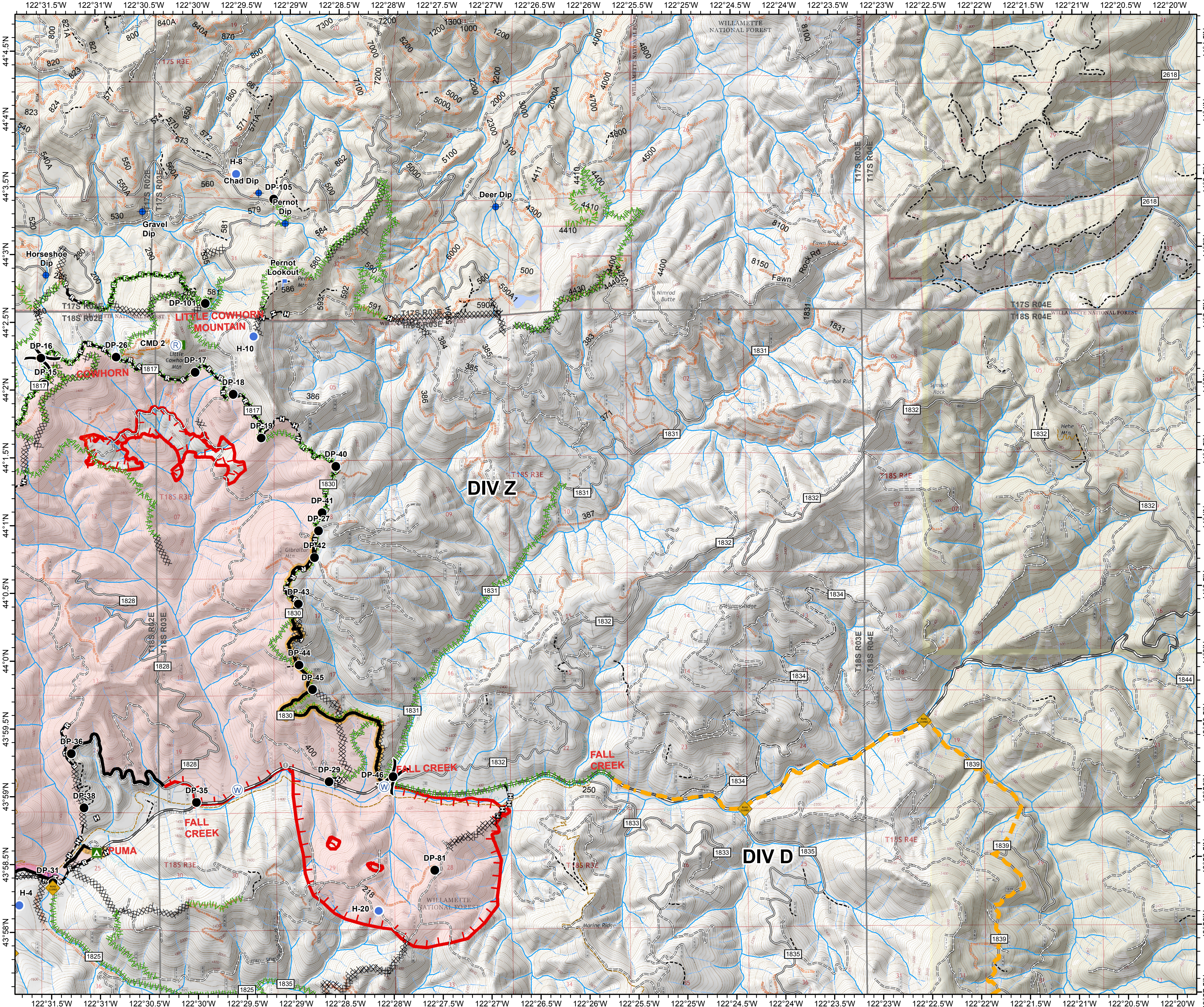
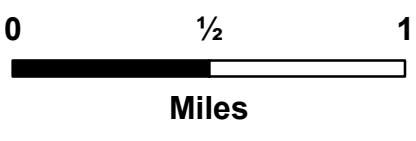


**JONES FIRE
OR-WIF-170191
IAP**

Datum: North American 1983
09/20/2017
Day Shift
Perimeter as of: 09/17/17 @ 2329
Approx: 10,514 ac

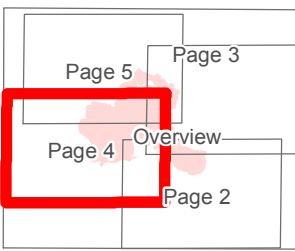


- Dip Site
- Drop Point
- Helispot
- Lookout
- Repeater
- Road Closure (Fire Traffic Only)
- Water Source
- Hazard Tree
- Uncontrolled Fire Edge
- Completed Line
- Completed Dozer Line
- Completed Hand Line
- Road as Completed Line
- Brushed Road
- Planned Fire Line
- Mop-Up 25'-50'
- Mop-Up 100'



JONES FIRE OR-WIF-170191 IAP

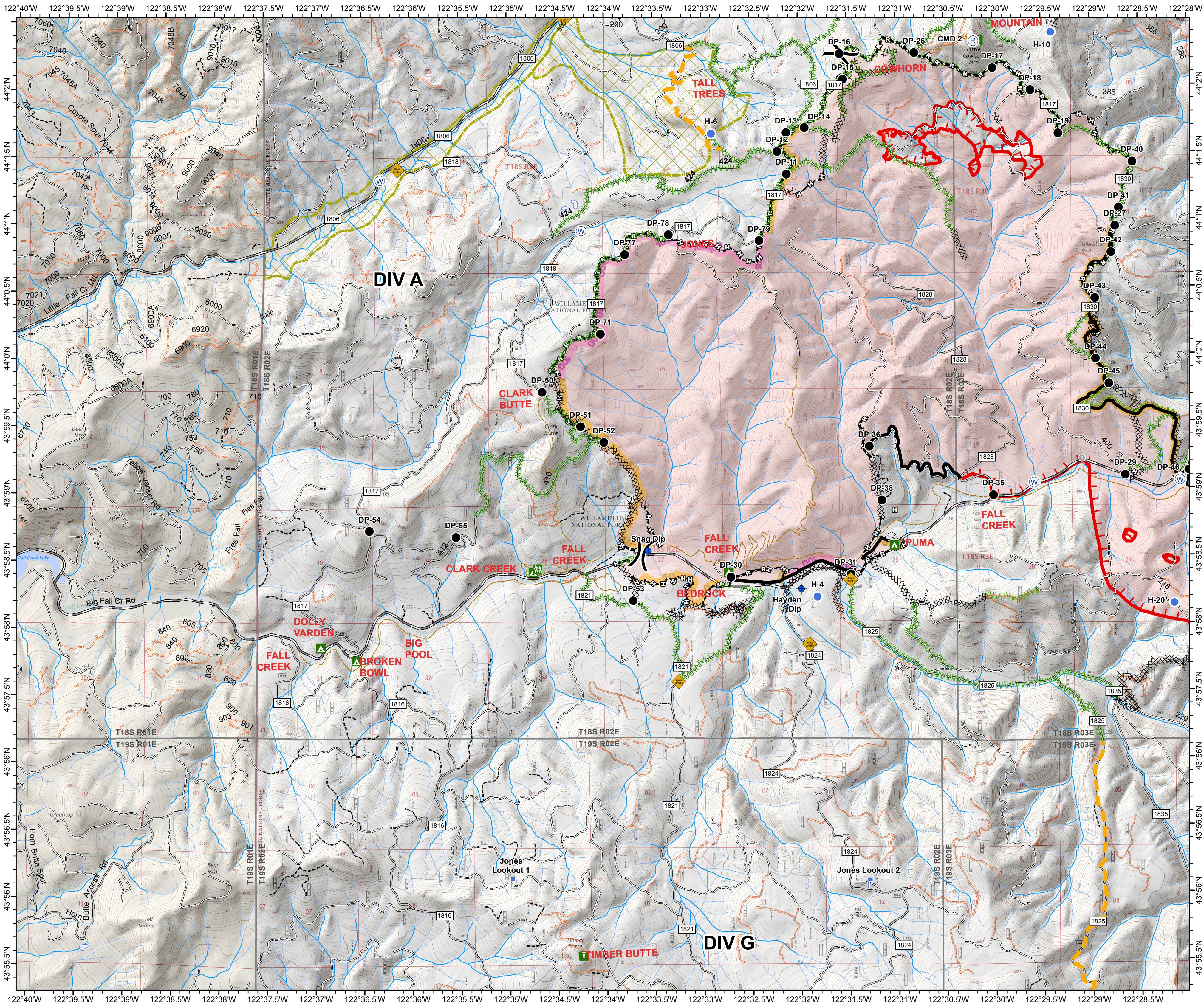
Datum: North American 1983
09/20/2017
Day Shift
Perimeter as of: 09/17/17 @ 2329
Approx: 10,514 ac



- Dip Site
- Drop Point
- Helispot
- Lookout
- Repeater
- Road Closure (Fire Traffic Only)
- Water Source
- Hazard Tree
- Late Successional Reserve
- Uncontrolled Fire Edge
- Completed Line
- Completed Dozer Line
- Completed Hand Line
- Road as Completed Line
- Brushed Road
- Planned Fire Line
- Mop-Up 25'-50'
- Mop-Up 100'



0 1/2 1
Miles



JONES FIRE OR-WIF-170191 IAP

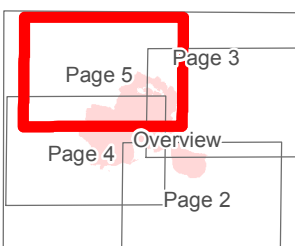
Datum: North American 1983

09/20/2017

Day Shift

Perimeter as of: 09/17/17 @ 2329

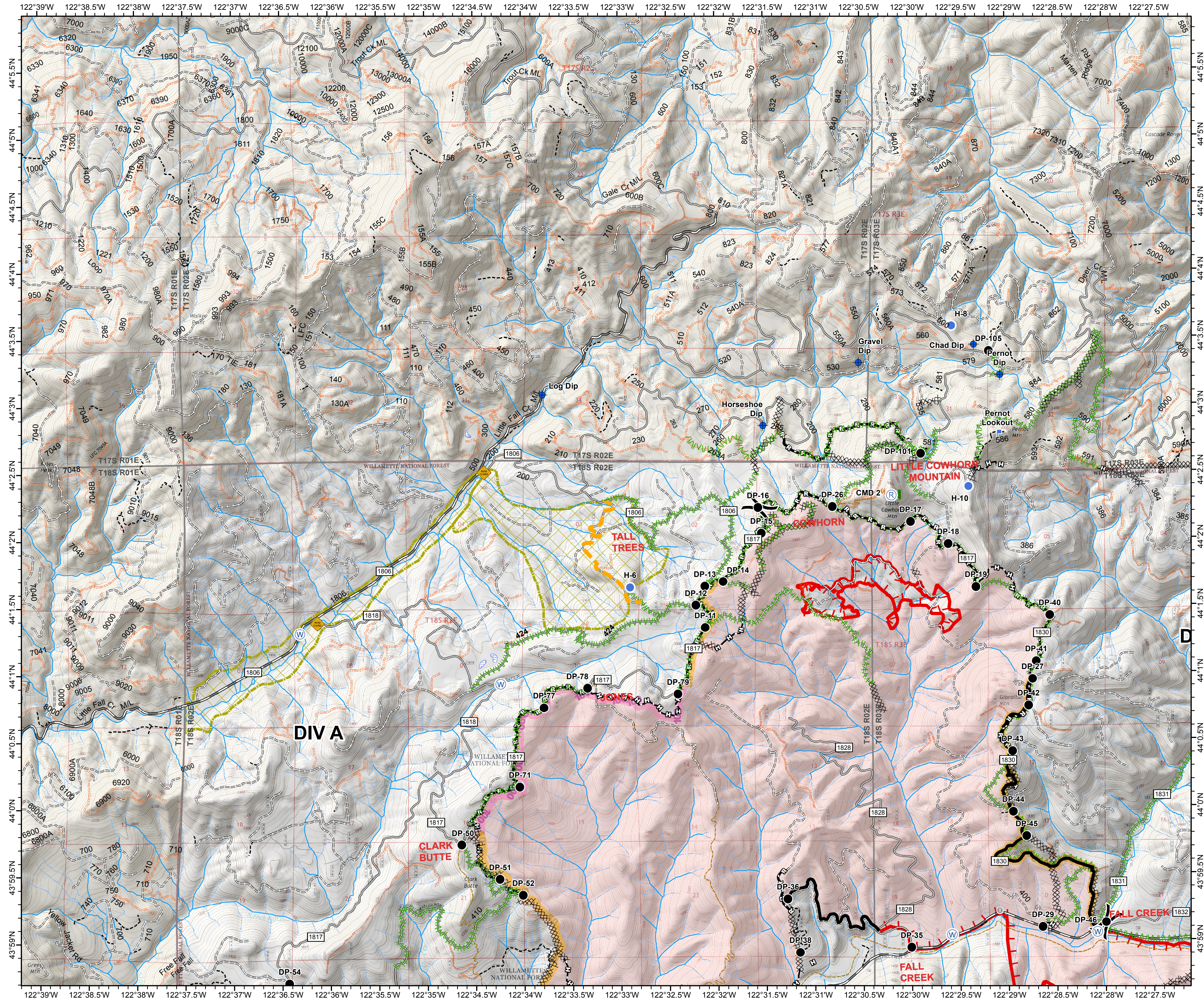
Approx: 10,514 ac



- Dip Site
- Drop Point
- Helispot
- Lookout
- Repeater
- Road Closure (Fire Traffic Only)
- Water Source
- Hazard Tree
- Late Successional Reserve
- Uncontrolled Fire Edge
- Completed Line
- Completed Dozer Line
- Completed Hand Line
- Road as Completed Line
- Brushed Road
- Planned Fire Line
- Mop-Up 25'-50'
- Mop-Up 100'



0 1/2 1
Miles



JONES FIRE OR-WIF-170191 IAP

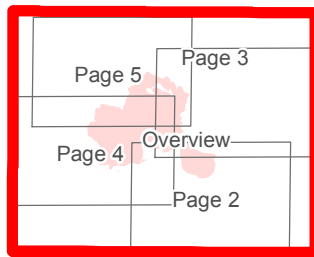
Datum: North American 1983

09/20/2017

Day Shift

Perimeter as of: 09/17/17 @ 2329

Approx: 10,514 ac



- Dip Site
- Drop Point
- Helispot
- Lookout
- Repeater
- Road Closure (Fire Traffic Only)
- Water Source
- Hazard Tree
- Late Successional Reserve
- Uncontrolled Fire Edge
- Completed Line
- Completed Dozer Line
- Completed Hand Line
- Road as Completed Line
- Brushed Road
- Planned Fire Line
- SlideFS1835
- Mop-Up 25'-50'
- Mop-Up 100'



0 1/2 1 2
Miles

