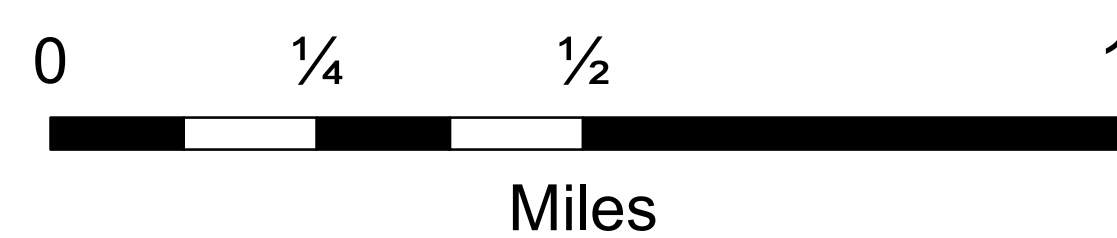
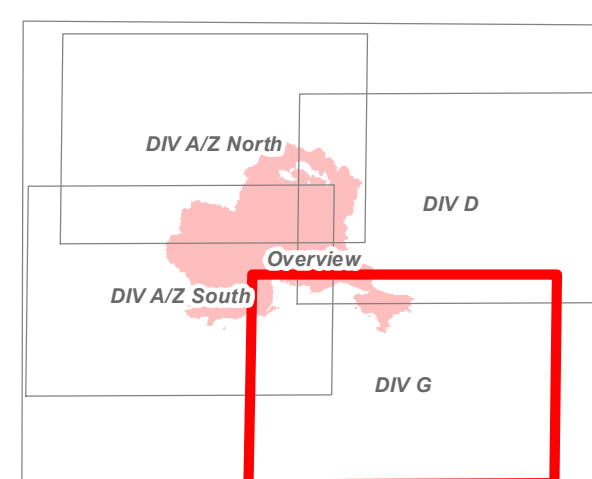


JONES FIRE  
OR-WIF-170191  
Rehab Map

DIV G  
Datum: North American 1983  
Day Operational Period  
September 17, 2017

GIS Acres 9,833  
9/15/2017 2329



Repair Status

FirePoint  
Repair


- Repair Needed
- Unknown

FireLine  
Repair

- Repair Needed
- Unknown

- Division Break
- Drop Point
- Helispot

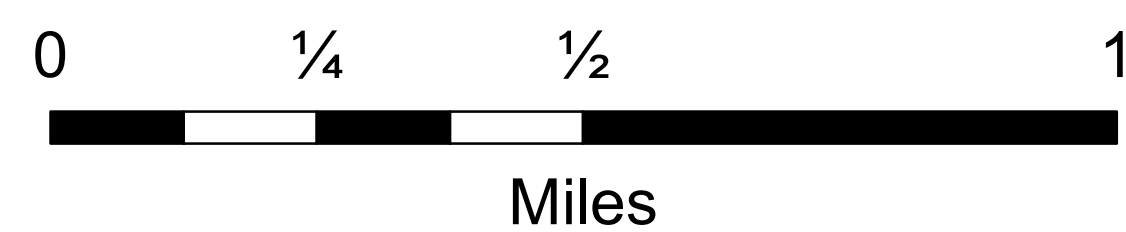
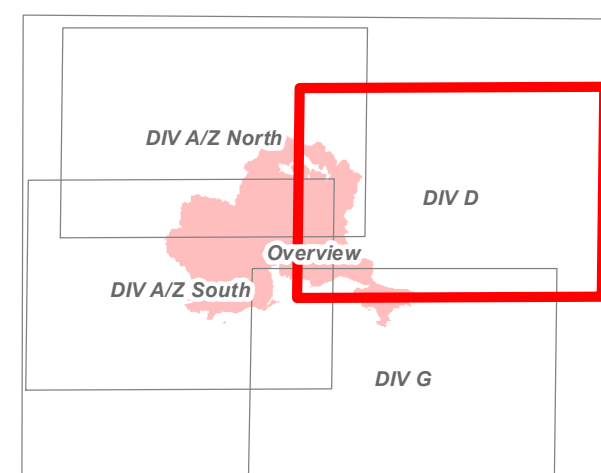
- Pump
- Water Source



M. Landis  
09 16 17  
2107 Hours




**GIS Acres 9,833**  
**9/15/2017 2329**



Repair Needed

Unknown

- |    |                |   |              |
|----|----------------|---|--------------|
| )( | Division Break | P | Pump         |
| ●  | Drop Point     | W | Water Source |
| ●  | Helispot       |   |              |


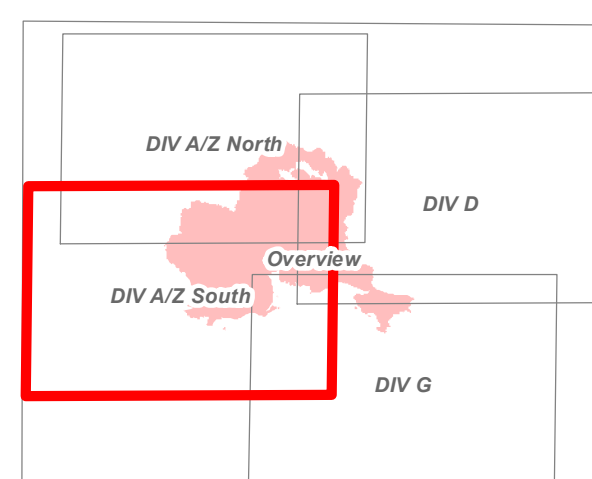




JONES FIRE  
OR-WIF-170191  
Rehab Map

DIV A/Z South  
Datum: North American 1983  
Day Operational Period  
September 17, 2017

GIS Acres 9,833  
9/15/2017 2329



Repair Status

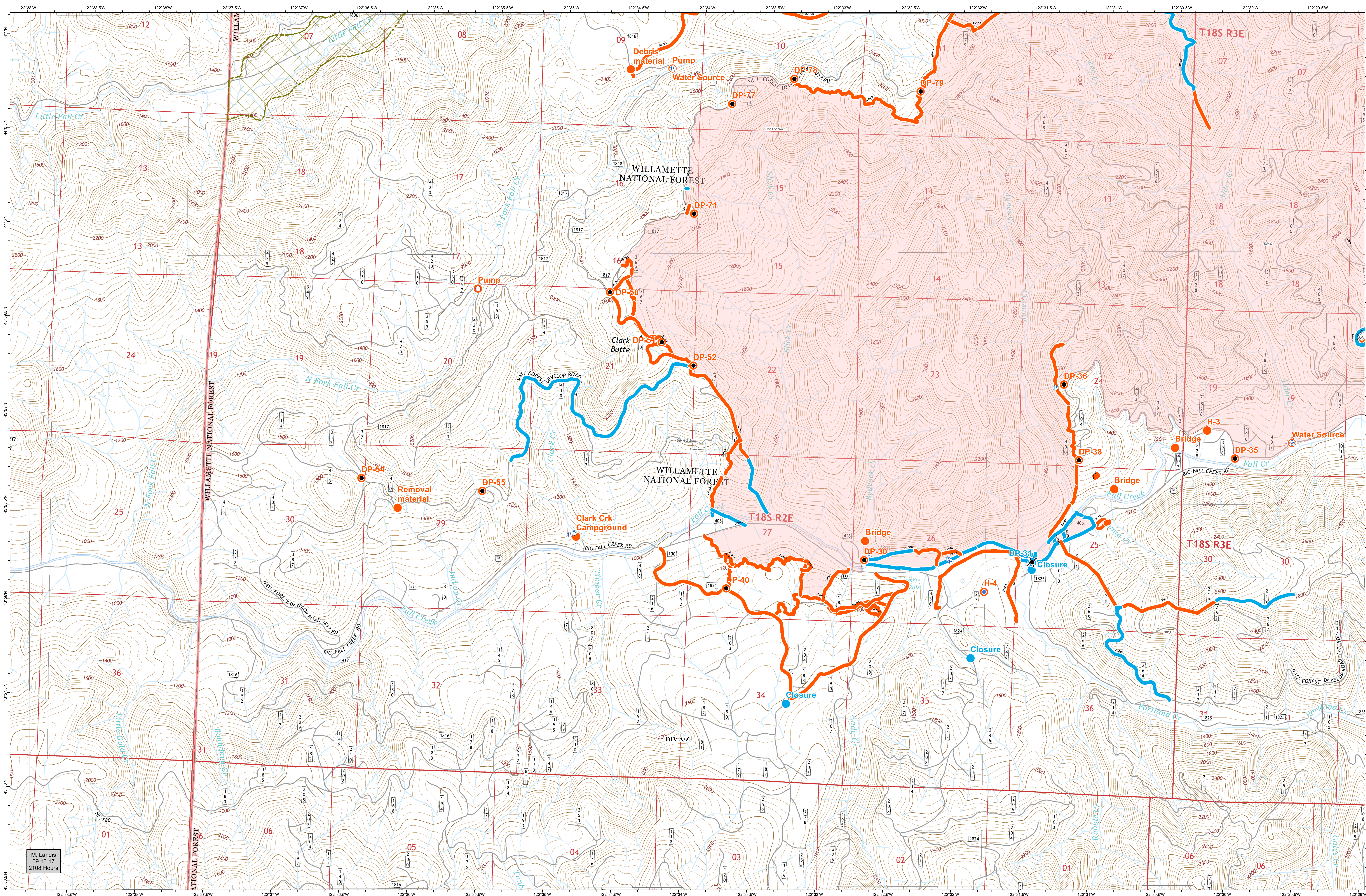
FirePoint  
Repair

- Repair Needed
- Unknown

FireLine  
Repair

- Repair Needed
- Unknown

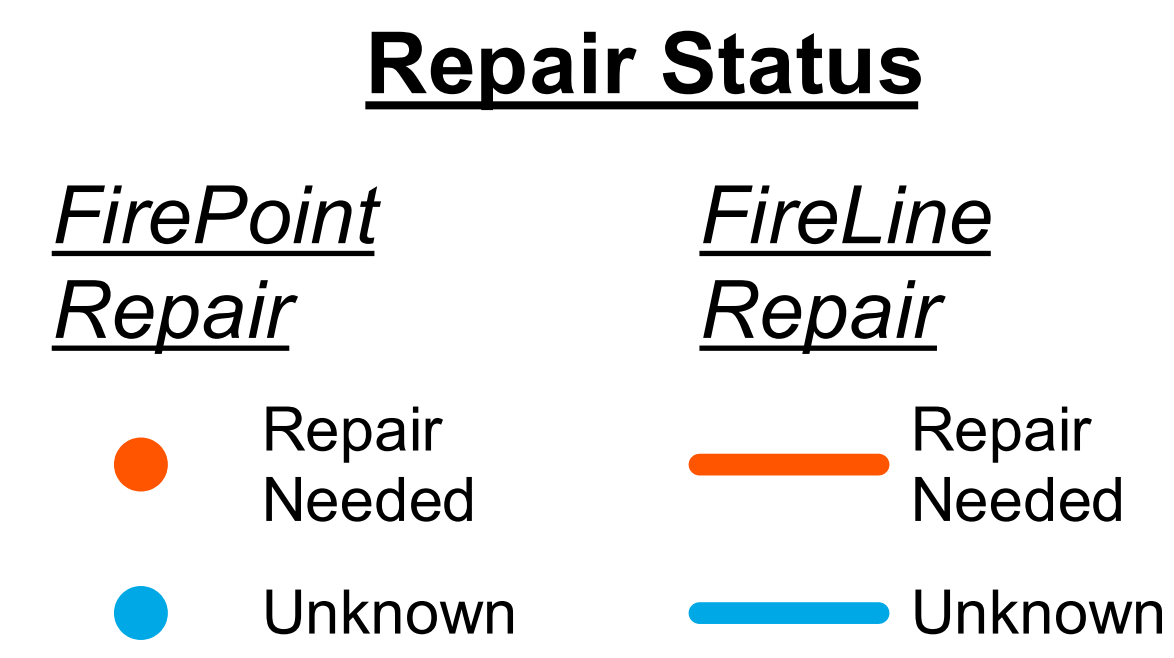
- ( ) Division Break
- Drop Point
- Helispot
- Pump
- Water Source
- Late Successional Reserve




M. Landis  
09 16 17  
2108 Hours



GIS Acres 9,833  
9/15/2017 2329

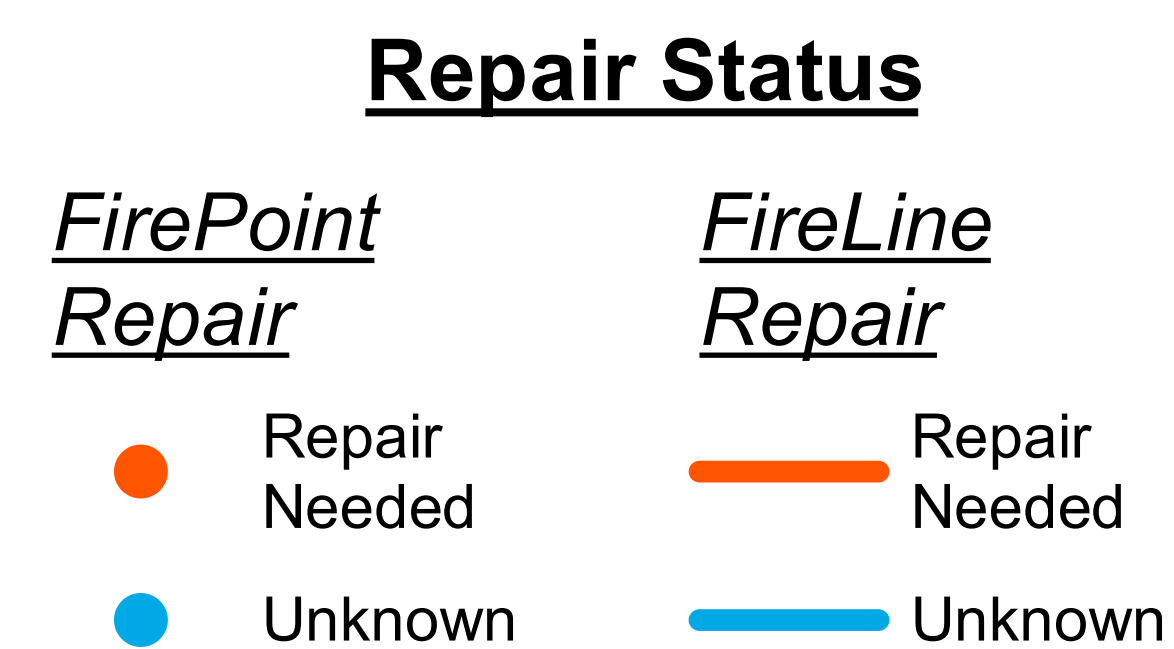


- 






**GIS Acres 9,833**



- 



M. Landis  
09 16 17  
2109 Hours