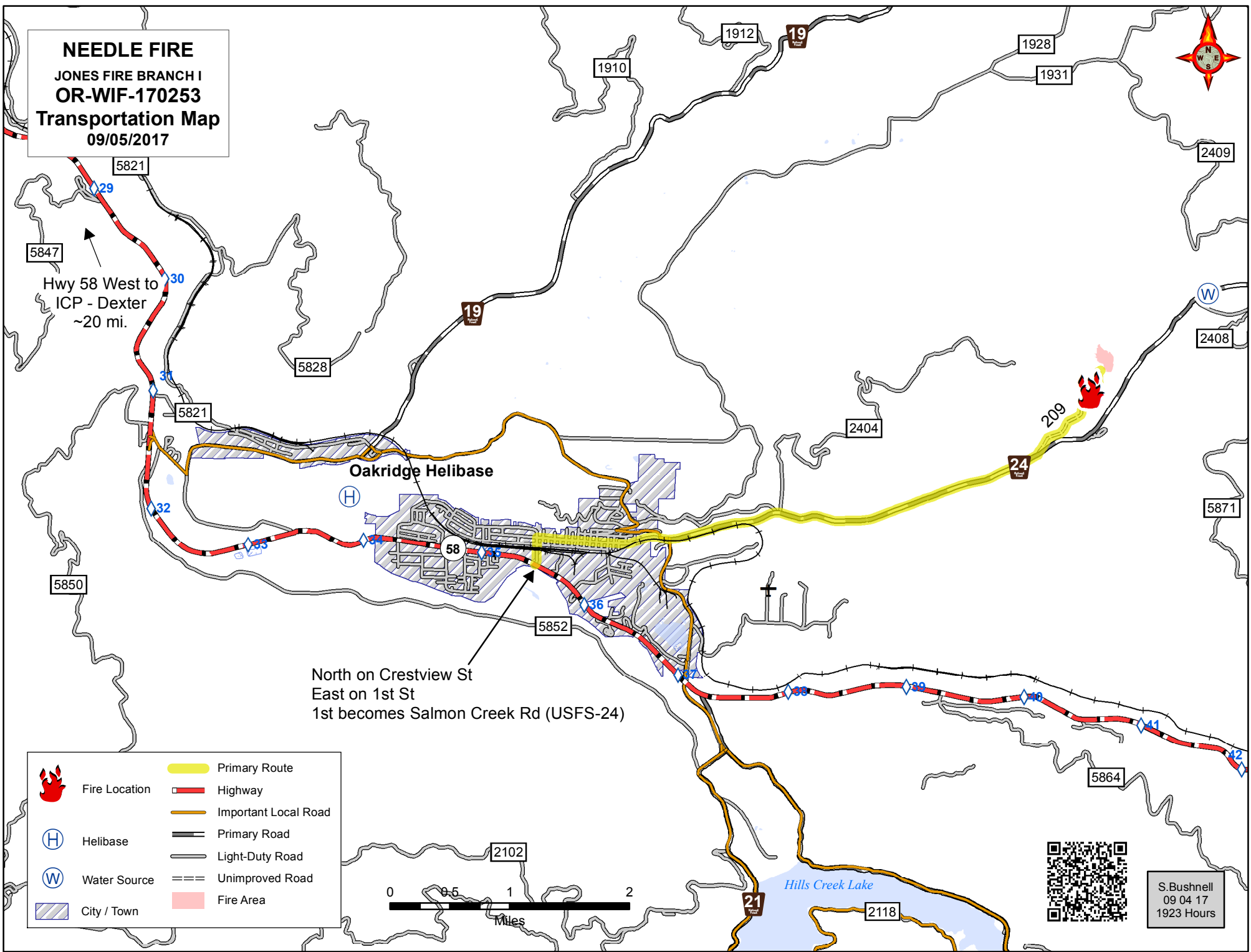













**NEEDLE FIRE**  
JONES FIRE BRANCH I  
**OR-WIF-170253**  
**Transportation Map**  
09/05/2017



Hwy 58 West to  
ICP - Dexter  
~20 mi.

Oakridge Helibase

North on Crestview St  
East on 1st St  
1st becomes Salmon Creek Rd (USFS-24)

- |   |               |   |                      |
|---|---------------|---|----------------------|
|  | Fire Location |  | Primary Route        |
|  | Helibase      |  | Highway              |
|  | Water Source  |  | Important Local Road |
|  | City / Town   |  | Primary Road         |
|   |               |  | Light-Duty Road      |
|   |               |  | Unimproved Road      |
|   |               |  | Fire Area            |

0 0.5 1 2  
Miles



S. Bushnell  
09 04 17  
1923 Hours