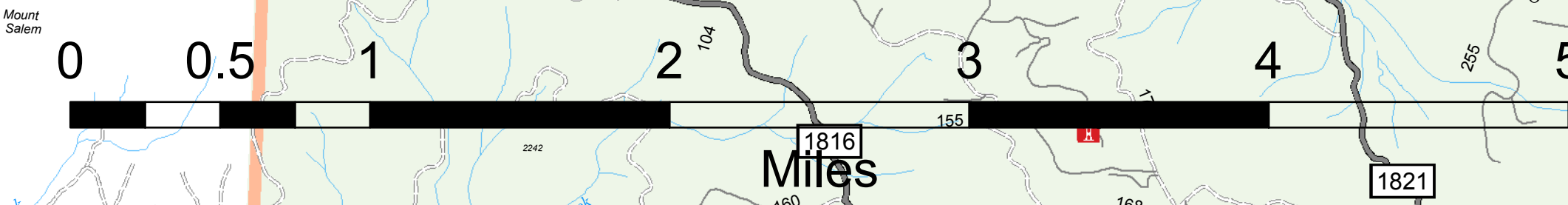
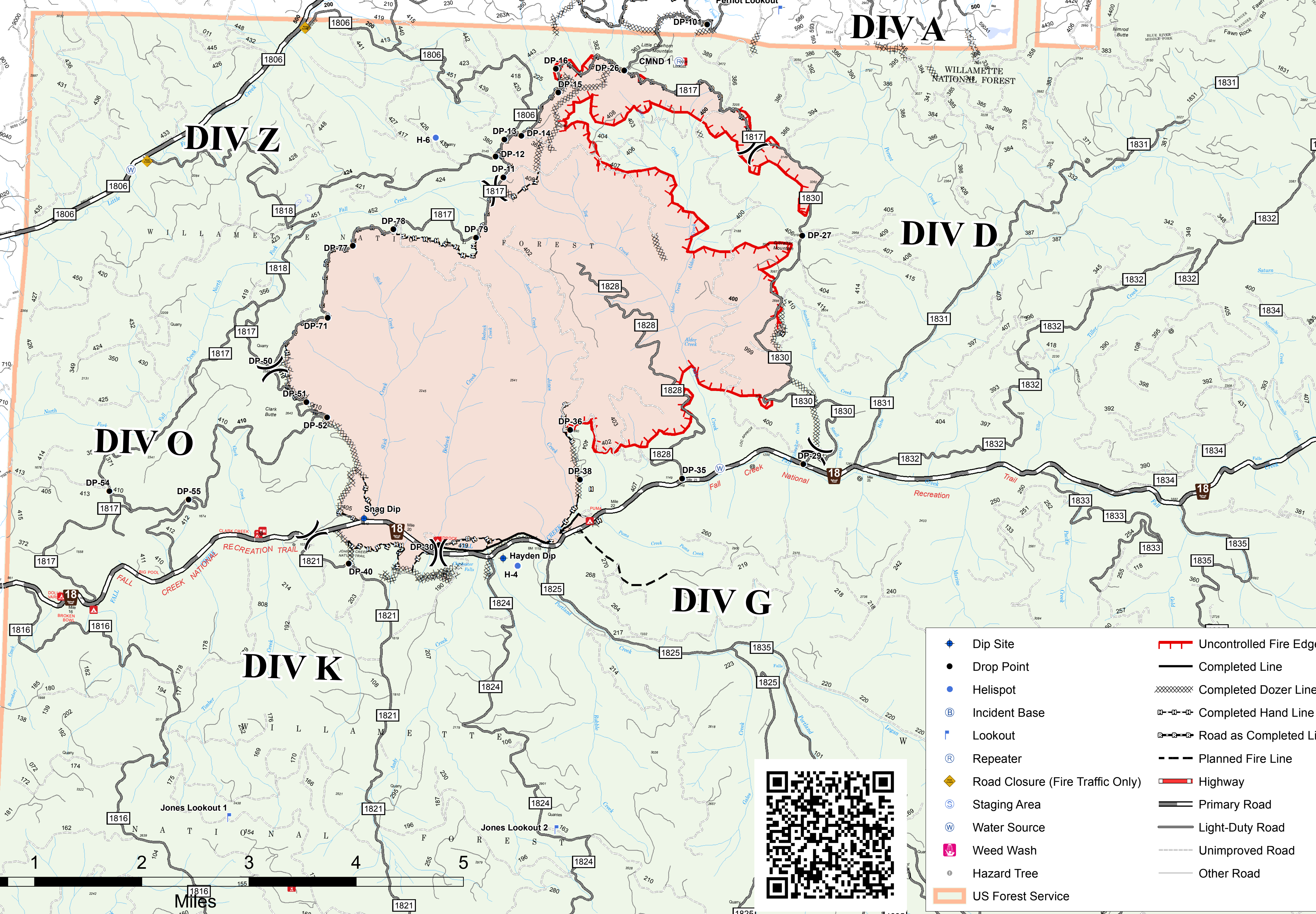
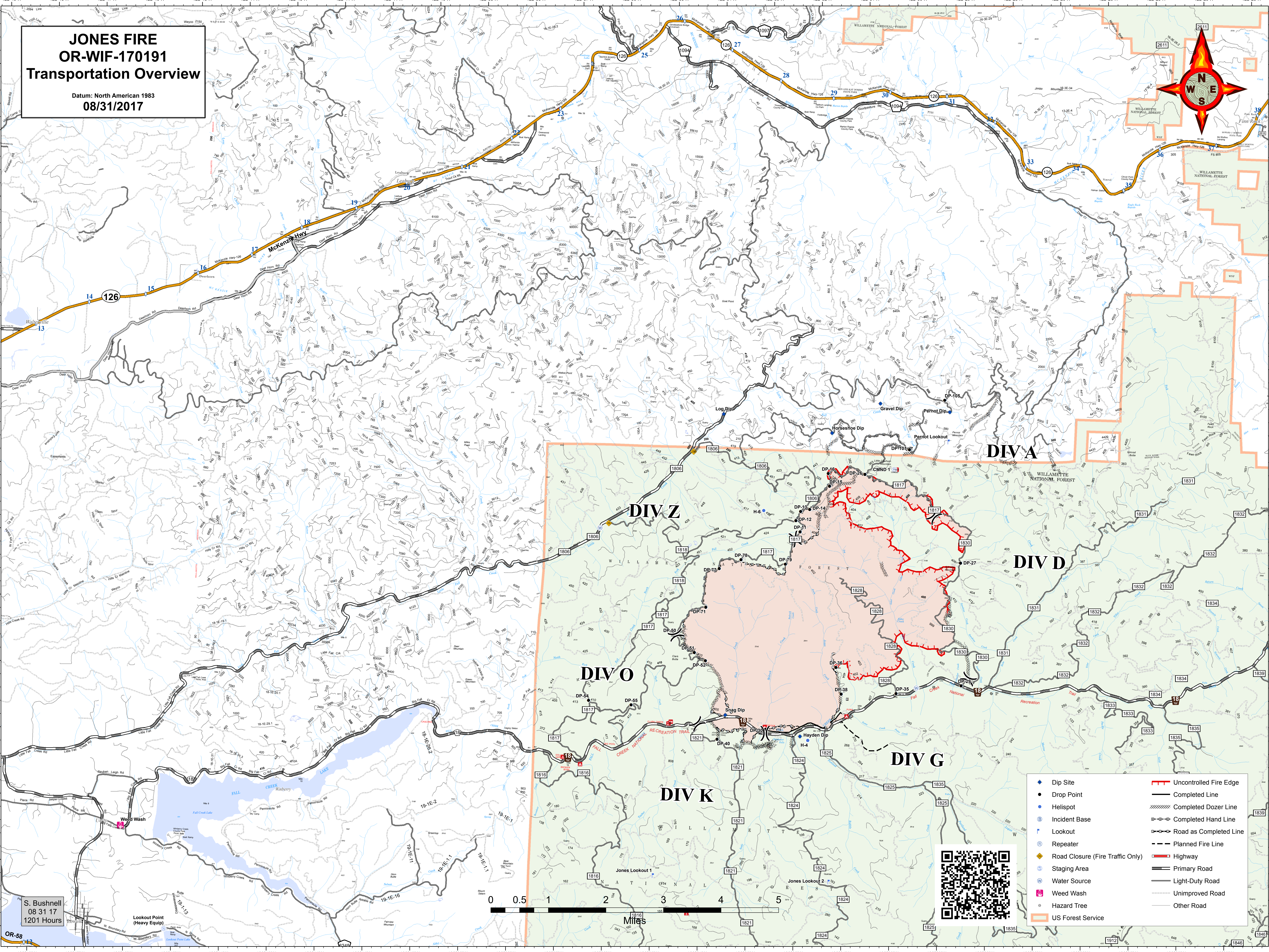
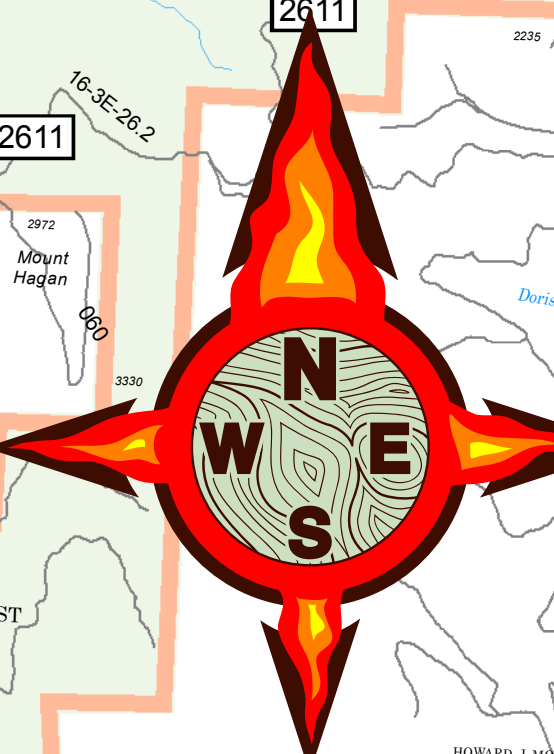


**JONES FIRE**  
**OR-WIF-170191**  
**Transportation Overview**

Datum: North American 1983  
**08/31/2017**



- Dip Site
  - Drop Point
  - Helispot
  - Incident Base
  - Lookout
  - Repeater
  - Road Closure (Fire Traffic Only)
  - Staging Area
  - Water Source
  - Weed Wash
  - Hazard Tree
  - US Forest Service
- Uncontrolled Fire Edge
  - Completed Line
  - Completed Dozer Line
  - Completed Hand Line
  - Road as Completed Line
  - Planned Fire Line
  - Highway
  - Primary Road
  - Light-Duty Road
  - Unimproved Road
  - Other Road

S. Bushnell  
08 31 17  
1201 Hours

Lookout Point  
(Heavy Equip)