

JONES FIRE OR-WIF-170191 Transportation Overview

Datum: North American 1983
08/31/2017



DIVA













DIV Z

DIV D

DIV 0

DIV K

DIV G

- | | | | |
|---|----------------------------------|---|------------------------|
|  | Dip Site |  | Uncontrolled Fire Edge |
|  | Drop Point |  | Completed Line |
|  | Helispot |  | Completed Dozer Line |
|  | Incident Base |  | Completed Hand Line |
|  | Lookout |  | Road as Completed Line |
|  | Repeater |  | Planned Fire Line |
|  | Road Closure (Fire Traffic Only) |  | Highway |
|  | Spot Fire |  | Primary Road |
|  | Staging Area |  | Light-Duty Road |
|  | Water Source |  | Unimproved Road |
|  | Weed Wash |  | Other Road |
|  | Hazard Tree | | |
|  | US Forest Service | | |



S. Bushnell
08 30 17
2313 Hours

**Lookout Point
(Heavy Equip)**