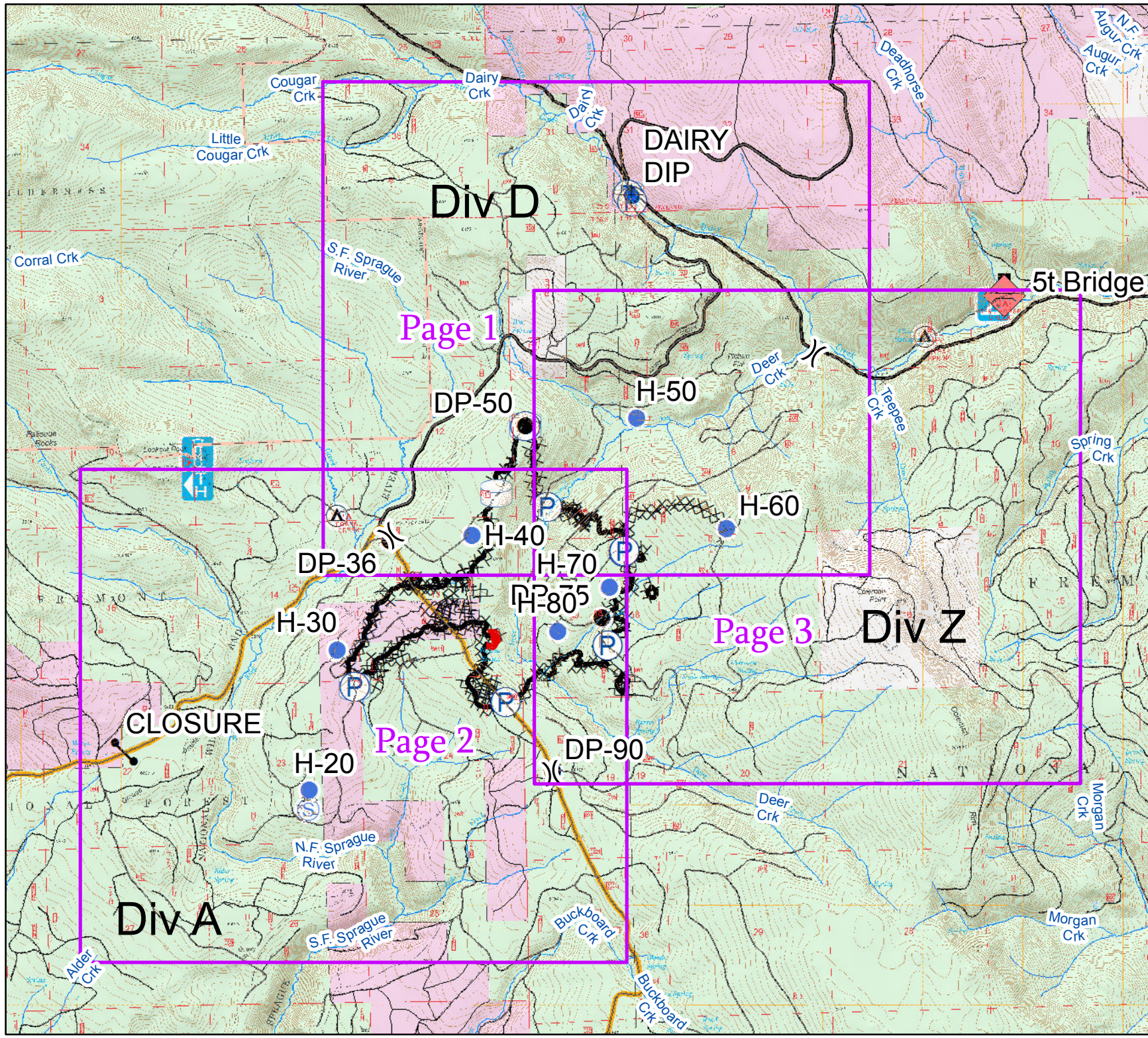
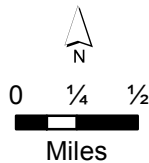


Jade Creek Fire  
OR-982S-000591  
IAP Map  
782 Acres  
September 6, 2017

- (X) Division Break
- ⊕ Dip Site
- Drop Point
- Gate
- Helispot
- (P) Pump
- (S) Staging Area
- ⊞ Water Tank
- Uncontrolled Fire Edge
- Completed Line
- XXXX Completed Dozer Line
- H - Completed Hand Line
- R - Road as Completed Line
- Ownership
  - Fremont NF
  - US Timber
  - Private





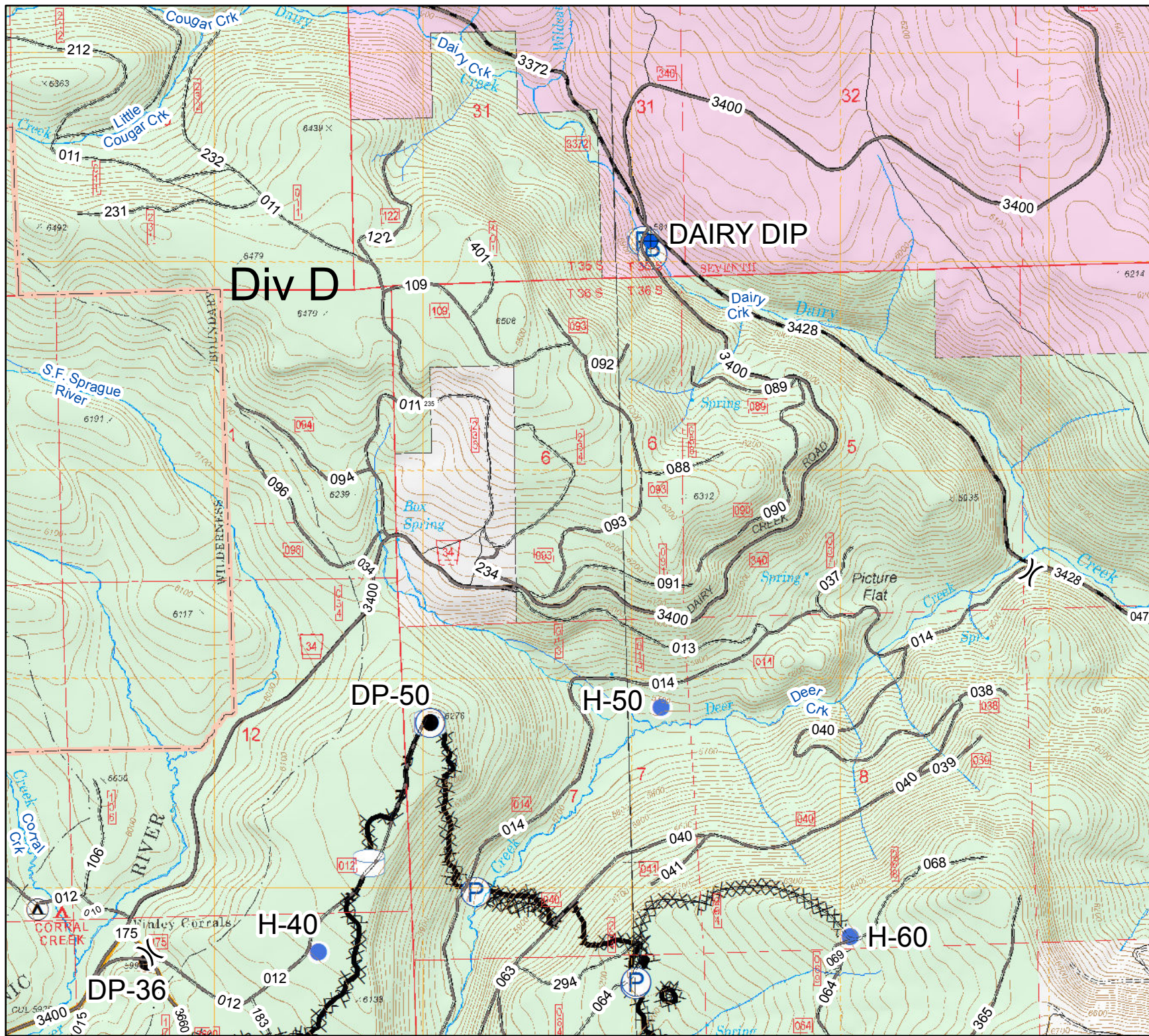
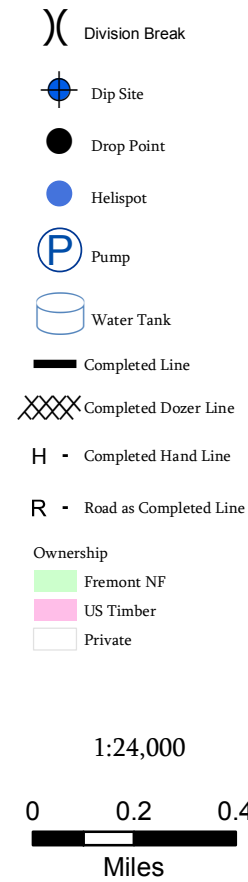
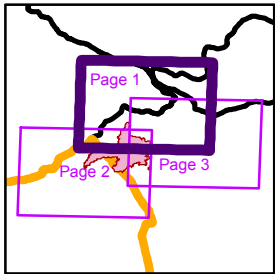
Jade Creek Fire  
OR-982S-000591

IAP Map

782 Acres

September 6, 2017

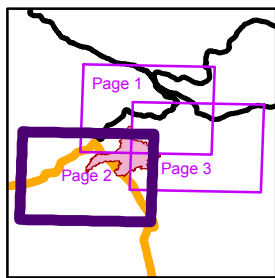
Page 1 of 3



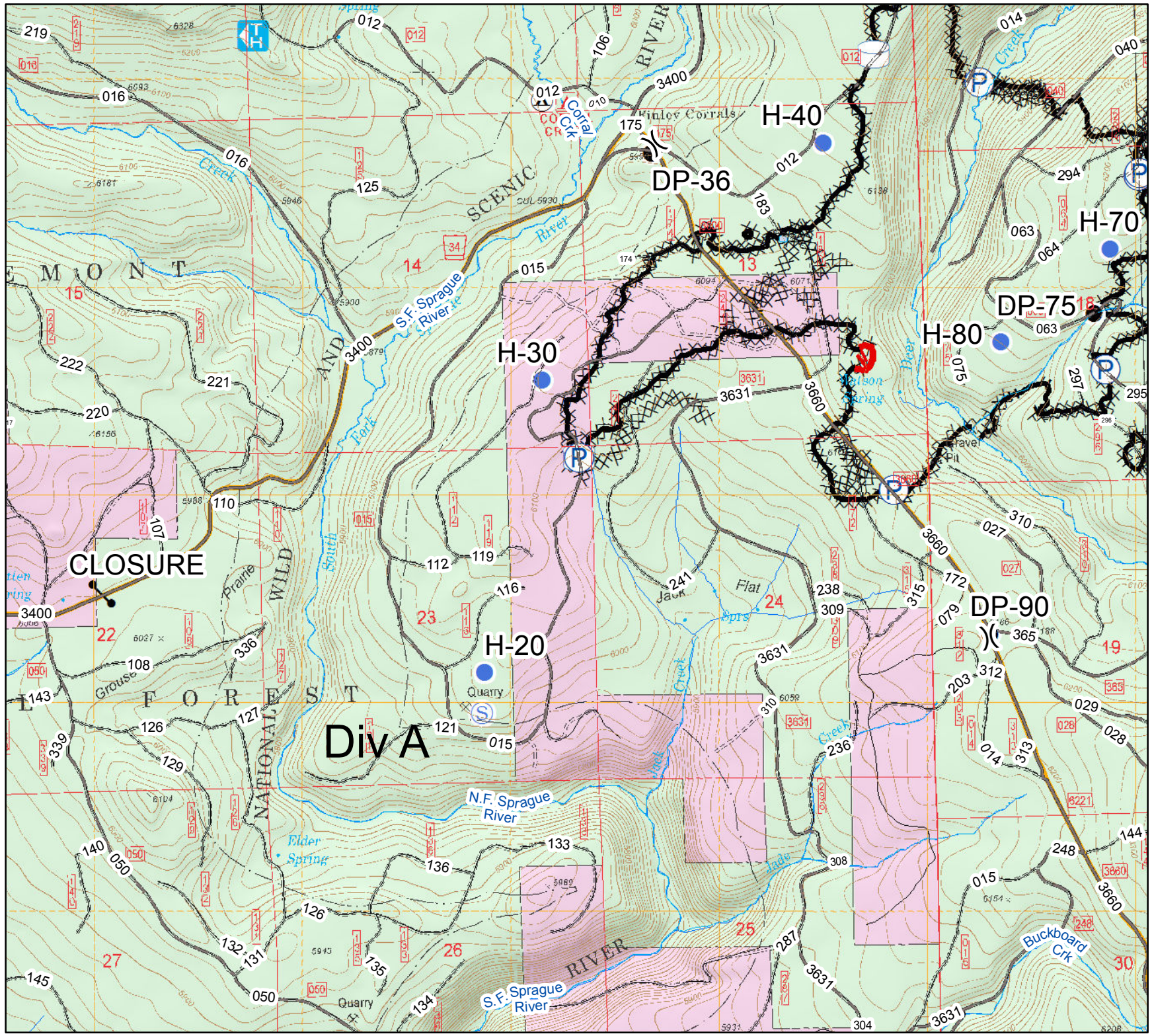
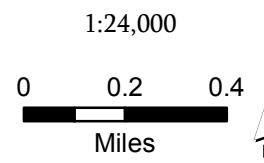


Jade Creek Fire  
OR-982S-000591  
IAP Map  
782 Acres  
September 6, 2017

Page 2 of 3



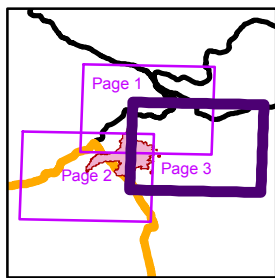
- (X) Division Break
- Drop Point
- Gate
- Helispot
- (P) Pump
- (S) Staging Area
- (Water Tank)
- Uncontrolled Fire Edge
- Completed Line
- XXXX Completed Dozer Line
- H - Completed Hand Line
- R - Road as Completed Line
- Ownership
  - Fremont NF
  - US Timber





Jade Creek Fire  
OR-982S-000591  
IAP Map  
782 Acres  
September 6, 2017

Page 3 of 3



(X) Division Break

● Drop Point

● Helispot

(P) Pump

Water Tank

Completed Line

Completed Dozer Line

H - Completed Hand Line

R - Road as Completed Line

Ownership

Fremont NF

Private

1:24,000

0 0.2 0.4 Miles

N

