



HORSE PRAIRIE
OR733S-11418
Sept 8, 2017
Transition
Approx 16,436 ac

TFR MAP

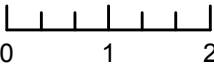
- Legend
- Helispot
 - Incident Command Post
 - Repeater
 - Safety Zone
 - Dip Site
 - BLM Ownership
 - Oregon Dept of Forestry (BOF)



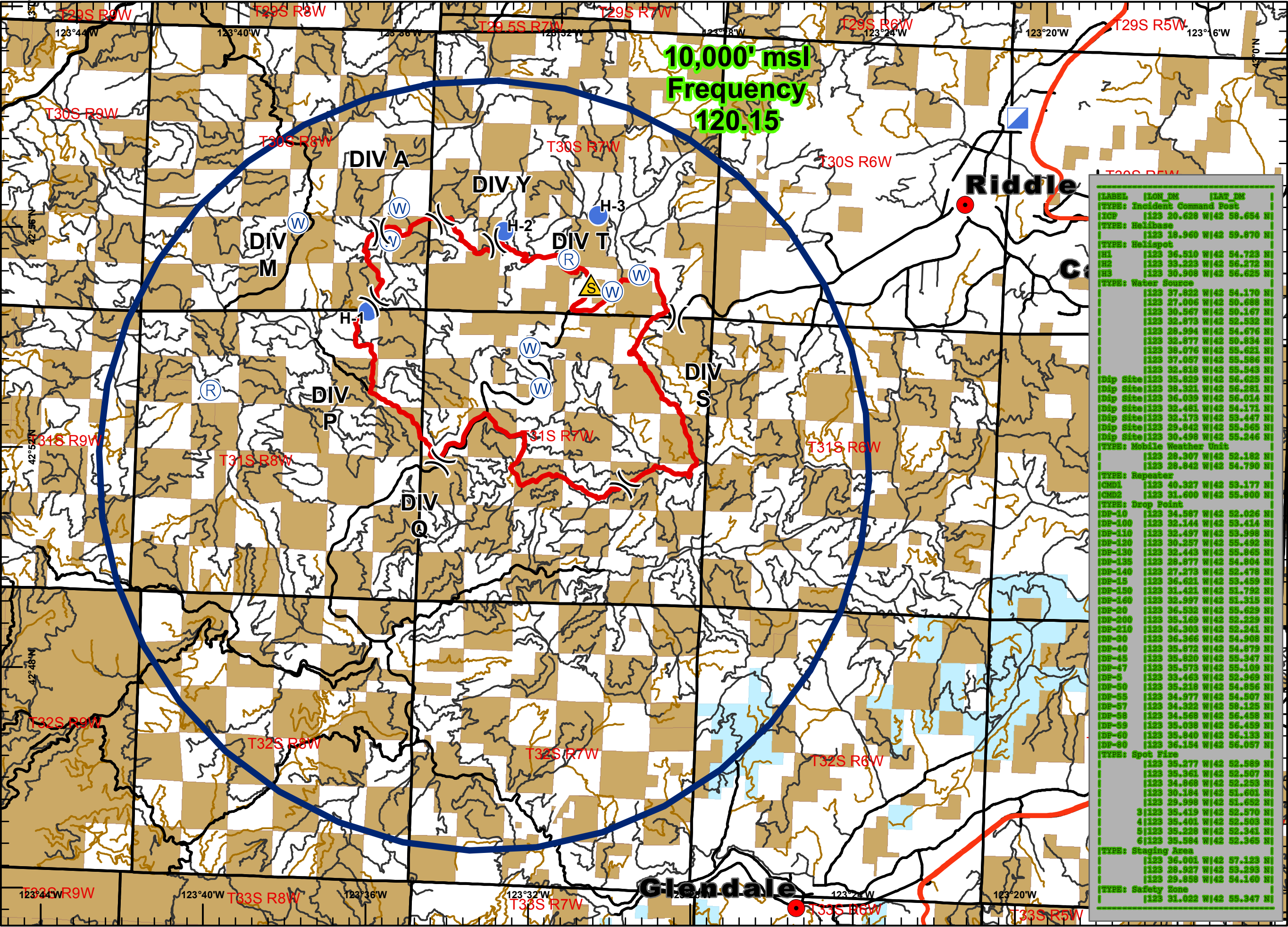
N



Miles



ODF GIS, Team 3
September 07, 2017
2226 Hours



[LABEL]	[LON_DM]	[LAT_DM]
[TYPE: Incident Command Post]		
[ICP]	[123 20.628 W]	[42 58.654 N]
[TYPE: Helibase]		
	[123 18.960 W]	[42 59.870 N]
[TYPE: Helispot]		
[H1]	[123 36.510 W]	[42 54.723 N]
[H2]	[123 33.223 W]	[42 56.272 N]
[H3]	[123 30.908 W]	[42 56.625 N]
[TYPE: Water Source]		
	[123 37.822 W]	[42 54.170 N]
	[123 27.006 W]	[42 50.688 N]
	[123 30.567 W]	[42 50.167 N]
	[123 32.873 W]	[42 52.532 N]
	[123 28.994 W]	[42 54.676 N]
	[123 32.877 W]	[42 50.834 N]
	[123 38.076 W]	[42 55.621 N]
	[123 37.057 W]	[42 55.596 N]
	[123 32.818 W]	[42 55.543 N]
[Dip Site]	[123 35.829 W]	[42 56.625 N]
[Dip Site]	[123 38.321 W]	[42 56.281 N]
[Dip Site]	[123 36.039 W]	[42 56.014 N]
[Dip Site]	[123 32.461 W]	[42 54.171 N]
[Dip Site]	[123 32.173 W]	[42 55.447 N]
[Dip Site]	[123 29.842 W]	[42 55.565 N]
[Dip Site]	[123 30.498 W]	[42 55.246 N]
[TYPE: Mobile Weather Unit]		
	[123 28.307 W]	[42 52.182 N]
	[123 28.842 W]	[42 54.790 N]
[TYPE: Repeater]		
[CMD1]	[123 40.327 W]	[42 55.177 N]
[CMD2]	[123 31.600 W]	[42 55.800 N]
[TYPE: Drop Point]		
[DP-10]	[123 34.587 W]	[42 52.026 N]
[DP-100]	[123 32.144 W]	[42 55.414 N]
[DP-110]	[123 32.497 W]	[42 55.998 N]
[DP-120]	[123 30.257 W]	[42 55.492 N]
[DP-130]	[123 32.443 W]	[42 55.865 N]
[DP-135]	[123 28.877 W]	[42 54.804 N]
[DP-140]	[123 27.273 W]	[42 52.478 N]
[DP-15]	[123 36.621 W]	[42 53.459 N]
[DP-150]	[123 31.421 W]	[42 51.792 N]
[DP-160]	[123 32.997 W]	[42 51.315 N]
[DP-20]	[123 36.532 W]	[42 55.629 N]
[DP-200]	[123 35.169 W]	[42 52.229 N]
[DP-210]	[123 36.303 W]	[42 52.241 N]
[DP-30]	[123 36.366 W]	[42 54.908 N]
[DP-40]	[123 35.872 W]	[42 54.879 N]
[DP-45]	[123 35.820 W]	[42 55.347 N]
[DP-47]	[123 35.573 W]	[42 55.109 N]
[DP-5]	[123 33.463 W]	[42 52.969 N]
[DP-50]	[123 35.218 W]	[42 54.856 N]
[DP-55]	[123 34.977 W]	[42 54.507 N]
[DP-57]	[123 34.322 W]	[42 58.125 N]
[DP-58]	[123 34.568 W]	[42 56.458 N]
[DP-59]	[123 35.038 W]	[42 56.459 N]
[DP-60]	[123 35.840 W]	[42 56.133 N]
[DP-80]	[123 36.154 W]	[42 56.057 N]
[TYPE: Spot Fire]		
	[123 35.277 W]	[42 52.589 N]
	[123 35.361 W]	[42 52.507 N]
	[123 34.868 W]	[42 52.253 N]
	[123 30.184 W]	[42 51.601 N]
	[123 29.998 W]	[42 51.652 N]
3	[123 35.419 W]	[42 52.570 N]
4	[123 35.401 W]	[42 52.503 N]
5	[123 35.228 W]	[42 52.341 N]
6	[123 35.584 W]	[42 52.365 N]
[TYPE: Staging Area]		
	[123 36.001 W]	[42 57.123 N]
	[123 28.927 W]	[42 59.293 N]
	[123 29.858 W]	[42 54.160 N]
[TYPE: Safety Zone]		
	[123 31.022 W]	[42 55.347 N]