



















Legend

- | | | | |
|------------------------------------------------------------------------------------|------------------------|-------------------------------------------------------------------------------------|---------------------|
|  | Fire Polygon |  | Drop Point |
|  | Completed Dozer Line |  | Mobile Weather Unit |
|  | Completed Line |  | Repeater |
|  | Hand Line |  | Safety Zone |
|  | Road as Completed Line |  | Spot Fire |
|  | Escape Route |  | Staging Area |
|  | Paved |  | Water Source |
|  | All weather |  | Structures |
|  | Dirt | | |
|  | Travel Route | | |

**HORSE PRAIRIE
OR733-114-18
TRANSITION
NAD 83**

Approx 16,436 ac
Situation Map

East

Page 2 of 2



ODF GIS, Team 3
Sep 07, 2017
2140 hrs



Miles

