





**HORSE PRAIRIE  
OR733S-11418  
Briefing Map  
September 4, 2017  
Night Shift  
Approx 13,008 acres**


**Legend**


 Uncontrolled Fire Edge


 Completed Dozer Line


 Hand Line


 Road as Completed Line


 Escape Route


 Contingency Line


 Travel Route


 Drop Point


 Helispot

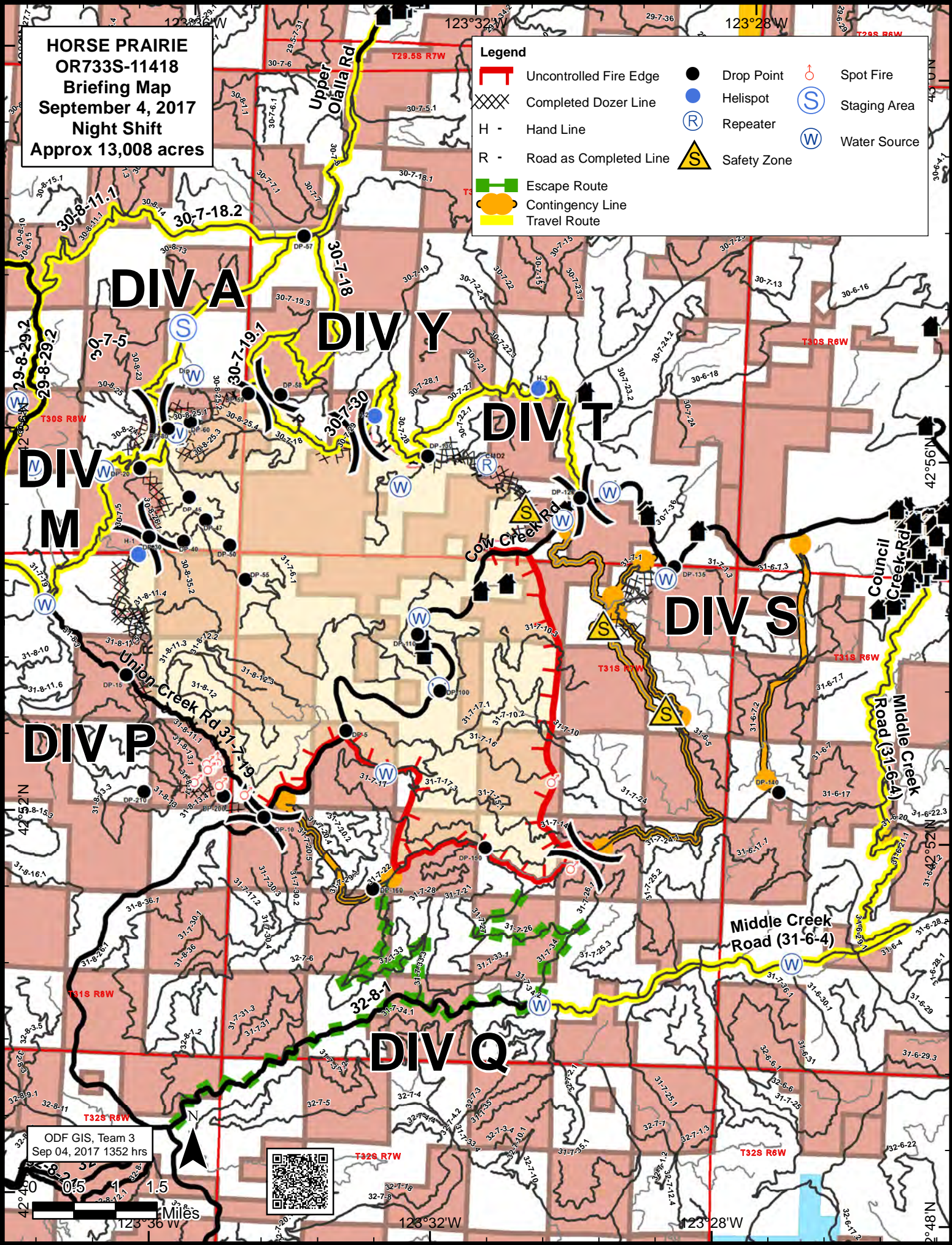
 Repeater

 Safety Zone

 Spot Fire

 Staging Area

 Water Source



ODF GIS, Team 3  
Sep 04, 2017 1352 hrs

0 0.5 1 1.5 Miles