













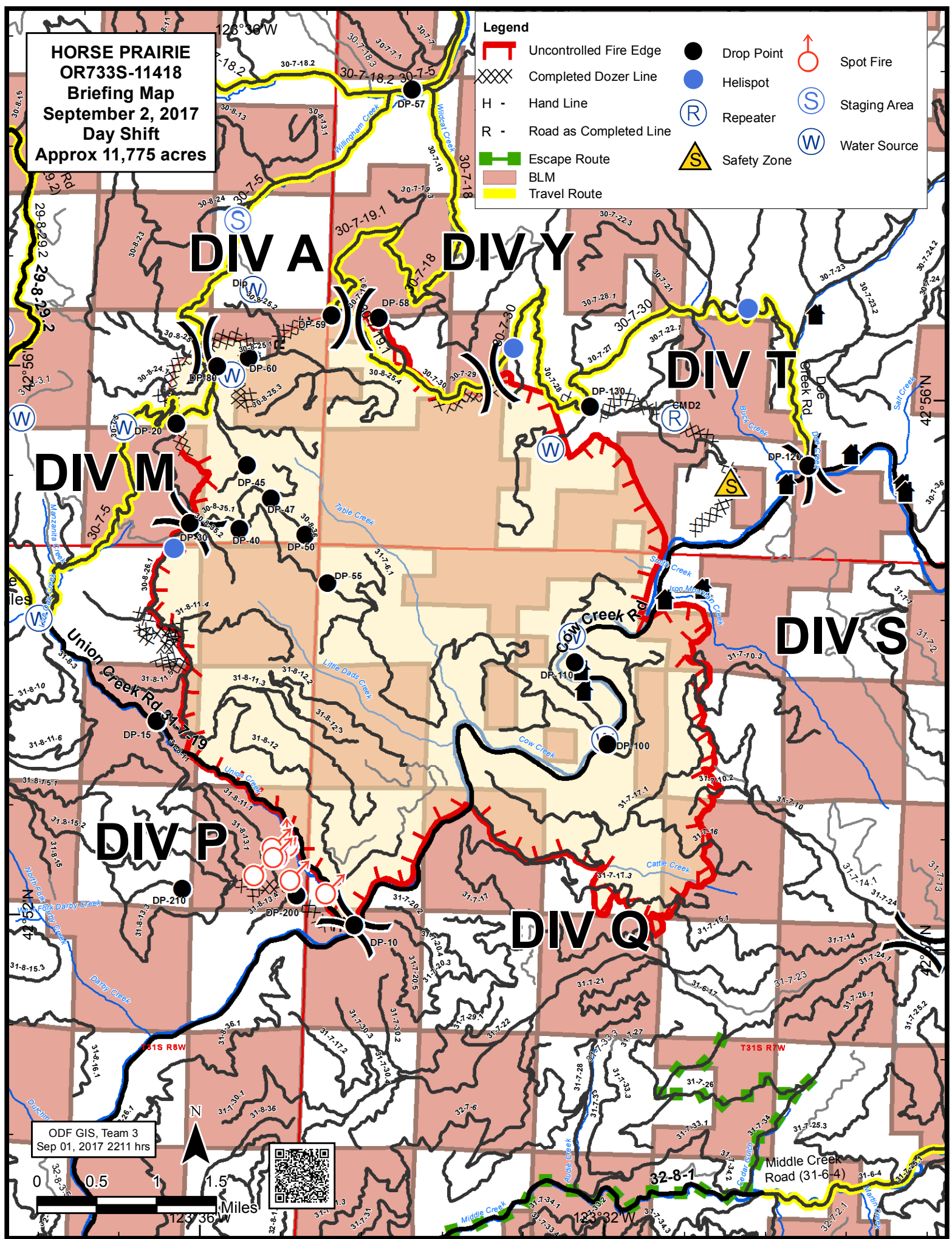


**HORSE PRAIRIE
OR733S-11418
Briefing Map
September 2, 2017
Day Shift
Approx 11,775 acres**


Legend
 Uncontrolled Fire Edge
 Completed Dozer Line
 H - Hand Line
 R - Road as Completed Line
 Escape Route
 BLM
 Travel Route


 Drop Point
 Helispot
 Repeater
 Safety Zone

 Spot Fire
 Staging Area
 Water Source



ODF GIS, Team 3
Sep 01, 2017 2211 hrs


N


0 0.5 1 1.5 Miles

